



THE CORPORATION OF THE TOWN OF OAKVILLE

BY-LAW NUMBER 2012-112

By-law Amendment 2012-112 to By-law 1984-1 (The Traffic By-law)

WHEREAS it is desirable to amend By-law 1984-001 by:

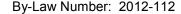
- Introducing a "No Parking at Anytime" restrictions on both sides of GABLE DRIVE from SHERIDAN GARDEN DRIVE to ITS WYNTEN WAY; and
- b) Introducing a "No Parking at Anytime" restrictions on both sides of GALLERY HILL DRIVE from GREENEAGLE DRIVE to FAIRWAY HILLS BOULEVARD and
- c) Introducing a "No Parking at Anytime" restrictions on both sides of GARDEN DRIVE from LANDFAIR CRESCENT to ITS EASTERLY LIMITS; and
- d) Introducing a "No Parking at Anytime" restrictions on both sides of GATESTONE AVENUE from PINEHURST DRIVE to ELMHURST AVENUE; and
- e) Introducing a "No Parking at Anytime" restrictions on both sides of GERMORDA DRIVE from SIXTH LINE to ITS NORTHERLY LIMITS; and
- f) Introducing a "No Parking at Anytime" restrictions on both sides of GIBSON DRIVE from WINTERBOURNE DRIVE to SHERWOOD HEIGHTS DRIVE; and
- g) Introducing a "No Parking at Anytime" restrictions on both sides of GLEN OAK DRIVE from PATRICIA DRIVE to ITS NORTHERLY LIMITS; and
- h) Introducing a "No Parking at Anytime" restrictions on both sides of HALF MOON LANE from LAMBETH ROAD to FALGARWOOD DRIVE; and



- Introducing a "No Parking at Anytime" restrictions on both sides of HANOVER STREET from TUDOR AVENUE to ITS NORTHERLY LIMITS; and
- j) Introducing a "No Parking at Anytime" restrictions on both sides of HARCROFT COURT from ITS WESTERLY LIMITS to LANCASTER DRIVE; and
- k) Introducing a "No Parking at Anytime" restrictions on both sides of HARDY CRESCENT from GIBSON DRIVE to GIBSON DRIVE; and
- I) Introducing a "No Parking at Anytime" restrictions on both sides of HARMSWORTH SQUARE over ITS ENTIRE LENGTH; and
- m) Introducing a "No Parking at Anytime" restrictions on both sides of HART CRESCENT from LAKEVIEW DRIVE to LAKEVIEW DRIVE; and
- n) Introducing a "No Parking at Anytime" restrictions on both sides of HASTINGS ROAD from GRAND BOULEVARD to GROSVENOR STREET; and
- o) Introducing a "No Parking at Anytime" restrictions on both sides of HAWTHORNE ROAD from INGLEWOOD DRIVE to FELAN AVENUE; and
- p) Introducing a "No Parking at Anytime" restrictions on both sides of HAYS BOULEVARD from OAK PARK BOULEVARD to TRAFALGAR ROAD; and
- q) Introducing a "No Parking at Anytime" restrictions on both sides of INGLEWOOD DRIVE from HAWTHORNE ROAD to HAWTHORNE ROAD; and
- r) Introducing a "No Parking at Anytime" restrictions on both sides of IVY COURT from ITS SOUTHERLY LIMITS to LINDEN LANE; and
- s) Introducing a "No Parking at Anytime" restrictions on both sides of JAMESWAY BOULEVARD from GROSVENOR STREET to ITS EASTERLY LIMITS; and



- t) Introducing a "No Parking at Anytime" restrictions on both sides of JASMINE CRESCENT from GOLDEN MEADOW TRAIL to LINCOLN GATE; and
- u) Introducing a "No Parking at Anytime" restrictions on both sides of JEANETTE DRIVE from SOUTHVIEW ROAD to GLEN OAK DRIVE; and
- v) Introducing a "No Parking at Anytime" restrictions on both sides of JEFF DRIVE from LANSDOWN DRIVE to LANSDOWN DRIVE; and
- w) Introducing a "No Parking at Anytime" restrictions on both sides of JEFFERSON CRESCENT from LANCASTER DRIVE to LANCASTER DRIVE; and
- x) Introducing a "No Parking at Anytime" restrictions on both sides of JUTLAND PLACE from LANCASTER DRIVE to ITS EASTERLY LIMITS; and
- y) Introducing a "No Parking at Anytime" restrictions on both sides of KATHLEEN CRESCENT from FOREST GLADE ROAD to GOLDEN MEADOW TRAIL; and
- z) Introducing a "No Parking at Anytime" restrictions on both sides of KELSEY COURT from MCCRANEY STREET EAST to MCCRANEY STREET EAST; and
- aa) Introducing a "No Parking at Anytime" restrictions on both sides of KENILWORTH CRESCENT from HARMSWORTH SQUARE to HARMSWORTH SQUARE; and
- bb) Introducing a "No Parking at Anytime" restrictions on both sides of KENT AVENUE from NORTH SERVICE ROAD to RIDGE DRIVE; and
- cc) Introducing a "No Parking at Anytime" restrictions on both sides of KIMBERLEY DRIVE from GROSVENOR STREET to GRAND BOULEVARD; and
- dd) Introducing a "No Parking at Anytime" restrictions on both sides of KING HENRY COURT from OLD COLONY ROAD to ITS NORHTERLY LIMITS; and





Introducing a "No Stopping at Anytime" restrictions on both sides of ee) GABLE DRIVE from SHERIDAN GARDEN DRIVE to ITS WYNTEN WAY; and ff) Introducing a "No Stopping at Anytime" restrictions on both sides of GALLERY HILL DRIVE from GREENEAGLE DRIVE to FAIRWAY HILLS BOULEVARD and Introducing a "No Stopping at Anytime" restrictions on both sides of gg) GARDEN DRIVE from LANDFAIR CRESCENT to ITS EASTERLY LIMITS; and hh) Introducing a "No Stopping at Anytime" restrictions on both sides of GATESTONE AVENUE from PINEHURST DRIVE to ELMHURST AVENUE; and ii) Introducing a "No Stopping at Anytime" restrictions on both sides of GERMORDA DRIVE from SIXTH LINE to ITS NORTHERLY LIMITS: and Introducing a "No Stopping at Anytime" restrictions on both sides of jj) GIBSON DRIVE from WINTERBOURNE DRIVE to SHERWOOD HEIGHTS DRIVE; and Introducing a "No Stopping at Anytime" restrictions on both sides of kk) GLEN OAK DRIVE from PATRICIA DRIVE to ITS NORTHERLY LIMITS; and Introducing a "No Stopping at Anytime" restrictions on both sides of II) HALF MOON LANE from LAMBETH ROAD to FALGARWOOD DRIVE; and mm) Introducing a "No Stopping at Anytime" restrictions on both sides of HANOVER STREET from TUDOR AVENUE to ITS NORTHERLY LIMITS; and Introducing a "No Stopping at Anytime" restrictions on both sides of nn) HARCROFT COURT from ITS WESTERLY LIMITS to LANCASTER DRIVE; and Introducing a "No Stopping at Anytime" restrictions on both sides of 00)

HARDY CRESCENT from GIBSON DRIVE to GIBSON DRIVE; and

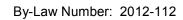




pp)

	HARMSWORTH SQUARE over ITS ENTIRE LENGTH; and
qq)	Introducing a "No Stopping at Anytime" restrictions on both sides of HART CRESCENT from LAKEVIEW DRIVE to LAKEVIEW DRIVE; and
rr)	Introducing a "No Stopping at Anytime" restrictions on both sides of HASTINGS ROAD from GRAND BOULEVARD to GROSVENOR STREET; and
ss)	Introducing a "No Stopping at Anytime" restrictions on both sides of HAWTHORNE ROAD from INGLEWOOD DRIVE to FELAN AVENUE; and
tt)	Introducing a "No Stopping at Anytime" restrictions on both sides of HAYS BOULEVARD from OAK PARK BOULEVARD to TRAFALGAR ROAD; and
uu)	Introducing a "No Stopping at Anytime" restrictions on both sides of INGLEWOOD DRIVE from HAWTHORNE ROAD to HAWTHORNE ROAD; and
vv)	Introducing a "No Stopping at Anytime" restrictions on both sides of IVY COURT from ITS SOUTHERLY LIMITS to LINDEN LANE; and
ww)	Introducing a "No Stopping at Anytime" restrictions on both sides of JAMESWAY BOULEVARD from GROSVENOR STREET to ITS EASTERLY LIMITS; and
xx)	Introducing a "No Stopping at Anytime" restrictions on both sides of JASMINE CRESCENT from GOLDEN MEADOW TRAIL to LINCOLN GATE; and
уу)	Introducing a "No Stopping at Anytime" restrictions on both sides of JEANETTE DRIVE from SOUTHVIEW ROAD to GLEN OAK DRIVE; and
zz)	Introducing a "No Stopping at Anytime" restrictions on both sides of JEFF DRIVE from LANSDOWN DRIVE to LANSDOWN DRIVE; and

Introducing a "No Stopping at Anytime" restrictions on both sides of





aaa)	Introducing a "No Stopping at Anytime" restrictions on both sides of JEFFERSON CRESCENT from LANCASTER DRIVE to LANCASTER DRIVE; and
bbb)	Introducing a "No Stopping at Anytime" restrictions on both sides of JUTLAND PLACE from LANCASTER DRIVE to ITS EASTERLY LIMITS; and
ccc)	Introducing a "No Stopping at Anytime" restrictions on both sides of KATHLEEN CRESCENT from FOREST GLADE ROAD to GOLDEN MEADOW TRAIL; and
ddd)	Introducing a "No Stopping at Anytime" restrictions on both sides of KELSEY COURT from MCCRANEY STREET EAST to MCCRANEY STREET EAST; and
eee)	Introducing a "No Stopping at Anytime" restrictions on both sides of KENILWORTH CRESCENT from HARMSWORTH SQUARE to HARMSWORTH SQUARE; and
fff)	Introducing a "No Stopping at Anytime" restrictions on both sides of KENT AVENUE from NORTH SERVICE ROAD to RIDGE DRIVE; and
ggg)	Introducing a "No Stopping at Anytime" restrictions on both sides of KIMBERLEY DRIVE from GROSVENOR STREET to GRAND BOULEVARD; and
hhh)	Introducing a "No Stopping at Anytime" restrictions on both sides of KING HENRY COURT from OLD COLONY ROAD to ITS NORHTERLY LIMITS; and
iii)	Introducing 2 hour parking limit; 8 am to 5 pm; Monday to Saturday; on the south side of WESTSIDE DRIVE from KERR STREET to KELAN AVENUE; and
jjj)	Introducing Through Highway Stop provisions on CHAMBERLAIN LANE from the NORTHERLY SIDE OF LINBROOK ROAD to the SOUTHERLY SIDE OF MELVIN AVENUE / CYNTHIA LANE.
kkk)	Introducing Through Highway Stop provisions on CHAMBERLAIN LANE from the NORTHERLY SIDO OF MELVIN AVENUE / CYNTHIA LANE to ITS NORTHERLY LIMITS.



COUNCIL ENACTS AS FOLLOWS:

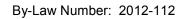
That By-law 1984-001 be amended by:

- a) Deleting page 48 and substituting page 48 as set out in Schedule "1" of this bylaw; and
- b) Deleting page 48A and substituting page 48A as set out in Schedule "1" of this bylaw; and
- c) Deleting page 51B and substituting page 51B as set out in Schedule "1" of this bylaw; and
- d) Deleting page 52 and substituting page 52 as set out in Schedule "1" of this bylaw; and
- e) Deleting page 54 and substituting page 54 as set out in Schedule "1" of this bylaw; and
- f) Deleting page 54A and substituting page 54A as set out in Schedule "1" of this bylaw; and
- g) Deleting page 54B and substituting page 54B as set out in Schedule "1" of this bylaw; and
- h) Deleting page 55 and substituting page 55 as set out in Schedule "1" of this bylaw; and
- i) Deleting page 55A and substituting page 55A as set out in Schedule "1" of this bylaw; and
- j) Deleting page 55B and substituting page 55B as set out in Schedule "1" of this bylaw; and
- k) Deleting page 129C and substituting page 129C as set out in Schedule "6" of this bylaw; and
- Deleting page 129D and substituting page 129D as set out in Schedule "6" of this bylaw; and
- m) Deleting page 131B and substituting page 131B as set out in Schedule "6" of this bylaw; and



- n) Deleting page 131C and substituting page 131C as set out in Schedule "6" of this bylaw; and
- o) Deleting page 132C and substituting page 132C as set out in Schedule "6" of this bylaw; and
- p) Deleting page 132D and substituting page 132D as set out in Schedule "6" of this bylaw; and
- q) Deleting page 132E and substituting page 132E as set out in Schedule "6" of this bylaw; and
- r) Deleting page 133 and substituting page 133 as set out in Schedule "6" of this bylaw; and
- s) Deleting page 133A and substituting page 133A as set out in Schedule "6" of this bylaw; and
- t) Deleting page 133B and substituting page 133B as set out in Schedule "6" of this bylaw; and
- u) Deleting page 110 A and substituting page 110A as set out in Schedule "3" of this bylaw; and
- v) Deleting page 186 and substituting page 186 as set out in Schedule "12" of this bylaw; and

PASSED this 17 th day of December, 2012	
MAYOR	CLERK





Column 1 Highway_	Column 2 <u>Location From</u>	Column 3 <u>Location To</u>	Column 4 Side(s)
Gable Drive	Sheridan Garden Drive	Wynten Way	Both
Gainsborough Drive	Falgarwood Drive	Grosvenor Street	Both
Gallery Hill Drive	Greeneagle Drive	Fairway Hills Blvd	Both
Galena Crescent	Glenora Drive	Glenora Drive	Both
Galloway Drive	Cashey Drive	Milna Drive	Both
Galt Avenue	Allan Street	Gloucester Avenue	Both
Gander Street	Golden Oak Drive	Granby Drive	Both
Garden Drive	Lakeshore Road W	Rebecca Street	Both
Garthdale Court	Landfair Crescent	Its Easterly Limits	Both
Gatestone Avenue	Pinehurst Drive	Elmhurst Avenue	Both

Amended by By-law: 1985-201; 1986-78; 1887-100; 1988-68; 1889-219; 1980-28; 1991-225; 1991-225; 1991-270; 1992-99; 1993-106; 1993-123; 1993-214; July 1985; April 1986; March 1987; Feb. 1989; Feb. 1990; Feb. 1991; Aug. 1991; Sept. 1991; May 1992, June 1993, Aug. 1993, Dec. 1993; 1994-115; 1994-201; 1995-136; 1995-231; 1996-28; 1997-106; 1999-164; 1999-162; 1909-261; 2000-180; 2000-042; 2012-112; Aug. 1995; Dec. 1995; Dec. 1995; April 1996; June 1997; July 1998; Aug. 1999; Dec. 1999; May 2000; Sept. 2000; May 2002; Dec. 2012;

Page No.: 48 Schedule "1"

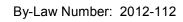




Column 1 Highway	Column 2 <u>Location From</u>	Column 3 Location To	Column 4 Side(s)
Gatwick Drive	Central Park Drive	Taunton Road	Both
Genesee Drive	Howell Road	Howell Road	Both
George Street	Front Street	Randall Street	Both
Georgian Drive	Central Park Drive	Taunton Road	Both
Germorda Drive	Sixth Line	Its Northerly Limits	Both
Gibson Drive	Winterbourne Drive	Sherwood Heights Drive	Both
Giles Gate	King's College Drive	Brays Lane (Southerly Intersection)	Both
Glen Oak Drive	Patricia Drive	Its Northerly Limits	Both

Amended by By-law: 1985-201; 1986-78; 1987-100; 1988-68; 1989-219; 1990-28; 1991-225; 1991-276; 1991-270; 1992-39; 1993-123; 1993-124; July 1985, April 1986; March 1987; Feb. 1988; May 1991; Feb. 1991; Aug. 1991; Aug. 1991; Nov. 1991; May 1992; June 1993; Aug. 1993; Dec. 1993; 1994-201; 1994-201; 1995-138; 1995-231; 1995-216; 1998-164; 1999-132; 1999-261; 2000-050; 2000-180; 2002-042; 2012-112; Aug. 1995; Dec. 1995; Dec. 1998; April 1996; June 1997; July 1998; Dec. 1998; May 2000; Sept 2000; May 2002; Dec. 2012;

Page No∴ 48A Schedule "1"



Page No.: 51B Schedule "1"

Amended by By-law; 1985-201; 1986-78; 1987-100; 1988-68; 1989-84; 1989-219; 1990-28; 1991-225; 1991-270; 1992-39; 1993-103; 1993-214; 1993-219; 1993-219; 1993-219; 1993-219; 1993-214; 1993-201; 1993-214; 19



SCHEDULE "1"
SECTION 5(3)
NO PARKING AT ANYTIME – SIGNS ON DISPLAY

oolumn 2 Column 3 Column 4 Cocation From Location To Side(s)	ambeth Road Falgarwood Drive Both	shistol Circle Dundas Street East Both	Over Its Entire Length	Gainsborough Drive Grand Boulevard Both	udor Avenue Its Northerly Limits Both	Its Southerly Limits Seneca Drive Both	ts Westerly Limits Lancaster Drive Both	Sibson Drive Gibson Drive Both	Kingsway Drive Its Easterly Limits Both	River Glen Boulevard Dundas Street West Both	Over Its Entire I anoth
Column 1 Column 2 Highway Location From	Half Moon Lane	Hampshire Gate Bristol Circle	Hampstead Road	Hampton Street Gainsborough Driv	Hanover Street Tudor Avenue	Harbourside Court	Harcroft Court Its Westerly Limits	Hardy Crescent Gibson Drive	Harewood Court Kingsway Drive	Harman Gate Roulev	Harmsworth Square





Column 1 <u>Highway</u>	Column 2 Location From	Column 3 <u>Location To</u>	Column 4 Side(s)
Hart Crescent	Lakeview Drive	Lakeview Drive	Both
Harvestmoon Lane	Adirondak Trail	Falkland Crescent	Both
Hastings Road	Grand Boulevard	Grosvenor Street	Both
Hatfield Drive	North Ridge Trail	Dundas Street East	Both
Havenbrook Road	Grand Ravine Drive	Fernlea Crescent	Both
Hawthorne Road	Inglewood Drive	Felan Avenue	Both
Hayhurst Crescent	Creek Path Avenue	Creek Path Avenue	Both
Hays Boulevard	Oak Park Boulevard	Trafalgar Road	Both
Hazel McCleary Drive	Bishopstoke Way	Winterbourne Drive	Both

Amended by By-law; 1985-201; 1986-78; 1987-100; 1988-68; 1989-84; 1989-219; 1990-28; 1991-225; 1991-225; 1991-270; 1992-39; 1993-105; 1993-123; 1993-124; July 1985, April 1986; March 1987; Feb. 1988; May 1991; Aug. 1991; Nov. 1991; May 1992; June 1993; Aug. 1993; Dec. 1993; 1994-115; 1994-201; 1996-136; 1996-231; 1996-231; 1998-164; 1999-162; 1999-261; 2000-050; 2000-180; 2002-042; 2012-112; Aug. 1995; Dec. 1995; Dec. 1998; April 1996; June 1997; July 1998; Aug. 1999; Dec. 1999; May 2000; Bept 2000; May 2002; Dec. 2012;

Page No.: 52 Schedule "1"





Column 1 Highway	Column 2 Location From	Column 3 <u>Location To</u>	Column 4 Side(s)
Industry Street	Chartwell Road	South Service Road East	Both
Ingledene Drive	Its Westerly Limits	Gainsborough Drive (Northerly Intersection)	Both
Inglehart Street	Spruce Street	Cornwall Road	Both
Ingleton Lane	Rochester Circle	Rochester Circle	Both
Inglewood Drive	Hawthorne Road	Hawthorne Road	Both
Innkeeper Court	Heritage Way	Its Westerly Limits	Both
Innville Crescent	Windgust Boulevard	Windgust Boulevard	Both

Amended by By-law: 1985-201; 1986-78; 1987-100; 1988-68; 1889-84; 1989-219; 1990-28; 1991-226; 1991-226; 1991-270; 1992-99; 1993-106; 1993-123; 1993-124; July 1985; April 1986; March 1987; Feb. 1988; May 1990; Feb. 1991; Aug. 1991; Aug. 1991; Nov. 1991; May 1992; June 1993; Aug. 1993; Dec. 1993; 1994-115; 1994-116; 1994-201; 1995-136; 1995-231; 1995-231; 1998-164; 1999-164; 1999-261; 2000-180; 2002-042; 2010-138; 2012-112; Aug. 1995; Dec. 1996; April 1996; June 1997; July 1998; Aug. 1999; Dec. 1999; May 2000; Sept 2000; May 2002; Aug. 2010; Dec. 2012;

Page No.: 54 Schedule "1"

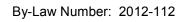




Column 4 Side(s)	Both	Both	Both	Both	Both
Column 3 <u>Location To</u>	Howell Road	Its North-Easterly Limits		Its Easterly Limits	Linden Lane
Column 2 Location From	River Glen Boulevard	North Service Road East	Over Its Entire Length	Trafalgar Road	Its Southerly Limits
Column 1 <u>Highway</u>	Inverhuron Trail	Invicta Drive	Ironwood Crescent	Iroquois Shore Road	lvy Court

Amended by By-law: 1985-201; 1986-78; 1987-100; 1988-66; 1989-84; 1989-219; 1990-28; 1991-225; 1991-225; 1991-270; 1992-99; 1995-105; 1993-123; 1993-214; July 1985; April 1986; March 1987; Feb. 1988; May 1991; Feb. 1991; Aug. 1991; Sept. 1991; Nov. 1991; May 1992; June 1993; Aug. 1993; Dec. 1993; 1993-115; 1994-201; 1994-201; 1995-136; 1995-231; 1995-231; 1995-166; 1999-166

Page No∴ 54A Schedule "1"





Column 4 Side(s)	Both	Both	Both	Both	Both	Both	Both	Both
۵I	venue	Limits	Φ	rive	Drive	Drive	te	levard
Column 3 Location To	Helmsley Avenue	Its Easterly Limits	Lincoln Gate	Glen Oak Drive	Lansdown Drive	Lancaster Drive	Jones Street	Kestell Boulevard
Column 2 <u>Location From</u>	Hemmford Drive	Grosvenor Street	Golden Meadow Trail	Southview Road	Lansdown Drive	Lancaster Drive	Jones Street	Kestell Boulevard
Column 1 Highway	Jaguar Lane	Jamesway Boulevard	Jasmine Crescent	Jeanette Drive	Jeff Drive	Jefferson Crescent	Jennings Crescent	Jezero Crescent

Amended by By-law: 1985-201; 1986-78; 1987-100; 1988-56; 1898-219; 1990-28; 1991-225; 1991-225; 1991-226; 1991-220; 1992-99; 1993-123; 1993-123; 1993-214; 1991-226; 1991-270; 1992-99; 1993-123; 1993-123; 1993-214; 1991-1995; 1991-1996; 1991-1

Page No.: 54B Schedule "1"

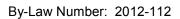




Column 1 Highway	Column 2 Location From	Column 3 <u>Location To</u>	Column 4 Side(s)
Jutland Place	Lancaster Drive	Its Easterly Limits	Both
John Street	Forsythe Street	Brock Street	Both
Jonathan Drive	Sheridan Garden Drive	Wynten Way	Both
Jones Street	Ontario Street	Rebecca Street	Both
Joshuas Creek Drive	Upper Middle Road East	Bayshire Drive	Both

Amended by By-law: 1985-201; 1986-78; 1987-100; 1988-65; 1989-84; 1989-219; 1990-28; 1991-225; 1991-225; 1991-225; 1991-226; 1991-200; 1992-99; 1993-103; 1993-213; 1993-214; July 1985, April 1986; May 1989; May 1989; Sept. 1989; Feb. 1990; Feb. 1991; Aug. 1991; Sept. 1991; May 1992; June 1993; Aug. 1993; Dec. 1993; 1993-214; 1993-193; 1993-231; 1995-261; 1993-105; 1993-261; 1993-261; 1993-261; 1993-273; 1993-281; 1993-281; 1993-281; 1993-281; 1993-281; 1993-281; 1993-281; 1993-281; 1993-281; 1993-242; Aug. 1995; Dec. 1995; April 1995; June 1997; July 1998; Aug. 1999; May 2000; Sept. 2000; May 2002;

Page No.: 55 Schedule "1"





Column 1 Highway	Column 2 Location From	Column 3 <u>Location To</u>	Column 4 Side(s)
Kathleen Crescent	Forest Glade Road	Golden Meadow Trail	Both
Kelsey Court	McCraney Street W	McCraney Street W	Both
Kenilworth Crescent	Harmsworth Square	Harmsworth Square	Both
Kensington Park Road	Holton Heights Drive	Grand Boulevard	Both
Kent Avenue	North Service Road	Ridge Drive	Both
Kerr Street	Lake Ontario	Country Squire Lane	Both
Kerr Street	Q.E.W./Kerr Street/WB Off Ramp	Q.E.W.	Both
Kestell Boulevard	Eighth Line	Its North-Easterly Limits	Both
Khalsa Gate	Its Southerly Limits	Pine Glen Road	Both
Khalsa Gate (east -west segment)	Bronte Road	Khalsa Gate	Both
Kimberley Drive	Grosvenor Street	Grand Boulevard	Both
King Street	Its Westerly Limits	Allan Street	Both

Amended by By-law; 1985-201; 1986-78; 1987-100; 1988-68; 1989-219; 1990-28; 1991-425; 1991-225; 1991-225; 1991-220; 1992-99; 1993-103; 1993-214; 1993-214; 1993-301; 1

Page No.: 55A Schedule "1"

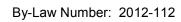




Column 4 Side(s)	Both (Saturday :- 4:00 p.m. to 7:00 p.m. Excepted)	Both (Sunday :- 7:00 a.m. to 2:00 p.m. Excepted)	Both	Both	Both	Both	Both	Both	Both	Both	Both	Both	Both
Column 3 <u>Location To</u>	Allan Street	Allan Street	Its Northerly Limits	Heritage Way	Its Northerly Limits	Its Southerly Limits	Bloomfield Drive	Oakhaven Drive	Postmaster Drive	Winston Churchill Boulevard	Valleyridge Drive		
Column 2 <u>Location From</u>	Its Westerly Limits	Its Westerly Limits	Old Colony Road	Third Line	Westoak Trails Boulevard	Creek Path Avenue	Summer Heights Drive	Westoak Trails Boulevard	Third Line	Ford Drive	Scotscraig Crescent	Over Its Entire Length	Over Its Entire Length
Column 1 <u>Highway</u>	King Street	King Street	King Henry Court	King's College Drive	Kingfisher Court	Kinglet Court	Kingsgrove Place	Kingsmill Crescent	Kingsridge Drive	Kingsway Drive	Kirkhill Place	Kittridge Road	Kwinter Road

Amended by By-law: 1985-201; 1986-78; 1987-100; 1988-68; 1999-84; 1989-219; 1990-28; 1991-225; 1991-225; 1991-226; 1991-226; 1991-200; 1992-99; 1993-103; 1993-123; 1993-214; 1993-199; 1993-100; 1993-199; 19

Page No.: 55B Schedule "1"





SCHEDULE "3"

SECTION 5(4) (b) - (Continued)

ARKING FOR RESTRICTED TIMES - SIGNS ON DISPLAY

Column 6 Period of Time	No Parking at Anytime during this period	No Parking at Anytime during this period	No Parking at Anytime during this period	No Parking at Anytime during this period	2 Hours	No Parking at Anytime during this period	No Parking at Anytime during this period	No Parking at Anytime during this period	2 Hours	Schedule "3" - 110A -
<u>Column 5</u> <u>Time(s) or Day(s)</u>	Monday to Friday 8:00 a.m. to 5:00 p.m.	Monday to Friday 8:00 a.m. to 5:00 p.m.	Monday to Friday 8:00 a.m. to 5:00 p.m.	Monday to Friday 7:00 a.m. to 9:00 a.m. 5:00 p.m. to 7:00 p.m.	Monday to Saturday 8:00 a.m. to 5:00 p.m.	Monday to Friday 8:00 a.m. to 5:00 p.m.	Monday to Friday 8:00 a.m. to 9:30 a.m. 3:00 p.m. to 4:00 p.m. September 1** to June 30**	Monday to Friday 8:00 a.m. to 5:00 p.m.	Monday to Saturday 8:00 a.m. to 5:00 p.m.	
<u>Side(s)</u>	£	4	4:	th.	South	£	th.	£	£	2004-159; 2012-112; Dec. 2004; Dec. 2012;
Sign	Both	Both	Both	Both	Sol	Both	Both	Both	Both	1998-264; 1999-132; Dec 1998; Aug 1999;
Column 3 Location To	Its Westerly Limits	Constance Drive	Willowbrook Drive	Westerly Limits	Felan Avenue	Boulevard Fourth Line	Its Southerly Limits	Trafalgar Road	Allan Street	1998-164; July 1998;
		Ŝ	M	ad West Its	Fel	Bou	Its	T	All	1992-99; May 1992;
Column 2 Location From	Wedgewood Drive	Trelawn Avenue	Rebecca Street	Jpper Middle Roa	Kerr Street	Westoak Trails	Heritage Way	Trafalgar Road	Water Street	19; 1991-270; 1989; Nov. 1991;
Column 1 Highway	Weaver Avenue	Wedgewood Drive	Wendy Lane	Westoak Trails Boulevard Upper Middle Road West Its Westerly Limits	Westside Drive	Westview Terrace	White Lane	White Oaks Boulevard	William Street	Amended by By-law: 1989-219; Sept. 1989;





Column 4 Side(s)	Both	Both	Both	Both	Both	Both	Both	Both	Both	Both
Column 3 <u>Location To</u>	Wynten Way	Grosvenor Street	Glenora Drive	Fairway Hill Blvd	Milna Drive	Gloucester Avenue	Granby Drive	Rebecca Street	Its Easterly Limits	Elmhurst Avenue
Column 2 <u>Location From</u>	Sheridan Garden Drive	Falgarwood Drive	Glenora Drive	Greeneagle Drive	Cashey Drive	Allan Street	Golden Oak Drive	Lakeshore Road W	Landfair Crescent	Pinehurst Drive
Column 1 <u>Highway</u>	Gable Drive	Gainsborough Drive	Galena Crescent	Gallery Hill Drive	Galloway Drive	Galt Avenue	Gander Street	Garden Drive	Garthdale Court	Gatestone Avenue

Amended by By-law: 1985-201; 1986-78; 1987-100; 1988-56; 1989-84; 1989-219; 1990-201; 1990-224; 1991-45; 1991-225; 1991-226; 1991-270; 1992-99; 1992-184; July 1985; April 1986; March 1987; Feb. 1988; May 1989; Sept. 1989; Feb. 1990; Sept. 1990; Feb. 1991; Aug. 1991; Aug. 1991; Nov. 1991; May 1992; May 1992; Aug. 1992;

Page No.: 129C Schedule "6"

1993 -106 ; 1993-116 ; 1993-121 ; 1994-214 ; 1994-101 ; 1994-201 ; 1995-201 ; 1995-531 ; 1995-68 ; 1997-106 ; 1998-132 ; 1999-132 ; 1999-361 ; 2000-050; 2000-180 ; 2

2012-112; Dec. 2012;





Column 4 Side(s)	Both	Both	Both	Both	Both	Both	Both	Both
Column 3 <u>Location To</u>	Taunton Road	Howell Road	Randall Street	Taunton Road	Its Northerly Limits	Sherwood Heights Drive	Brays Lane (Southerly Intersection)	Its Northerly Limits
Column 2 <u>Location From</u>	Central Park Drive	Howell Road	Front Street	Central Park Drive	Sixth Line	Winterbourne Drive	King's College Drive	Patricia Drive
Column 1 Highway	Gatwick Drive	Genesee Drive	George Street	Georgian Drive	Germorda Drive	Gibson Drive	Giles Gate	Glen Oak Drive

Amended by By-law: 1985-201; 1986-78; 1987-100; 1988-56; 1989-244; 1989-219; 1990-28; 1990-201; 1990-224; 1991-425; 1991-225; 1991-270; 1992-99; 1992-194; 1992-194; 1992; April 1986; March 1987; Feb. 1988; May 1989; Sept. 1990; Sept.

Page No.: 129D Schedule "6"

1993 - 106 ; 1993-116 ; 1993-121 ; 1994-214 ; 1994-101 ; 1994-201 ; 1995-136 ; 1995-88 ; 1997-106 ; 1998-164; 1999-132 ; 1999-261 ; 2000-160; 2000-180; 2000-66 ; 2002-042 ; June 1993 ; July 1993 ; Aug. 1993 ; Dec. 1993 ; Aug. 1994 ; Aug. 1995 ; Aug. 1999 ; A

2012-112; Dec. 2012;



Page No.: 131B Schedule "6"



SCHEDULE "6" SECTION 5(9)(v) NO STOPPING AT ANYTIME – SIGNS ON DISPLAY

Hampostead Road Over Its Entire Length Grand Boulevard Both Hampon Street Tudor Avenue Its Northerty Limits Both Harbourside Court Its Southerty Limits Seneca Drive Both Hard Crescent Its Westerly Limits Lancaster Drive Both Hard Crescent Gibson Drive Gibson Drive Both Harman Gate Kingsway Drive Its Easterly Limits Both Harman Gate River Glen Boulevard Dundas Street West Both Harmsworth Square River Glen Boulevard Dundas Street West Both Amended by By-law, 1985-201, 1986-78; 1987-100; 1988-56; 1989-214; 1989-125; 1991-225; 1991-225; 1991-225; 1991-225; 1991-225; 1991-225; 1991-225; 1991-220; 1992-81; 1992-184; 1993-144; 1995-81 Both Amended by By-law, 1985-201, 1986-78; 1987-100; 1988-56; 1989-214; 1994-185; 1982-214; 1994-18; 1992-214; 1994-185; 1992-214; 1994-185; 1992-214; 1994-185; 1992-214; 1994-185; 1992-214; 1994-185; 1992-214; 1994-185; 1992-214; 1994-190-215; 1992-214; 1994-190-215; 1992-214; 1994-190-215; 1992-214; 1993-184; 1993-	Column 1 Highway Haif Moon Lane Hampshire Gate	Column 2 Location From Lambeth Road Bristol Circle	Column 3 Location To Falgarwood Drive Dundas Street East	Column 4 Side(s) Both
ā ×	ostead Road	Over Its Entire Length		Both
ē <u> </u>	pton Street	Gainsborough Drive	Grand Boulevard	Both
5 ×	over Street	Tudor Avenue	Its Northerly Limits	Both
Jare Jaw: 1	ourside Court	Its Southerly Limits	Seneca Drive	Both
uarelaw: 1	rroft Court	Its Westerly Limits	Lancaster Drive	Both
wood Court Kingsway Drive Its Easterly Limits Both nan Gate River Glen Boulevard Dundas Street West Both nsworth Square Over Its Entire Length Lakeview Drive Both Crescent Lakeview Drive Lakeview Drive Both Crescent Lakeview Brive Lakeview Drive Both Grescent Lakeview Brive Lakeview Drive Both 1993-148 (1985-78) (1985-78) (1986-58) (1989-21) (1990-201 (1990-224) (1991-225) (1991-225) (1991-225) (1991-226) (1991-201 (1	ly Crescent	Gibson Drive	Gibson Drive	Both
nan Gate River Glen Boulevard Over Its Entire Length Crescent Lakeview Drive Lakeview Dri	ewood Court	Kingsway Drive	Its Easterly Limits	Both
Over Its Entire Length Lakeview Drive Lakeview Lakeview Lakeview Drive Lakeview	nan Gate	River Glen Boulevard	Dundas Street West	Both
Crescent Lakeview Drive Both By-law: 1985-201; 1986-201; 1990-201; 1990-201; 1990-201; 1991-45; 1991-425; 1991-226; 1991-270; 1992-39; 1992-194; 1992-104; 1	nsworth Square	Over Its Entire Length		
inded by By-law; 1985-201; 1986-78; 1987-100; 1988-86; 1988-24; 1980-201; 1990-224; 1991-255; 1991-225; 1991-225; 1991-225; 1991-255; 19	Crescent	Lakeview Drive	Lakeview Drive	Both
1993-116; 1993-123; 1993-115; 1994-115; 1994-201; 1995-231; 1995-231; 1995-231; 1995-361; 1995-164; 1999-162; 1999-361; 2000-050; 2000-160; 2000-160; 2010-112; 1993; Aug 1993; Dec 1994; Aug 1995; Dec 1995; April 1996; June 1997; Aug 1993; Aug 1993; Dec 1999; May 2000; Sept 2000; May 2000; Dec 2012;	nded by By-law: 1985-201; 1986-78; 1987-100 July 1985; April 1986; March 191) ; 1988-56 ; 1989-84 ; 1989-219 ; 1990-28 ; 1990-201 ; 1 37; Feb. 1988; May 1989; Sept. 1989; Feb. 1990; Sept.1990 ;	1990-224 ; 1991-45 ; 1991-225 ; 1991-226 ; 1991-270 ; 199 Oct.1990 ; Feb. 1991; Aug. 1991; Sept.1991; Nov. 1991; May	2-99; 1992-184; 1993-106; 1992; June 1993;
	1993-116; 1993-123; 1993-2 July 1993; Aug.1993; Dec.190	14 ;1994-115;1994-201;1995-136;1995-231;1996-58;3 33;Aug.1994;Nov.1994;Aug.1995;Dec.1995;April1996;	1997-106 ; 1998-164; 1999-132 ; 1999-261 ; 2000-050; 20 June 1997; July 1998; Aug. 1999; Dec. 1999; May 2000; Sep	20-180; 2002-042; 2012-112; 2000; May 2002; Dec. 2012;



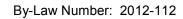


Side(s)	Both	Both	st Both	Both	Both	Je Both	Both	le Both
Column 3 <u>Location To</u>	Falkland Crescent	Grosvenor Street	Dundas Street East	Fernlea Crescent	Felan Avenue	Creek Path Avenue	Trafalgar Road	Winterbourne Drive
Column 2 Location From	Adirondak Trail	Grand Boulevard	North Ridge Trail	Grand Ravine Drive	Inglewood Drive	Creek Path Avenue	Oak Park Boulevard	Bishopstoke Way
Column 1 Highway	Harvestmoon Lane	Hastings Road	Hatfield Drive	Havenbrook Road	Hawthorne Road	Hayhurst Crescent	Hays Boulevard	Hazel McCleary Drive

Page No.: 131C Schedule "6" Amended by By-law: 1986-201; 1986-78; 1987-100; 1988-86; 1889-84; 1988-219; 1990-28; 1990-224; 1991-426; 1991-426; 1991-226; 1991-270; 1992-184; 1993-184; 1

1993-116; 1993-123; 1993-214; 1994-115; 1994-201; 1995-136; 1995-281; 1995-86; 1997-106; 1998-164; 1999-132; 1999-281; 2000-160; 2000-16

Page 23





Page No.: 132C Schedule "6" Amended by By-law: 1985-201: 1986-78: 1987-100: 1988-86: 1889-84: 1988-219: 1990-28: 1990-28: 1991-426: 1991-426: 1991-226: 1991-276: 1991-270: 1992-84: 1993-164: 1993-166: July 1985; Amil 1986; March 1987; Feb. 1988; May 1982; Sept. 1989; Sept. 1990; Sept. 1990; Feb. 1991; Aug. 1991; May 1992; Aug. 1992; June 1993; 1993-116; 1993-123; 1993-214; 1994-101; 1994-201; 1995-136; 1995-231; 1996-58; 1997-106; 1998-164; 1999-122; 1999-261; 2000-160; 2002-042; 2010-138; July 1993; Dec. 1993; Dec. 1994; Nov.1594; Aug. 1995; Dec. 1995; April 1995; July 1998; Aug. 1999; Dec. 1999; May 2000; Sept. 2000; May 2000; Aug. 2000; Aug. 1995; Dec. 1999; May 2000; Aug. 2000; Aug. 2010; May 2000; May 2000; Aug. 2010; May 2 Column 4 Side(s) Both Both Both Both Gainsborough Drive (Northerly Intersection) SCHEDULE "6"
SECTION S(9)(v)
NO STOPPING AT ANYTIME – SIGNS ON DISPLAY South Service Road East Windgust Boulevard Its Westerly Limits Hawthorne Road Rochester Circle Cornwall Road Column 3 Location To Windgust Boulevard Its Westerly Limits Hawthorne Road Rochester Circle Column 2 Location From Chartwell Road Spruce Street Heritage Way 2012-112; Dec. 2012; 2010-138; Aug. 2010; Innville Crescent Inglewood Drive Innkeeper Court Ingledene Drive Industry Street Inglehart Street Ingleton Lane

Column 1 Highway





Column 1 <u>Highway</u>	Column 2 <u>Location From</u>	Column 3 <u>Location To</u>	Column 4 Side(s)
Inverhuron Trail	River Glen Boulevard	Howell Road	Both
Invicta Drive	North Service Road East	Its North-Easterly Limits	Both
Ironwood Crescent	Over Its Entire Length		Both
Iroquois Shore Road	Trafalgar Road	Its Easterly Limits	Both
lvy Court	Its Southerly Limits	Linden Lane	Both

Page No.: 132D Schedule "6" Amended by By-law: 1985-201; 1986-78; 1987-100; 1988-56; 1889-84; 1989-219; 1990-28; 1990-224; 1991-426; 1991-426; 1991-226; 1991-270; 1992-99; 1992-184; 1993-194; 1993-194; 1993-194; 1993-184; 1993-194; 19

1993-116; 1993-123; 1993-214; 1994-105; 1995-1201; 1995-136; 1995-231; 1995-68; 1997-106; 1998-164; 1998-125; 1999-261; 2000-160; 2000-1





Column 1 Highway	Column 2 <u>Location From</u>	Column 3 Location To	Column 4 Side(s)
Jaguar Lane	Hemmford Drive	Helmsley Avenue	Both
Jamesway Boulevard	Grosvenor Street	Its Easterly Limits	Both
Jasmine Crescent	Golden Meadow Trail	Lincoln Gate	Both
Jeanette Drive	Southview Road	Glen Oak Drive	Both
Jeff Drive	Lansdown Drive	Lansdown Drive	Both
Jefferson Crescent	Lancaster Drive	Lancaster Drive	Both
Jennings Crescent	Jones Street	Jones Street	Both
Jezero Crescent	Kestell Boulevard	Kestell Boulevard	Both

Amended by By-law: 1985-201 ; 1987-100 ; 1988-66 ; 1989-84 ; 1989-219 ; 1990-28 ; 1990-224 ; 1991-426 ; 1991-426 ; 1991-2

Page No.: 132E Schedule "6"

1993-116 ; 1993-123 ; 1993-214 ; 1994-101 ; 1994-201 ; 1995-136 ; 1995-281 ; 1995-166 ; 1998-164 ; 1998-132 ; 1999-121 ; 2000-160; 2000-160; 2000-160 ; 2000-160 ; 2000-160 ; 2000-160 ; 2000-160 ; 2000-160 ; 2000-160 ; 2000 ; 2

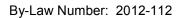




Column 1 Highway	Column 2 <u>Location From</u>	Column 3 <u>Location To</u>	Column 4 Side(s)
John Street	Forsythe Street	Brock Street	Both
Jonathan Drive	Sheridan Garden Drive	Wynten Way	Both
Jones Street	Ontario Street	Rebecca Street	Both
Joshuas Creek Drive	Upper Middle Road East	Bayshire Drive	Both
Jutland Place	Lancaster Drive	Lancaster Drive	Both
Kathleen Crescent	Forest Glade Road	Golden Meadow Trail	Both
Kelsey Court	McCraney Street E	McCraney Street E	Both
Kenilworth Crescent	Harmsworth Square	Harmsworth Square	Both

Amended by By-law: 1985-201; 1986-78; 1987-100; 1988-86; 1989-84; 1989-219; 1990-28; 1990-224; 1991-426; 1991-426; 1991-226; 1991-270; 1992-89; 1992-184; 1983-106; 1997-84; 1 1993-116 ; 1993-123 ; 1993-214 ; 1994-101 ; 1994-201 ; 1995-136 ; 1995-231 ; 1995-68 ; 1997-106 ; 1998-164; 1998-123 ; 1999-125 ; 2000-180; 2000-180; 2002-042 ; 2012-112; 2017-

Page No.: 133 Schedule "6"





<u>Location To</u>	Grand Boulevard Both	Ridge Drive Both	Country Squire Lane Both	Q.E.W. Both	Its North-Easterly Limits Both	Pine Glen Road Both	Khalsa Gate Both	Grand Boulevard Both	Allan Street Both	Allan Street Both (Saturday :- 4:00 p.m. to 7:00 p.m. Excepted)
Column 2 Location From	Holton Heights Drive	North Service Road	Lake Ontario	Q.E.W./Kerr Street/WB Off Ramp	Eighth Line	Its Southerly Limits	Bronte Road	Grosvenor Street	Its Westerly Limits	Its Westerly Limits
Highway	Kensington Park Road	Kent Avenue	Kerr Street	Kerr Street	Kestell Boulevard	Khaisa Gate	Khalsa Gate (east-west segment)	Kimberley Drive	King Street	King Street

Amended by By-law: 1986-201; 1986-78; 1987-100; 1988-56; 1989-219; 1990-20; 1990-201; 1990-224; 1991-225; 1991-225; 1991-226; 1991-226; 1991-226; 1991-20; 1992-39; 1992-39; 1993-106; July 1985; Aug. 1993; Aug. 1993; Aug. 1993; Aug. 1993; Aug. 1993; Aug. 1993-115; 1994-105; 1995-136; 1995-136; 1995-136; 1995-136; 1995-136; 1995-146; 1995-166; 1998-164; 1999-162; 1999-162; 2000-465; 2000-462; 2000-402; 2009-006; Aug. 1993; Aug. 1993; Aug. 1994; Aug. 1995; Dec. 1995; Aug. 1999; Aug. 1999; Dec. 1999; May 2000; Sept. 2000; May 2002; March 2009; July 2009;

Page No.: 133A Schedule "6"



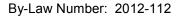


 Column 1 <u>Highway</u>	Column 2 <u>Location From</u>	Column 3 <u>Location To</u>	Column 4 Side(s)
King Street	Its Westerly Limits	Allan Street	Both (Sunday: - 7:00 a.m. to 2:00 p.m. Excepted)
King Henry Court	Old Colony Road	Its Northerly Limits	Both
King's College Drive	Third Line	Heritage Way	Both
Kingfisher Court	Westoak Trails Boulevard	Its Northerly Limits	Both
Kinglet Court	Creek Path Avenue	Its Southerly Limits	Both
Kingsgrove Place	Summer Heights Drive	Bloomfield Drive	Both
Kingsmill Crescent	Westoak Trails Boulevard	Oakhaven Drive	Both
Kingsridge Drive	Third Line	Postmaster Drive	Both
Kingsway Drive	Ford Drive	Winston Churchill Boulevard	Both
Kirkhill Place	Scotscraig Crescent	Valleyridge Drive	Both

1983 -106 ; 1993-116 ; 1993-123 ; 1993-214 ; 1994-101 ; 1995-136 ; 1995-231 ; 1996-58 ; 1997-106 ; 1998-164 ; 1999-132 ; 1999-132 ; 1900-180 ; 2000-180 ; 2000-179 ; 2000-180 ;

Amended by By-law; 1985-201; 1986-78; 1987-100; 1988-56; 1889-84; 1889-219; 1990-201; 1990-224; 1991-225;

Page No.: 133B Schedule "6"





SCHEDULE "12"
NON-CONNECTING LINK (Cont'd)
SECTION 7(1)
THROUGH HIGHWAYS - STOP

Page No.: 186

Northerly Side of Lakeshore Road East Easterly Side of Cavendish Road Caulder Drive

Southerly Side of Constance Drive Easterly Side of Cairncroft Road

Easterly Side of Chartwell Road Westerly Side of Bishops Gate

Cedar Grove Boulevard

Cedarglen Court

Cedarbrae Drive

Cedarberry Court

Central Park Drive

Chalmers Street Chalmers Street

Chalfield Drive

Northerly Side of Glenashton Drive Westerly side of Prince John Circle

Westerly Side of Oak Park Boulevard

Northerly side of Kingsway Drive

Westerly Side of Dalewood Drive

Its Easterly Limits

Its Westerly Limits

Its Easterly limits

Northerly side of Riverview Street (northerly intersection)

Northerly side of Lakeshore Road West

Northerly side of Melvin Avenue/Cynthia Lane Southerly Side of Lakeshore Road East Northerly side of Linbrook Road

Southerly side of Melvin Avenue/Cynthia Lane

Its Northerly Limits Its Westerly Limits Its Westerly Limits

(northerly intersection) Westerly side of Mississaga Street Southerly side of Riverview Street

Westerly Side of Nottinghill Gate

1987-100; 1988-056; 1989-84; 1890-28; 1993-123; 1994-201; 1997-108;; 1999-132; 2001-209; 2006-179; 2012-040; 2012-062; 2012-112; Mar. 1987; Feb. 1988; May 1989; Feb. 1990; Aug. 1993; Nov. 1994; June 1997; Aug. 1994; June 1997; Aug. 1997; Aug.

Amended by By-law

Chancery Lane East

Chapelton Place

Chamberlain Lane Chamberlain Lane

Schedule "12" - 186 -

Page 30