

Appendix A

THE CORPORATION OF THE TOWN OF OAKVILLE

BY-LAW NUMBER 2014-121

A by-law to amend By-law 1984-1 (The Traffic By-law)

WHEREAS is it desirable to amend By-law 1984-1 by:

- a) Introducing a "No Parking at Anytime" restrictions on both sides of HOLLY COURT from GOLDEN MEADOW TRAIL to ITS EASTERLY LIMITS; and
- b) Introducing a "No Parking at Anytime" restrictions on both sides of OWEN COURT from OTTER CRESCENT to ITS EASTERLY LIMITS; and
- Introducing a "No Parking at Anytime" restrictions on both sides of PLEASANT VIEW COURT from MONTROSE ABBEY DRIVE to ITS EASTERLY LIMITS; and
- d) Introducing a "No Parking at Anytime" restrictions on both sides of PRIORY COURT from OLD ABBEY LANE to ITS NORTHERLY LIMITS; and
- e) Introducing a "No Parking at Anytime" restrictions on both sides of PRIVET PLACE from REDBUD AVENUE to ITS EASTERLY LIMITS; and
- f) Introducing a "No Parking at Anytime" restrictions on both sides of SHANLEY TERRACE from PATRICIA DRIVE to ITS NORTHERLY LIMITS; and
- g) Introducing a "No Parking at Anytime" restrictions on both sides of ST. DOMINIC CRESCENT from SUSSEX STREET to VENTURA DRIVE; and
- h) Introducing a "No Parking at Anytime" restrictions on both sides of STANBURY ROAD from SECORD AVENUE to ITS WESTERLY LIMITS; and
- i) Introducing a "No Parking at Anytime" restrictions on both sides of SYBELLA DRIVE from REBECCA STREET to ITS SOUTHERLY LIMITS; and
- j) Introducing a "No Parking at Anytime" restrictions on both sides of TAPLOW CRESCENT from PINEGROVE ROAD to LEES LANE; and



- k) Introducing a "No Parking at Anytime" restrictions on both sides of THE CANADIAN ROAD from ROYAL WINDSOR DRIVE to ITS EASTERLY LIMITS; and
- Introducing a "No Parking at Anytime" restrictions on both sides of THE LINKS DRIVE from FAIRWAY HILLS BOULEVARD to ITS NORTHERLY LIMITS; and
- m) Introducing a "No Parking at Anytime" restrictions on both sides of THORNHILL DRIVE from SECORD AVENUE to SHERIN DRIVE; and
- n) Introducing a "No Parking at Anytime" restrictions on both sides of URWIN CRESCENT from WYANDOTTE DRIVE to BRIDGE ROAD; and
- Introducing a "No Parking at Anytime" restrictions on both sides of VALLEYVIEW COURT from SPRING GARDEN ROAD to ITS SOUTHERLY LIMITS; and
- p) Introducing a "No Parking at Anytime" restrictions on both sides of VENTURA DRIVE from SUSSEX STREET to BRIDGE ROAD; and
- q) Introducing a "No Parking at Anytime" restrictions on both sides of WANETA DRIVE from WEYBOURNE ROAD to REBECCA STREET; and
- r) Introducing a "No Parking at Anytime" restrictions on both sides of WILLOW TERRACE from WINDRUSH DRIVE to ITS WESTERLY LIMITS; and
- s) Introducing a "No Parking at Anytime" restrictions on both sides of WILLOWBROOK DRIVE from REBECCA STREET to ITS WESTERLY LIMITS; and
- t) Introducing a "No Parking at Anytime" restrictions on both sides of WINSTON ROAD from MAPLEHURST AVENUE to BRIDGE ROAD; and
- u) Introducing a "No Parking at Anytime" restrictions on both sides of WITHNELL CRESCENT from SUNSET DRIVE to SUNSET DRIVE; and
- v) Introducing a "No Parking at Anytime" restrictions on both sides of WOBURN CRESCENT from TREVOR DRIVE to TREVOR DRIVE; and





- w) Introducing a "No Parking at Anytime" restrictions on both sides of WOLSEY CRESCENT from TAPLOW CRESCENT to PINEGROVE ROAD; and
- x) Introducing a "No Parking at Anytime" restrictions on both sides of WOOD PLACE over ITS ENTIRE LENGTH; and
- y) Introducing a "No Parking at Anytime" restrictions on both sides of WOODALE AVENUE from JEANETTE DRIVE to PINELAND AVENUE; and
- Introducing a "No Parking at Anytime" restrictions on both sides of WOODGROVE PLACE from SPRINGWOOD CRESCENT to ITS WESTERLY LIMITS; and
- Introducing a "No Parking at Anytime" restrictions on both sides of WOODBRIAR COURT from POSTMASTER DRIVE to ITS SOUTHERLY LIMITS; and
- bb) Introducing a "No Parking at Anytime" restrictions on both sides of WOODLAND DRIVE from MAPLE GROVE DRIVE to PINEHURST DRIVE; and
- cc) Introducing a "No Parking at Anytime" restrictions on both sides of WOODMONT CRESCENT from MARIPOSA ROAD to MARIPOSA ROAD and
- dd) Introducing a "No Parking at Anytime" restrictions on both sides of WOODVIEW DRIVE from ABBEYWOOD DRIVE to FAIRMEADOW TRAIL; and
- ee) Introducing a "No Parking at Anytime" restrictions on both sides of WORTH PLACE from YALE CRESCENT to ITS EASTERLY LIMITS; and
- ff) Introducing a "No Parking at Anytime" restrictions on both sides of WREN AVENUE from VALLEY DRIVE to SHERIN DRIVE; and
- gg) Introducing a "No Parking at Anytime" restrictions on both sides of WYNCHGATE STREET from LEES LANE to ITS WESTERLY LIMITS; and
- hh) Introducing a "No Stopping at Anytime" restrictions on both sides of HOLLY COURT from GOLDEN MEADOW TRAIL to ITS EASTERLY LIMITS; and



- ii) Introducing a "No Stopping at Anytime" restrictions on both sides of OWEN COURT from OTTER CRESCENT to ITS EASTERLY LIMITS; and
- jj) Introducing a "No Stopping at Anytime" restrictions on both sides of PLEASANT VIEW COURT from MONTROSE ABBEY DRIVE to ITS EASTERLY LIMITS; and
- kk) Introducing a "No Stopping at Anytime" restrictions on both sides of PRIORY COURT from OLD ABBEY LANE to ITS NORTHERLY LIMITS; and
- II) Introducing a "No Stopping at Anytime" restrictions on both sides of PRIVET PLACE from REDBUD AVENUE to ITS EASTERLY LIMITS; and
- mm) Introducing a "No Stopping at Anytime" restrictions on both sides of SHANLEY TERRACE from PATRICIA DRIVE to ITS NORTHERLY LIMITS; and
- nn) Introducing a "No Stopping at Anytime" restrictions on both sides of ST. DOMINIC CRESCENT from SUSSEX STREET to VENTURA DRIVE; and
- oo) Introducing a "No Stopping at Anytime" restrictions on both sides of STANBURY ROAD from SECORD AVENUE to ITS WESTERLY LIMITS; and
- pp) Introducing a "No Stopping at Anytime" restrictions on both sides of SYBELLA DRIVE from REBECCA STREET to ITS SOUTHERLY LIMITS; and
- qq) Introducing a "No Stopping at Anytime" restrictions on both sides of TAPLOW CRESCENT from PINEGROVE ROAD to LEES LANE; and
- rr) Introducing a "No Stopping at Anytime" restrictions on both sides of THE CANADIAN ROAD from ROYAL WINDSOR DRIVE to ITS EASTERLY LIMITS; and
- ss) Introducing a "No Stopping at Anytime" restrictions on both sides of THE LINKS DRIVE from FAIRWAY HILLS BOULEVARD to ITS NORTHERLY LIMITS; and
- tt) Introducing a "No Stopping at Anytime" restrictions on both sides of THORNHILL DRIVE from SECORD AVENUE to SHERIN DRIVE; and



- uu) Introducing a "No Stopping at Anytime" restrictions on both sides of URWIN CRESCENT from WYANDOTTE DRIVE to BRIDGE ROAD; and
- vv) Introducing a "No Stopping at Anytime" restrictions on both sides of VALLEYVIEW COURT from SPRING GARDEN ROAD to ITS SOUTHERLY LIMITS; and
- ww) Introducing a "No Stopping at Anytime" restrictions on both sides of VENTURA DRIVE from SUSSEX STREET to BRIDGE ROAD; and
- xx) Introducing a "No Stopping at Anytime" restrictions on both sides of WANETA DRIVE from WEYBOURNE ROAD to REBECCA STREET; and
- yy) Introducing a "No Stopping at Anytime" restrictions on both sides of WILLOW TERRACE from WINDRUSH DRIVE to ITS WESTERLY LIMITS; and
- zz) Introducing a "No Stopping at Anytime" restrictions on both sides of WILLOWBROOK DRIVE from REBECCA STREET to ITS WESTERLY LIMITS; and
- aaa) Introducing a "No Stopping at Anytime" restrictions on both sides of WINSTON ROAD from MAPLEHURST AVENUE to BRIDGE ROAD; and
- bbb) Introducing a "No Stopping at Anytime" restrictions on both sides of WITHNELL CRESCENT from SUNSET DRIVE to SUNSET DRIVE; and
- ccc) Introducing a "No Stopping at Anytime" restrictions on both sides of WOBURN CRESCENT from TREVOR DRIVE to TREVOR DRIVE; and
- ddd) Introducing a "No Stopping at Anytime" restrictions on both sides of WOLSEY CRESCENT from TAPLOW CRESCENT to PINEGROVE ROAD; and
- eee) Introducing a "No Stopping at Anytime" restrictions on both sides of WOOD PLACE over ITS ENTIRE LENGTH; and
- fff) Introducing a "No Stopping at Anytime" restrictions on both sides of WOODALE AVENUE from JEANETTE DRIVE to PINELAND AVENUE; and



- ggg) Introducing a "No Stopping at Anytime" restrictions on both sides of WOODGROVE PLACE from SPRINGWOOD CRESCENT to ITS WESTERLY LIMITS; and
- hhh) Introducing a "No Stopping at Anytime" restrictions on both sides of WOODBRIAR COURT from POSTMASTER DRIVE to ITS SOUTHERLY LIMITS; and
- iii) Introducing a "No Stopping at Anytime" restrictions on both sides of WOODLAND DRIVE from MAPLE GROVE DRIVE to PINEHURST DRIVE; and
- jjj) Introducing a "No Stopping at Anytime" restrictions on both sides of WOODMONT CRESCENT from MARIPOSA ROAD to MARIPOSA ROAD; and
- kkk) Introducing a "No Stopping at Anytime" restrictions on both sides of WOODVIEW DRIVE from ABBEYWOOD DRIVE to FAIRMEADOW TRAIL; and
- III) Introducing a "No Stopping at Anytime" restrictions on both sides of WORTH PLACE from YALE CRESCENT to ITS EASTERLY LIMITS; and
- mmm) Introducing a "No Stopping at Anytime" restrictions on both sides of WREN AVENUE from VALLEY DRIVE to SHERIN DRIVE; and
- nnn) Introducing a "No Stopping at Anytime" restrictions on both sides of WYNCHGATE STREET from LEES LANE to ITS WESTERLY LIMITS; and
- ooo) Introducing a "Commercial Vehicles Loading / Unloading Zone" restriction from Monday to Sunday Inclusive on the south side of JOHN STREET from CHISHOLM STREET to FORSYTHE STREET.
- ppp) Introducing "Through Highway Stop" provisions on WADE STREET from the WESTERLY SIDE OF MORDEN ROAD to the EASTERLY SIDE OF WEIGHTON DRIVE; and
- qqq) Introducing "Through Highway Stop" provisions on WADSWORTH STREET from the WESTERLY SIDE OF MORDEN ROAD to the EASTERLY SIDE OF WEIGHTON DRIVE; and



- rrr) Introducing "Through Highway Stop" provisions on WAKEHURST CRESCENT from the EASTERLY SIDE OF PRINCE JOHN CIRCLE to the EASTERLY SIDE OF PRINCE JOHN CIRCLE; and
- sss) Introducing "Through Highway Stop" provisions on WALTON STREET from the WESTERLY SIDE OF MORDEN ROAD to the EASTERLY SIDE OF WEIGHTON DRIVE; and
- ttt) Introducing "Through Highway Stop" provisions on WANETA DRIVE from the NORTHERLY SIDE OF REBECCA STREET to the WESTERLY SIDE OF WEYBOURNE ROAD; and
- uuu) Introducing "Through Highway Stop" provisions on WATERSTONE COURT from the NORTHERLY SIDE OF LAKESHORE ROAD EAST to ITS WESTERLY LIMITS; and
- vvv) Introducing "Through Highway Stop" provisions on WAVERLY AVENUE from the WESTERLY SIDE OF VALLEY DRIVE to the EASTERLY SIDE OF SHERIN DRIVE; and
- www) Introducing "Through Highway Stop" provisions on WEAVER AVENUE from the WESTERLY SIDE OF WEDGEWOOD DRIVE to ITS WESTERLY LIMITS; and
- xxx) Introducing "Through Highway Stop" provisions on WEIR AVENUE from the NORTHERLY SIDE OF WELLINGTON CRESCENT to the EASTERLY SIDE OF WELLINGTON CRESCENT; and
- yyy) Introducing "Through Highway Stop" provisions on WENDALL PLACE from the SOUTHERLY SIDE OF PINEGROVE ROAD to ITS SOUTHERLY LIMITS; and
- zzz) Introducing "Through Highway Stop" provisions on WENDY LANE from the NORTHERLY SIDE OF REBECCA STREET to the SOUTHERLY SIDE OF WILLOWBROOK DRIVE; and
- aaaa)Introducing "Through Highway Stop" provisions on WENTWORTH STREET from the WESTERLY SIDE OF MORDEN ROAD to the EASTERLY SIDE OF WEIGHTON DRIVE; and
- bbbb)Introducing "Through Highway Stop" provisions on WESTWOOD DRIVE from the SOUTHERLY SIDE OF REBECCA STREET to ITS SOUTHERLY LIMITS; and





- cccc) Introducing "Through Highway Stop" provisions on WHITTINGTON PLACE from the NORTHERLY SIDE OF LAKESHORE ROAD WEST to ITS NORTHERLY LIMITS; and
- dddd)Introducing "Through Highway Stop" provisions on WITHNELL CRESCENT from the WESTERLY SIDE OF SUNSET DRIVE to the WESTERLY SIDE OF SUNSET DRIVE; and
- eeee)Introducing "Through Highway Stop" provisions on WOBURN CRESCENT from the SOUTHERLY SIDE OF TREVOR DRIVE to the SOUTHERLY SIDE OF TREVOR DRIVE; and
- ffff) Introducing "Through Highway Stop" provisions on WOLSEY CRESCENT from the WESTERLY SIDE OF TAPLOW CRESCENT to the SOUTHERLY SIDE OF PINEGROVE ROAD; and
- gggg)Introducing "Through Highway Stop" provisions on WOOD PLACE from the WESTERLY SIDE OF TOWER DRIVE to ITS WESTERLY LIMITS; and
- hhhh)Introducing "Through Highway Stop" provisions on WOODBRIAR COURT from the SOUTHERLY SIDE OF POSTMASTER DRIVE to ITS SOUTHERLY LIMITS; and
- iiii) Introducing "Through Highway Stop" provisions on WOODMONT CRESCENT from the SOUTHERLY SIDE OF MARIPOSA ROAD to the SOUTHERLY SIDE OF MARIPOSA ROAD; and
- jjjj) Introducing "Through Highway Stop" provisions on WOODVIEW DRIVE from the NORTHERLY SIDE OF ABBEYWOOD DRIVE to the EASTERLY SIDE OF FAIRMEADOW TRAIL; and
- kkkk) Introducing "Through Highway Stop" provisions on WORTH PLACE from the EASTERLY SIDE OF YALE CRESCENT to ITS EASTERLY LIMITS; and
- IIII) Introducing "Through Highway Stop" provisions on WREN AVENUE from the WESTERLY SIDE OF VALLEY DRIVE to the EASTERLY SIDE OF SHERIN DRIVE; and



WHEREAS it is necessary to amend the Traffic By-law to enact these provisions with the appropriate schedules attached.

COUNCIL ENACTS AS FOLLOWS:

The Traffic By-law is amended by deleting the following pages:

- a) Deleting page 53A and substituting page 53A as set out in Schedule "1" of this bylaw; and
- b) Deleting page 64B and substituting page 64B as set out in Schedule "1" of this bylaw; and
- c) Deleting page 66B and substituting page 66B as set out in Schedule "1" of this bylaw; and
- d) Deleting page 67A and substituting page 67A as set out in Schedule "1" of this bylaw; and
- e) Deleting page 72A and substituting page 72A as set out in Schedule "1" of this bylaw; and
- f) Deleting page 75A and substituting page 75A as set out in Schedule "1" of this bylaw; and
- g) Deleting page 77 and substituting page 77 as set out in Schedule "1" of this bylaw; and
- b) Deleting page 77A and substituting page 77A as set out in Schedule "1" of this bylaw; and
- Deleting page 77B and substituting page 77B as set out in Schedule "1" of this bylaw; and
- j) Deleting page 77B and substituting page 77B as set out in Schedule "1" of this bylaw; and
- beleting page 78A and substituting page 78A as set out in Schedule "1" of this bylaw; and



- Deleting page 80 and substituting page 80 as set out in Schedule "1" of this bylaw; and
- m) Deleting page 80B and substituting page 80B as set out in Schedule "1" of this bylaw; and
- n) Deleting page 81 and substituting page 81 as set out in Schedule "1" of this bylaw; and
- o) Deleting page 82 and substituting page 82 as set out in Schedule "1" of this bylaw; and
- p) Deleting page 84A and substituting page 84A as set out in Schedule "1" of this bylaw; and
- q) Deleting page 84B and substituting page 84B as set out in Schedule "1" of this bylaw; and
- r) Deleting page 85A and substituting page 85A as set out in Schedule "1" of this bylaw; and
- s) Deleting page 85B and substituting page 85B as set out in Schedule "1" of this bylaw; and
- t) Deleting page 86 and substituting page 86 as set out in Schedule "1" of this bylaw; and
- u) Deleting page 86A and substituting page 86A as set out in Schedule "1" of this bylaw; and
- v) Deleting page 132A and substituting page 132A as set out in Schedule "6" of this bylaw; and
- w) Deleting page 137E and substituting page 137E as set out in Schedule "6" of this bylaw; and
- x) Deleting page 139A and substituting page 139A as set out in Schedule "6" of this bylaw; and
- y) Deleting page 142A and substituting page 142A as set out in Schedule "6" of this bylaw; and

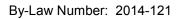


- z) Deleting page 144 and substituting page 144 as set out in Schedule "6" of this bylaw; and
- aa)Deleting page 145 and substituting page 145 as set out in Schedule "6" of this bylaw; and
- bb)Deleting page 145A and substituting page 145A as set out in Schedule "6" of this bylaw; and
- cc) Deleting page 145B and substituting page 145B as set out in Schedule "6" of this bylaw; and
- dd)Deleting page 145D and substituting page 145D as set out in Schedule "6" of this bylaw; and
- ee)Deleting page 146C and substituting page 146C as set out in Schedule "6" of this bylaw; and
- ff) Deleting page 147A and substituting page 147A as set out in Schedule "6" of this bylaw; and
- gg)Deleting page 147B and substituting page 147B as set out in Schedule "6" of this bylaw; and
- hh)Deleting page 148 and substituting page 148 as set out in Schedule "6" of this bylaw; and
- ii) Deleting page 149C and substituting page 149C as set out in Schedule "6" of this bylaw; and
- jj) Deleting page 150 and substituting page 150 as set out in Schedule "6" of this bylaw; and
- kk) Deleting page 150A and substituting page 150A as set out in Schedule "6" of this bylaw; and
- II) Deleting page 150B and substituting page 150B as set out in Schedule "6" of this bylaw; and
- mm) Deleting page 150C and substituting page 150C as set out in Schedule "6" of this bylaw; and



- nn) Deleting page 155 and substituting page 155 as set out in Schedule "8" of this bylaw; and
- oo) Deleting page 291 and substituting page 291 as set out in Schedule "12" of this bylaw; and
- pp) Deleting page 294 and substituting page 294 as set out in Schedule "12" of this bylaw; and
- qq) Deleting page 295 and substituting page 295 as set out in Schedule "12" of this bylaw; and
- rr) Deleting page 296 and substituting page 296 as set out in Schedule "12" of this bylaw; and
- ss) Deleting page 298A and substituting page 298A as set out in Schedule "12" of this bylaw; and
- tt) Deleting page 299 and substituting page 299 as set out in Schedule "12" of this bylaw; and
- uu) Deleting page 302 and substituting page 302 as set out in Schedule "12" of this bylaw; and
- vv) Deleting page 303 and substituting page 303 as set out in Schedule "12" of this bylaw; and
- ww) Deleting page 304 and substituting page 304 as set out in Schedule "12" of this bylaw; and

PASSED this 22 nd day of December, 2014	
	CI FRK



Page No.: 53A Schedule "1"


Amended by By-law; 1985-201; 1986-78; 1987-100; 1988-68; 1989-219; 1990-28; 1991-225; 1991-225; 1991-220; 1992-39; 1993-30; 1993-214; 1993-314; July 1985; April 1986; March 1987; Feb. 1988; May 1990; Feb. 1991; Aug. 1991; Sept. 1991; Nov. 1991; May 1992; June 1993; Aug. 1993; Dec. 1993; Dec. 1993; June 1993; Aug. 1995-21; 1996-23; 1996-23; 1996-24; 1999-105; 1998-164; 1999-105; 1999-28; 2000-050; 2000-180; 2002-042; 2004-115; 2013-078; 2014-121; Aug. 1995; Dec. 1995; Dec. 1995; June 1997; June 1997; Juny 1998; May 1999; May 2000; Sept. 2000; May 2002; Juny 2004; June 2013; Dec. 2014; Dec. 2014; June 2013; June 2013; Dec. 2014; June 2013; Jun



SCHEDULE "1" SECTION 5(3) NO PARKING AT ANYTIME – SIGNS ON DISPLAY

Column 1 <u>Highway</u>	Column 2 <u>Location From</u>	Column 3 <u>Location To</u>	Column 4 Side(s)
Hill Ridge Court	Sheltered Oak Court	Its Northerly Limits	Both
Hillhurst Road	Morrison Road	Trelawn Avenue	Both
Hilltop Lane	Ridge Landing	Fourth Line	Both
Hilton Lane	Playter Place	Playter Place	Both
Hillview Crescent	Holton Heights Drive	Holton Heights Drive	Both
Hixon Street	Its Easterly Limits	Bronte Road	Both
Hiram Terrace	Sixteen Mile Creek	Gardenbrook Avenue	Both
Holborne Place	Livingston Road	Its Easterly Limits	Both
Holly Court	Golden Meadow Trail	Its Easterly Limits	Both
Hollybrook Drive	Lionstone Drive	Ashmore Drive	Both
Hollyfield Crescent	Ingledene Drive	Ingledene Drive	Both
Holyrood Avenue	Lakeshore Road West	Its Northerly Limits	Both

Page 13





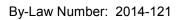
>	ı		
ISPLA			
NO PARKING AT ANYTIME - SIGNS ON DISPL			
SIGNS			
TIME			
TANY			
ING A			
PAR			
Ž			

Column 1 <u>Highway</u>	Column 2 <u>Location From</u>	Column 3 Location To	Column 4 Side(s)
Osprey Lane	Gulledge Trail	Pinecliff Road	Both
Otter Crescent	Oxford Avenue	Oxford Avenue	Both
Outlook Terrace	Monks Passage	Its Northerly Limits	Both
Overfield Road	Glenfield Road	Waubanoka Way	Both
Overton Place	Overton Place	Richards Crescent	Both
Owen Court	Otter Crescent	Its Easterly Limits	Both
Owlridge Drive	Bingham Road	Waubanoka Way	Both
Oxford Avenue	Its Southerly Limits	River Oaks Boulevard West	Both
Oxlow Drive	Richards Crescent	Oxford Avenue	Both

Amended by By-law: 1985-201; 1986-78; 1987-100; 1988-56; 1989-84; 1989-219; 1990-28; 1991-225; 1991-226; 1991-270; 1992-99; 1993-105; 1993-123; 1993-214; 1993; 1993-123; 1993-1

Page No.: 64B Schedule "1"

1994-115; 1994-201; 1995-136; 1995-231; 1996-58; 1997-106; 1999-132; 1999-132; 1999-281; 2000-050; 2000-180; 2002-042; 2013-057; 2014-121; Aug. 1994; Nov.1994; Aug. 1995; Dac. 1995; April 1995; June 1997; July 1996; Aug. 1999; Dac. 1999; May 2000; Sept. 2000; May 2002; Dac. 2013; Dac. 2014;

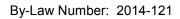




Column 1 <u>Highway</u>	Column 2 Location From	Column 3 <u>Location To</u>	Column 4 Side(s)
Pineway Court	Its Southerly Limits	Pilgrims Way	Both
Pinewood Avenue	Chartwell Road	Poplar Drive	Both
Pipers Greeen	Pipers Green	Montrose Abbey Drive	Both
Poplar Drive	Lavander Lane	Its Northerly Limits	Both
Potters Wheel Crescent	Pilgrims Way	Pilgrims Way	Both
Playter Place	King's College Drive	Its Southerly Limits	Both
Pleasant View Court	Montrose Abbey Drive	Its Easterly Limits	Both
Plymouth Drive	Bristol Circle (Westerly Intersection)	Winston Churchill Boulevard	Both
Pond Road	Maitland Road	Stratford Road	Both
Pondview Place	Ravineview Way	Woodridge Way	Both
Portree Crescent	Valleyridge Drive	Valleyridge Drive	Both
Postmaster Drive	Heritage Way	Dundas Street West	Both
Amended by By-law: 1985-201; 1986-78; 1987-100	Amended by By-law; 1885-201; 1886-78 ; 1887-100 ; 1888-66 ; 1888-84 ; 1989-219 ; 1990-28 ; 1991-225 ; 1991-225 ; 1991-226 ; 1991-220 ; 1993-99 · 1993-46 · 1993-193 ; 1991-220 ; 1991-220 ; 1991-220 ; 1993-90 · 1993-90 · 1993-193 ; 1991-210 ; 1993-90 · 1993-193 ; 1991-210 ; 1993-90 · 1993-193 ; 1991-210 ; 1993-90 · 1993-193 ; 1991-210 ; 1993-90 · 1993-193 ; 1991-210 ; 1993-90 · 1993-193 ; 1991-210 ; 1993-90 · 1993-193 ; 1991-210 ; 1993-90 · 1993-193 ; 1991-210 ; 1991-220 ; 1991-220 ; 1991-220 ; 1991-220 ; 1991-210 ; 1993-90 · 1993-193 ; 1991-210	1991-225 : 1991-226 : 1991-270 : 1992-99 : 1993-06 : 199	3-123 - 1993-214 -

1985-201; 1985-38; 1987-100; 1988-56; 1989-84; 1989-29; 1991-45; 1991-45; 1991-225; 1991-226; 1991-270; 1992-99; 1993-06; 1993-123; 1993-214;
July 1985; April 1986, March 1987; Feb. 1988; May 1989; Feb. 1990; Feb. 1990; Feb. 1991; Sept. 1991; Nov. 1991; May 1992; June 1993; Aug. 1993; Dec. 1993;
1994-115; 1994-201; 1995-136; 1995-331; 1996-58; 1997-106; 1998-132; 1999-261; 2000-180; 2000-180; 2000-113; 2010-138; 2013-097; 2014-121;
Aug. 1994; Aug. 1995; Dec. 1995; April 1996; June 1997; July 1998; Aug. 1999; Dec. 2014; May 2000; May 2002; July 2009; Aug. 2010; Dec. 2014; Dec. 2014;

Page No.: 66B Schedule "1"



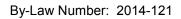
Page No∴ 67A Schedule "1"

Amended by By-law: 1985-201; 1986-78; 1987-100; 1988-56; 1989-84; 1989-219; 1990-28; 1991-225; 1991-225; 1991-220; 1992-99; 1992-105; 1993-123; 1993-214; July 1985; Amil 1986; March 1987; Feb. 1988; May 1989; Feb. 1991; Feb. 1991; Aug. 1991; Sept. 1991; Nov. 1991; May 1992; June 1993; Aug. 1993; Dec. 1995; Dec. 1995; Dec. 1995; June 1995;



SCHEDULE "1"
SECTION 5(3)
NO PARKING AT ANYTIME – SIGNS ON DISPLAY

Column 1 <u>Highway</u>	Column 2 <u>Location From</u>	Column 3 <u>Location To</u>	Column 4 Side(s)
Presquille Drive	Arrowhead Rcad	Wasaga Drive	Both
Prince Charles Drive	Bartos Drive	St. Augustine Drive	Both
Prince John Circle	Kingsway Drive	Kingsway Drive	Both
Prince Michael Drive	North Ridge Trail	Dundas Street	Both
Princess Anne Court	Prince Charles Drive	Its Northerly Limits	Both
Princess Royal Court	Princess Royal Court	McCraney Street West	Both
Princeton Crescent	Martindale Avenue	Martindale Avenue	Both
Priory Court	Old Abbey Lane	Its Northerly Limits	Both
Progress Court	Its Southerly Limits	South Service Road West	Both
Proudfoot Trail	Westoak Trails Boulevard	Dundas Street West	Both
Providence Road	Over Its Entire Length		Both
Privet Place	Redbud Avenue	Its Easterly Limits	Both





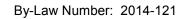
SCHEDULE "1" SECTION 5(3)

NO PARKING AT ANYTIME - SIGNS ON DISPLAY	

Column 4 Side(s) Both Both Both Both Both McCraney Street East Its Northerly Limits Its Northerly Limits Wyandotte Drive Arbourview Drive Tracina Drive Column 3 Location To Stillmeadow Road (Northerly Intersection) Column 2 Location From Bayshire Drive Patricia Drive Bridge Road Walby Drive Sixth Line Shady Glen Road Shaftsbury Court Shanley Terrace Shamrock Lane Seymour Drive Sewell Drive Column 1 Highway

Amended by By-law: 1985-201; 1986-78; 1987-100; 1988-68; 1989-84; 1989-219; 1990-28; 1991-225; 1991-225; 1991-270; 1992-99; 1993-105; 1993-123; 1993-214; July 1985; April 1986; March 1987; Feb. 1988; May 1991; Feb. 1991; Nov. 1991; Nov. 1991; May 1992; June 1993; Aug. 1993; Dec. 1993; 1993-214; July 1995; April 1996; May 1992; June 1993; April 1995; Ap

Page No.: 72A Schedule "1"

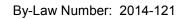




Column 1 Highway	Column 2 Location From	Column 3 Location To	Column 4 Side(s)
St. Ann's Court	Its Easterly Limits	East Street	Both
St. Augustine Drive	Elmwood Drive	Speers Road	Both
St. Dominic Crescent	Sussex Street	Ventura Drive	Both
Stafford Drive	Sandbrook Road	Warwick Avenue	Both
Stalybridge Drive	Colonel William Parkway	Its Westerly Limits	Both
Stanbury Road	Secord Avenue	Its Westerly Limits	Both
Stanfield Drive	Rebecca Street	Bridge Road	Both
Stationmaster Lane	Mayors Manor	Shipwright Road	Both
Stedford Road	Stevenson Road	Burloak Drive	Both
Stefi Trail	Howell Road	New Wood Drive	Both
Stephans Crescent	Wildwood Drive	Fourth Line	Both

Amended by By-law: 1985-201; 1986-78; 1987-100; 1988-66; 1989-84; 1989-219; 1990-28; 1991-225; 1991-225; 1991-225; 1991-225; 1991-26; 1993-105; 1993-105; 1993-123; 1993-214; 1993-105; 19

Page No.: 75A Schedule "1"

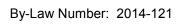




Column 1 <u>Highway</u>	Column 2 <u>Location From</u>	Column 3 <u>Location To</u>	Column 4 Side(s)
Sunset Drive	Hixon Street	Bridge Road	Both
Superior Court	Its Easterly Limits	Burloak Drive	Both
Surrey Drive	Its Southerly Limits	Rebecca Street	Both
Susquehanna Court	Over Its Entire Length		Both
Sussex Street	Rebecca Street	Ventura Drive	Both
Swann Drive	Seabrook Drive	Saxon Road	Both
Swansea Drive	Honeyvale Road	Mississaga Street	Both
Sybella Drive	Rebecca Street	Its Southerly Limits	Both
Sycamore Street	Jonathan Drive	Its Easterly Limits	Both

Page No.: 77 Schedule "1"

Amended by By-law; 1985-201; 1986-78; 1887-100; 1988-68; 1888-84; 1988-219; 1990-28; 1991-225; 1991-225; 1991-225; 1991-220; 1992-69; 1993-214; July 1985; April 1986; March 1987; Feb. 1988; May 1990; Feb. 1990; Beb. 1990; Beb. 1990; June 1993; Aug. 1993-214; June 1993; Aug. 1995-105; 1996-86; 1999-105; 1999-105; 1999-105; 1999-105; 1999-105; 1999-105; 1999-105; 1999-106; 1999-106; 1999-106; 1999-106; 1999-106; 1999; May 2000; Sept. 2000-342; Dec. 2014; Dec.






Column 1 Highway_	Column 2 Location From	Column 3 Location To	Column 4 Side(s)
Talbot Drive	Walby Drive	Shamrock Lane	Both
Tamarack Circle	Its Southerly Limits	Pinegrove Road	Both
Tanglewood Court	Spring Garden Road	Its Easterly Limits	Both
Tanner Court	Postmaster drive	Its Northerly Limits	Both
Tansley Drive	Valley Drive	Tennyson Drive	Both
Taplow Crescent	Pinegrove Road	Lees Lane	Both
Taunton Road	Glenashton Drive	Oak Park Boulevard	Both
Tavistock Square	Lakeshore Road West	Its Northerly Limits	Both

Amended by By-law: 1985-201; 1986-78; 1987-100; 1988-68; 1989-219; 1990-28; 1991-225; 1991-225; 1991-220; 1993-209; 1993-30; 1993-214; July 1985; April 1986; March 1987; Feb. 1988; May 1990; Feb. 1990; Feb. 1991; Aug. 1991; Sept. 1991; Nov. 1991; May 1992; June 1993; Aug. 1993; Dec. 1993; 1994-201; 1994-201; 1996-136; 1996-231; 1996-23; 1999-164; 1999-164; 1999-261; 2000-050; 2000-180; 2002-042; 2014-088; 2014-121; Aug. 1995; Dec. 1995; Dec. 1995; June 1997; July 1998; May 1999; Dec. 1999; May 2000; Sept. 2000; May 2002; June 2014; Dec. 2014;

Page No.: 77A Schedule "1"





Column 1 <u>Highway</u>	Column 2 Location From	Column 3 Location To	Column 4 Side(s)
Tawny Crescent	Creek Path Avenue	Creek Path Avenue	Both
Teak Crescent	Rosewood Lane	Rosewood Lane	Both
Tecumseh Crescent	Mississaga Street	Chalmers Street	Both
Tennyson Drive	Vickery Drive	Bridge Road	Both
Tesla Court	Over Its Entire Length		Both
The Canadian Road	Royal Windsor Drive	Its Easterly Limits	Both
The Greenery	Sixth Line	Munn's Avenue East	Both

Amended by By-law; 1985-201; 1986-78; 1987-100; 1988-58; 1989-84; 1989-219; 1990-28; 1991-225; 1991-226; 1991-220; 1992-99; 1992-105; 1993-121; 1993-214; July 1985; Amil 1986; March 1987; Feb. 1988; May 1991; Amil 1991; Mov. 1994-201; 1996-301; 1996-301; 1996-301; 1996-301; 2000-300; 2000-302; 2014-058; 2014-058; 2014-121; Aug. 1994; Nov. 1994; Nov. 1994; Mov. 1994; Mov. 1995; Dec. 1995; Amil 1996; June 1997; July 1998; May 1999; May 2000; June 2014; Dec. 2014;


Page No.: 77B Schedule "1"

Both Both

Munn's Avenue East Its Northerly Limits

Fairway Hills Boulevard Chester Street

The Promenade The Links Drive





Column 4 Side(s) Column 2 Location From

Column 3 Location To

Oakhaven Drive Sherin Drive

Oakhaven Drive

Thorncrest Crescent

Column 1 Highway

Thornhill Drive Thornlea Drive

Salmon Road (Westerly Intersection) Kestell Boulevard Greenridge Circle

Salvator Boulevard

Hatfield Drive

Thruxton Drive

Secord Avenue

Both Both

Both

Both

Its Southerly Limits

Both

Both

Seneca Drive

Lake Ontario

Fairmeadow Trail

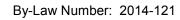
West Lynn Road

Tilcroft Gate

Tilford Road Timber Lane Amended by By-law: 1985-201; 1986-78; 1987-100; 1988-56; 1989-84; 1989-219; 1990-28; 1991-225; 1991-226; 1991-270; 1992-99; 1993-105; 1993-123; 1993-1214; 1991-270; 1993-123; 1

1994-115; 1994-201; 1995-136; 1995-231; 1996-88; 1997-106; 1999-164; 1999-132; 1999-261; 2000-050; 2000-180; 2002-042; 2014-068; 2014-121; Aug 1994; Nov 1994; Aug. 1995; Dec. 1995; April 1996; June 1997; July 1998; Aug. 1999; Dec. 1998; May 2000; Sept. 2000; May 2002; June 2014; Dec 2014;

Page No.: 78A Schedule "1"





Column 4 Side(s) Both Both Both Winston Churchill Boulevard Its Northerly Limits Its Westerly Limits Column 3 Location To Over Its Entire Length Column 2 Location From Yolanda Drive Sixth Line Sixth Line Upper Middle Road West Upper Middle Road East Upper Valley Crescent Upton Court Column 1 Highway

Both

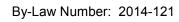
Bridge Road

Wyandotte Drive

Urwin Crescent

Amended by By-law: 1985-201; 1986-78; 1987-100; 1988-56; 1989-244; 1989-219; 1990-28; 1991-225; 1991-225; 1991-220; 1992-99; 1992-93; 1993-121; 1993-121; 1993-214; July 1985; April 1986; March 1987; Feb. 1988; May 1990; Feb. 1991; Feb. 1991; Aug. 1991; Sept. 1991; Mov. 1991; May 1992; June 1993; Aug. 1993; Dec. 1993; Dec. 1993; July 1994; Mov. 1994, Mov. 1994; Mov. 1994; Aug. 1995; April 1996; April

Page No.: 80 Schedule "1"





Column 1 Highway_	Column z <u>Location From</u>	Column 3 <u>Location To</u>	Column 4 Side(s)
Valley Mist Court	Vista Oak Road	Its Easterly Limits	Both
Valley Stream Place	Riverbank Way	Valley Forest Way	Both
Valleybrook Drive	Grosvenor Street	Glenvista Drive	Both
Valleyridge Drive	Richview Boulevard	Dundas Street West	Both
Valleyview Court	Spring Garden Road	Its Southerly Limits	Both
Valleywood Court	Its Easterly Limits	Nottinghill Gate	Both
Vance Drive	Hixon Street	Its Northerly Limits	Both

Page No.: 80B Schedule "1"

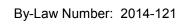
Both

Bridge Road

Bridge Road

Vanguard Crescent

Amended by By-law: 1985-201; 1986-78; 1987-100; 1988-56; 1989-248; 1989-248; 1990-28; 1991-225; 1991-225; 1991-270; 1992-99; 1992-103; 1993-123; 1993-214; July 1985; April 1986; March 1987; Feb. 1988; May 1995; Feb. 1997; Feb. 1991; Sept. 1991; Nov. 1991; May 1992; June 1993; Aug. 1993; Dec. 1993; Peb. 1993; Dec. 1993; Dec. 1993; Peb. 1993; Dec. 1993; Peb. 1993; Dec. 1993; Peb. 1993; Dec. 1993; Peb. 1993; Dec. 1995; April 1996; June 1993; June 1993; June 1993; Dec. 1999; June 1993; June 199






Column 1 <u>Highway</u>	Column 2 <u>Location From</u>	Column 3 <u>Location To</u>	Column 4 Side(s)
Venetia Drive	Walby Drive	Third Line	Both
Ventura Drive	Sussex Street	Bridge Road	Both
Vickery Drive	Tennyson Drive	Sandlewood Road	Both
Victoria Street	Over Its Entire Length		Both
Viewbank Crescent	Westminster Drive	Westminster Drive	Both
Viewmount Road	Valhalla Court	Its North-Westerly Limits	Both
Village Squire Lane	Golden Orchard Trail	Westoak Trails Boulevard	Both

Page No.: 81 Schedule "1"

Amended by By-law: 1985-201; 1986-78; 1987-100; 1988-68; 1989-84; 1989-219; 1990-28; 1991-225; 1991-226; 1991-220; 1992-399; 1993-123; 1993-123; 1993-124; 1991-126; 1991-1270; 1992-99; 1993-123; 1993-123; 1993-214; 1991-125; 1991-127; 1991-270; 1991-127; 1






Column 1 Highway_	Column 2 <u>Location From</u>	Column 3 <u>Location To</u>	Column 4 Side(s)
Wallace Park Lane	Reynolds Street	Allan Street	Both
Walton Street	Morden Road	Weighton Drive	Both
Waneta Drive	Weybourne Road	Rebecca Street	Both
Warbler Road	Hummingbird Way	Third Line	Both
Ward Court	Riverview Street	Its Southerly Limits	Both
Warland Road	Westminster Drive	Tracina Drive	Both
Warminster Drive	Rebecca Street	Pinegrove Road	Both
Warner Drive	Waldie Road	Stevenson Road	Both
Warren Drive	Cavendish Court	Maple Grove Drive	Both
Warwick Avenue	Sandbrook Rcad	Pinegrove Road	Both

Amended by By-law; 1985-201; 1986-78; 1987-100; 1988-68; 1989-84; 1989-219; 1990-28; 1991-225; 1991-225; 1991-270; 1992-99; 1993-193; 1993-123; 1993-123; 1993-123; 1993-123; 1993-123; 1993-123; 1993-123; 1993-123; 1993-123; 1993-123; 1993-123; 1993-123; 1993-123; 1993-123; 1993-123; 1993-123; 1993-123; 1993-123; 1993-264; 1993-123; 19


Page No.: 82 Schedule "1"





									Both (Sunday 7:00 a.m. to 2:00 p.m. Excepted)		1	Page No.: 84A Schedule "1"
Column 4 <u>Side(s)</u>	Both	Both	Both	Both	Both	Both	Both	Both	Both (Sunday 7:00 a.ı	Both	Both	33-106; 1993-123; 1993-214; 6 1993: Aug. 1993: Dec. 1993:
Column 3 <u>Location To</u>	Trafalgar Road	Its Northerly Limits	Stocksbridge Avenue	Lakeshore Road West	Bingley Crescent	Fourth Line	Chalmers Street	Allan Street	Allan Street	Bridge Road	Its Westerly Limits	1991-45 ; 1991-225 ; 1991-226 ; 1991-270 ; 1992-99 ; 199 eb 1991 Aug 1991 Sept 1991 Nov 1991 May 1992
Column 2 Location From	Trafalgar Road	Lakeshore Road West	Stocksbridge Avenue	Westdale Road	Stocksbridge Way	Morden Road	Victoria Street	Water Street	Navy Street	Lees Lane	Windrush Drive	Amended by By-law; 1985-201; 1985-78; 1987-100; 1988-56; 1989-84; 1989-219; 1990-28; 1991-226; 1991-226; 1991-220; 1992-99; 1993-106; 1993-123; 1993-214; 1997-140; 19
Column 1 Highway_	White Oaks Boulevard	Whittington Place	Whitworth Drive	Wilder Drive	Wildfel Way	Wildwood Drive	Willard Street	William Street	William Street	Willis Drive	Willow Terrace	Amended by By-law: 1985-201; 1986-78; V

Amended by By-law; 1985-201; 1986-78; 1987-100; 1988-54; 1989-244; 1980-28; 1991-225; 1991-226; 1991-270; 1992-99; 1993-105; 1993-125; 1993-121; 1991-270; 1992-99; 1993-105; 1993-125; 1993-214; 1997-105; 1991-270; 1991-270; 1992-90; 1992






Column 1 Highway_	Column 2 <u>Location From</u>	Column 3 <u>Location To</u>	Column 4 Side(s)
Willowbrook Drive	Rebecca Street	Its Westerly Limits	Both
Willowdown Road	Hixon Street	Tracina Drive	Both
Willowridge Court	Lakeshore Road West	Its Northerly Limits	Both
Will Scarlett Drive	Prince John Circle (Southerly Intersection)	Sherwood Heights Drive	Both
Wilmot Crescent	Stevenson Road	Stevenson Road	Both
Wilson Street	Walker Street	Bond Street	Both

Page No.: 84B Schedule "1"

Amended by By-law: 1985-201; 1986-78; 1987-100; 1988-56; 1989-84; 1989-219; 1990-28; 1991-225; 1991-225; 1991-270; 1992-99; 1993-193; 1993-214; 1991-214; 2001-1991;






Column 1 <u>Highway</u>	Column 2 <u>Location From</u>	Column 3 Location To	Column 4 Side(s)
Windsor Gate	Worthington Drive	Lakeshore Road West	Both
Wingrove Crescent	Lees Lane	Lees Lane	Both
Winston Road	Maplehurst Avenue	Bridge Road	Both
Winston Park Drive	Upper Middle Road East	Dundas Street East	Both
Winterbourne Drive	Kingsway Drive	Clearview Drive	Both
Withnell Crescent	Sunset Drive	Sunset Drive	Both
Woburn Crescent	Trevor Drive	Trevor Drive	Both
Wolfdale Avenue	Its South-Easterly Limits	Lakeshore Road West	Both
Wolsey Crescent	Taplow Crescent	Pinegrove Road	Both
Wood Place	Over Its Entire Length		
Woodale Avenue	Jeanette Drive	Pineland Avenue	Both

Amended by By-law: 1985-201; 1986-78; 1987-100; 1988-68; 1986-84; 1989-219; 1990-28; 1991-225; 1991-225; 1991-270; 1992-99; 1993-106; 1993-121; 19

Page No.: 85A Schedule "1"






Column 1 Highway_	Column 2 <u>Location From</u>	Column 3 <u>Location To</u>	Column 4 Side(s)
Woodbriar Court	Postmaster Drive	Its Southerly Limits	Both
Woodcrest Drive	Postmaster Drive	Mariposa Road	Both
Wooden Hill Circle	Over Its Entire Length		Both
Woodfield Road	Neyagawa Boulevard	Its Northerly Limits	Both
Woodgrove Place	Springwood Crescent	Its Westerly Limits	Both
Woodgate Drive	Postmaster Drive	Postmaster Drive	Both
Woodland Drive	Maple Grove Drive	Pinehurst Drive	Both
Woodhaven Park Drive	Lakeshore Road West	Sedgewick Crescent	Both
Woodmont Crescent	Mariposa Road	Mariposa Road	Both

Amended by By-law: 1985-201; 1986-78; 1987-100; 1988-66; 1989-84; 1989-219; 1990-28; 1991-225; 1991-225; 1991-270; 1992-99; 1993-105; 1993-124; 1993-214; July 1985; April 1986; March 1987; Feb. 1988; May 1991; Feb. 1991; Aug. 1991; Sept. 1991; Nov. 1991; May 1992, June 1993; Aug. 1993; Dec. 1993; 1994-201; 1994-201; 1995-231; 1995-231; 1995-86; 1998-164; 1999-162; 1999-261; 2000-060; 2000-180; 2002-042; 2014-121; Aug. 1995; Dec. 1995; Dec. 1998; Aug. 1998; A

Page No.: 85B Schedule "1"






Column 1 Highway	Column 2 <u>Location From</u>	Column 3 <u>Location To</u>	Column 4 Side(s)
Woodridge Way	Eighth Line	Ravineview Way	Both
Woodside Drive	Sedgewick Crescent	Rebecca Street	Both
Woodview Drive	Abbeywood Drive	Fairmeadow Trail	Both
Woody Road	Speers Road	Its Northerly Limits	Both
Worth Place	Yale Crescent	Its Easterly Limits	Both
Worthington Drive	Marine Drive	Sarah Lane	Both
Wren Avenue	Valley Drive	Sherin Drive	Both
Wuthering Heights Way	Richview Boulevard	Colonel William Parkway	Both
Wyandotte Drive	Bridge Road	Bridge Road	Both

Amended by By-law: 1985-201; 1986-78; 1987-100; 1988-68; 1989-84; 1989-219; 1990-28; 1991-225; 1991-226; 1991-270; 1992-99; 1993-123; 1993-214; July 1985; April 1986; March 1987; Feb. 1988; May 1997; Feb. 1991; Aug. 1991; Aug. 1991; May 1992; June 1993; Aug. 1993; Dec. 1993; 1993-214; July 1994-201; 1994-201; 1995-231; 1995-231; 1995-231; 1995-331; 1995-

Page No.: 86 Schedule "1"

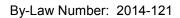




Column 4 Side(s) Both Both Both Both Both Its North-Westerly Limits Its Westerly Limits Kingsway Drive Column 3 Location To Bronte Road Bronte Road Village Wood Road Column 2 Location From Kingsway Drive Bridge Road Kerr Street Lees Lane Wynchgate Street Wyecroft Road Wynford Place Wyatt Street Wynten Way Column 1 Highway

Amended by By-law: 1985-201; 1986-78; 1987-100; 1988-68; 1989-219; 1990-28; 1991-225; 1991-225; 1991-270; 1992-39; 1993-103; 1993-213; 1993-214; July 1985; April 1986; March 1987; Feb. 1988; May 1990; Feb. 1990; April 1991; Sept.1991; May 1992; June 1993; Aug. 1993; Aug. 1993; April 1994-115; 1994-201; 1995-136; 1995-231; 1996-58; 1997-106; 1998-164; 1999-182; 1999-281; 2000-050; 2000-180; 2002-042; 2014-121; Aug. 1995; Dec. 1995; April 1996; June 1997; July 1998; Aug. 1999; Dec. 1999; May 2000; Sept.2000; May 2002; Dec. 2014;

Page No.: 86A Schedule "1"






Column 1 <u>Highway</u>	Column 2 <u>Location From</u>	Column 3 <u>Location To</u>	Column 4 Side(s)
Hilltop Lane	Ridge Landing	Fourth Line	Both
Hilton Lane	Playter Place	Playter Place	Both
Hillview Crescent	Holton Heights Drive	Holton Heights Drive	Both
Hiram Terrace	Sixteen Mile Drive	Gardenbrook Avenue	Both
Holborne Place	Livingston Road	Its Easterly Limits	Both
Hixon Street	Its Easterly Limits	Bronte Road	Both
Holly Court	Golden Meadow Trail	Its Easterly Limits	Both
Hollybrook Drive	Lionstone Drive	Ashmore Drive	Both
Hollyfield Crescent	Ingledene Drive	Ingledene Drive	Both
Holyrood Avenue	Lakeshore Road West	Its Northerly Limits	Both
Holton Heights Drive	Falgarwood Drive	Grand Boulevard	Both
Holyrood Avenue	Lakeshore Road West	Its South-Easterly limits	Both

Amended by By-law: 1985-201; 1986-78; 1987-100; 1988-56; 1989-84; 1989-219; 1980-28; 1990-201; 1990-224; 1991-48; 1991-426; 1991-270; 1992-89; 1992-184; 1993-016; July 1985; April 1986; March 1987; Feb. 1988; May 1989; Feb. 1980, Sept. 1980, Sept. 1980; Sept. 1981; May 1992; Aug. 1992, June 2013; 1993-118

Page No.: 132A Schedule "6"

2013-039; 2013-078; 2014-121; June 2013; Oct. 2013; Dec 2014;





Column 1 Highway	Column 2 Location From	Column 3 <u>Location To</u>	Column 4 Side(s)
Osborne Crescent	Culham Street	Culham Street	Both
Osler Court	Great Lakes Boulevard	Its North-Easterly Limits	Both
Osprey Lane	Gulledge Trail	Pinecliff Road	Both
Otter Crescent	Oxford Avenue	Oxford Avenue	Both
Outlook Terrace	Monks Passage	Its Northerly Limits	Both
Overfield Road	Glenfield Road	Waubanoka Way	Both
Overton Place	Overton Place	Richards Crescent	Both
Owen Court	Otter Crescent	Its Easterly Limits	Both
Owlridge Drive	Bingham Road	Waubanoka Way	Both
Oxford Avenue	Its Southerly Limits	River Oaks Boulevard West	Both
Oxlow Drive	Richards Crescent	Oxford Avenue	Both

Page No.: 137E Schedule "6" Amended by By-law: 1985-201; 1985-201; 1985-100; 1988-56; 1989-219; 1989-201; 1980-201; 1980-224; 1991-225; 1991-225; 1991-225; 1991-225; 1991-225; 1991-225; 1991-225; 1991-225; 1991-225; 1991-225; 1991-225; 1991-225; 1991-225; 1991-225; 1991-225; 1991-220; 1992-39; 1992-3





Column 1 Highway	Column 2 Location From	Column 3 <u>Location To</u>	Column 4 Side(s)
Prince Charles Drive	Bartos Drive	St. Augustine Drive	Both
Prince John Circle	Kingsway Drive	Kingsway Drive	Both
Prince Michael Drive	North Ridge Trail	Dundas Street	Both
Princess Anne Court	Prince Charles Drive	Its Northerly Limits	Both
Princess Royal Court	Princess Royal Court	McCraney Street West	Both
Princeton Crescent	Martindale Avenue	Martindale Avenue	Both
Pleasant View Court	Montrose Abbay Drive	Its Easterly Limits	Both
Priory Court	Old Abbey Lane	Its Northerly Limits	Both
Privet Place	Redbud Avenue	Its Easterly Limits	Both
Progress Court	Its Southerly Limits	South Service Road West	Both
Proudfoot Trail	Westoak Trails Boulevard	Dundas Street West	Both
Providence Road	Over Its Entire Length		Both

1993 -106 ; 1993-116 ; 1993-123 ; 1993-214 ; 1994-115 ; 1994-201 ; 1995-138 ; 1995-281 ; 1995-58 ; 1997-106 ; 1998-164 ; 1999-132 ; 1999-281 ; 2000-160 ; 2002-042 ; 2007-068 ; 2007-108 ; Amended by By-law: 1985-201; 1986-78; 1987-100; 1988-56; 1989-28; 1989-28; 1990-201; 1990-224; 1991-225; 1991-225; 1991-225; 1991-226; 1991-225; 1

Page No.: 139A Schedule "6"

2013-097; 2014-121; Dec. 2013; Dec 2014;






Column 4 Side(s)	Both	Both	Both	Both	Both	Both
Column 3 <u>Location To</u>	McCraney Street East	Wyandotte Drive	Arbourview Drive	Its Northerly Limits	Tracina Drive	Its Northerly Limits
Column 2 Location From	Sixth Line	Bridge Road	Stillmeadow Road (Northerly Intersection)	Bayshire Drive	Walby Drive	Patricia Drive
Column 1 <u>Highway</u>	Sewell Drive	Seymour Drive	Shady Glen Road	Shaftsbury Court	Shamrock Lane	Shanley Terrace

Page No.: 142A Schedule "6"

1993 -106 | 1993-116 | 1993-123 | 1993-214 | 1994-116 | 1994-201 | 1995-136 | 1995-331 | 1996-58 | 1997-106 | 1998-164 | 1998-132 | 1999-136 | 2000-160 | 2000-160 | 2000-160 | 2000 | 2000 | 2000-160 | 2000 | 2000 | 2000 | 2000 | 2000 | 2000 | 2000 | 2000 | 2000 | 2000 | 2000 | 2000 | 2000 | 2000 | 2000 | 2000 | 2000 | 2000 | 2000 | 2000 | 2000 | 2000 | 2000 | 2000 | 2000 | 2000 | 2000 | 2000 | 2000 | 2000 | 2000 | 2000 | 2000 | 2000 | 2000 | 2000 | 2000 | 2000 | 2000 | 2000 | 2000 | 2000 | 2000 | 2000 | 2000 | 2000 | 2000 | 2000 | 2000 | 2000 | 2000 | 2000 | 2000 | 2000 | 2000 | 2000 | 2000 | 2000 | 2000 | 2000 | 2000 | 2000 | 2000 | 2000 | 2000 | 2000 | 2000 | 2000 | 2000 | 2000 | 2000 | 2000 | 2000 | 2000 | 2000 | 2000 | 2000 | 2000 | 2000 | 2000 | 2000 | 2000 | 2000 | 2000 | 2000 | 2000 | 2000 | 2000 | 2000 | 2000 | 2000 | 2000 | 2000 | 2000 | 2000 | 2000 | 2000 | 2000 | 2000 | 2000 | 2000 | 2000 | 2000 | 2000 | 2000 | 2000 | 2000 | 2000 | 2000 | 2000 | 2000 | 2000 | 2000 | 2000 | 2000 | 2000 | 2000 | 2000 | 2000 | 2000 | 2000 | 2000 | 2000 | 2000 | 2000 | 2000 | 2000 | 2000 | 2000 | 2000 | 2000 | 2000 | 2000 | 2000 | 2000 | 2000 | 2000 | 2000 | 2000 | 2000 | 2000 | 2000 | 2000 | 2000 | 2000 | 2000 | 2000 | 2000 | 2000 | 2000 | 2000 | 2000 | 2000 | 2000 | 2000 | 2000 | 2000 | 2000 | 2000 | 2000 | 2000 | 2000 | 2000 | 2000 | 2000 | 2000 | 2000 | 2000 | 2000 | 2000 | 2000 | 2000 | 2000 | 2000 | 2000 | 2000 | 2000 | 2000 | 2000 | 2000 | 2000 | 2000 | 2000 | 2000 | 2000 | 2000 | 2000 | 2000 | 2000 | 2000 | 2000 | 2000 | 2000 | 2000 | 2000 | 2000 | 2000 | 2000 | 2000 | 2000 | 2000 | 2000 | 2000 | 2000 | 2000 | 2000 | 2000 | 2000 | 2000 | 2000 | 2000 | 2000 | 2000 | 2000 | 2000 | 2000 | 2000 | 2000 | 2000 | 2000 | 2000 | 2000 | 2000 | 2000 | 2000 | 2000 | 2000 | 2000 | 2000 | 2000 | 2000 | 2000 | 2000 | 2000 | 2000 | 2000 | 2000 | 2000 | 2000 | 2000 | 2000 | 2000 | 2000 | 2000 | 2000 | 2000 | 2000 | 2000 | 2000 | 2000 | 2000 | 2000 | 2000 | 2000 | 2000 | 2000 | 2000 | 2000 | 2000 | 2000 | 2000 | 2000 | 2000 | 2000

Amended by By-law: 1985-201; 1985-208; 1987-100; 1988-56; 1989-219; 1989-201; 1980-201; 1980-224; 1991-225






Column 1 Highway	Column 2 <u>Location From</u>	Column 3 Location To	Column 4 Side(s)
St. Ann's Court	Its Easterly Limits	East Street	Both
St. Augustine Drive	Elmwood Drive	Speers Road	Both
St. Dominic Crescent	Sussex Street	Ventura Drive	Both
Stafford Drive	Sandbrook Road	Warwick Avenue	Both
Stalybridge Drive	Colonel William Parkway	Its Westerly Limits	Both
Stanfield Drive	Rebecca Street	Bridge Road	Both
Stanbury Road	Secord Avenue	Its Westerly Limits	Both
Stationmaster Lane	Mayors Manor	Shipwright Road	Both
Stedford Road	Stevenson Road	Burloak Road	Both
Stefi Trail	Howell Road	New Wood Drive	Both
Stephans Crescent	Wildwood Drive	Fourth Line	Both

Page No.: 144 Schedule "6" Amended by By-law; 1985-201; 1986-700; 1988-66; 1989-84; 1989-219; 1990-201; 1990-201; 1991-426; 1991-426; 1991-226; 1991-226; 1991-270; 1992-84; 1993-166; 1993-166; 1993-96; 1993-166; 1

1993-116 ; 1993-212 ; 1993-214 ; 1994-115 ; 1995-136 ; 1995-231 ; 1996-58 ; 1997-106 ; 1998-164 ; 1999-162 ; 1999-261 ; 2000-650 ; 2000-540 ; 2014-203 ; 2014-023 ; 2





Column 1 Highway	Column 2 Location From	Column 3 <u>Location To</u>	Column 4 Side(s)
Sunset Drive	Hixon Street	Bridge Road	Both
Superior Court	Its Easterly Limits	Burloak Drive	Both
Surrey Drive	Its Southerly Limits	Rebecca Street	Both
Susquehanna Court	Over Its Entire Length		Both
Sussex Street	Rebecca Street	Ventura Drive	Both
Swann Drive	Seabrook Drive	Saxon Road	Both
Swansea Drive	Honeyvale Road	Mississaga Street	Both
Sybella Drive	Rebecca Street	Its Southerly Limits	Both
Sycamore Street	Jonathan Drive	Its Easterly Limits	Both


Amended by By-law: 1985-201; 1986-78 ; 1987-100; 1988-56 ; 1988-54 ; 1989-218; 1990-201; 1990-224; 1991-225; 1991-225; 1991-226; 1991-270; 1992-99; 1992-184; 1991; 1992-184; 1991; 1992-184; 1992-1

Page No.: 145 Schedule "6"

1993 -106 | 1993-116 | 1993-123 | 1993-214 | 1934-115 | 1994-201 | 1996-301 | 1996-86 | 1997-106 | 1998-164 | 1999-132 | 1998-261 | 2000-0561 | 2000-0561 | 2000-0562 | 2000-0562 | 2000-0562 | 2000-0562 | 2000-0562 | 2000-0562 | 2000-0562 | 2000-0562 | 2000-0562 | 2000-0562 | 2000-0562 | 2000-0562 | 2000-0562 | 2000-0562 | 2000-0562 | 2000-0562 | 2000-0562 | 2000-0562 | 2000-0562 | 2000-0562 | 2000-0562 | 2000-0562 | 2000-0562 | 2000-0562 | 2000-0562 | 2000-0562 | 2000-0562 | 2000-0562 | 2000-0562 | 2000-0562 | 2000-0562 | 2000-0562 | 2000-0562 | 2000-0562 | 2000-0562 | 2000-0562 | 2000-0562 | 2000-0562 | 2000-0562 | 2000-0562 | 2000-0562 | 2000-0562 | 2000-0562 | 2000-0562 | 2000-0562 | 2000-0562 | 2000-0562 | 2000-0562 | 2000-0562 | 2000-0562 | 2000-0562 | 2000-0562 | 2000-0562 | 2000-0562 | 2000-0562 | 2000-0562 | 2000-0562 | 2000-0562 | 2000-0562 | 2000-0562 | 2000-0562 | 2000-0562 | 2000-0562 | 2000-0562 | 2000-0562 | 2000-0562 | 2000-0562 | 2000-0562 | 2000-0562 | 2000-0562 | 2000-0562 | 2000-0562 | 2000-0562 | 2000-0562 | 2000-0562 | 2000-0562 | 2000-0562 | 2000-0562 | 2000-0562 | 2000-0562 | 2000-0562 | 2000-0562 | 2000-0562 | 2000-0562 | 2000-0562 | 2000-0562 | 2000-0562 | 2000-0562 | 2000-0562 | 2000-0562 | 2000-0562 | 2000-0562 | 2000-0562 | 2000-0562 | 2000-0562 | 2000-0562 | 2000-0562 | 2000-0562 | 2000-0562 | 2000-0562 | 2000-0562 | 2000-0562 | 2000-0562 | 2000-0562 | 2000-0562 | 2000-0562 | 2000-0562 | 2000-0562 | 2000-0562 | 2000-0562 | 2000-0562 | 2000-0562 | 2000-0562 | 2000-0562 | 2000-0562 | 2000-0562 | 2000-0562 | 2000-0562 | 2000-0562 | 2000-0562 | 2000-0562 | 2000-0562 | 2000-0562 | 2000-0562 | 2000-0562 | 2000-0562 | 2000-0562 | 2000-0562 | 2000-0562 | 2000-0562 | 2000-0562 | 2000-0562 | 2000-0562 | 2000-0562 | 2000-0562 | 2000-0562 | 2000-0562 | 2000-0562 | 2000-0562 | 2000-0562 | 2000-0562 | 2000-0562 | 2000-0562 | 2000-0562 | 2000-0562 | 2000-0562 | 2000-0562 | 2000-0562 | 2000-0562 | 2000-0562 | 2000-0562 | 2000-0562 | 2000-0562 | 2000-0562 | 2000-0562 | 2000-0562 | 2000-0562 | 2000-0

2010-172; 2014-023; 2014-121; Dec. 2010; Mar 2014; Dec 2014;

Page 38






Column 1 Highway	Column 2 <u>Location From</u>	Column 3 <u>Location To</u>	Column 4 Side(s)
Talbot Drive	Walby Drive	Shamrock Lane	Both
Tanglewood Court	Spring Garden Road	Its Easterly Limits	Both
Tamarack Circle	Its Southerly Limits	Pinegrove Road	Both
Tanner Court	Postmaster drive	Its Northerly Limits	Both
Tansley Drive	Valley Drive	Tennyson Drive	Both
Taplow Crescent	Pinegrove Road	Lees Lane	Both
Taunton Road	Glenashton Drive	Oak Park Boulevard	Both
Tavistock Square	Lakeshore Road West	Its Northerly Limits	Both

Page No.: 145A Schedule "6"

1993 -106 | 1993-116 | 1993-121 | 1994-116 | 1994-116 | 1994-136 | 1995-136 | 1995-231 | 1995-58 | 1997-106 | 1998-164 | 1999-132 | 1999-261 | 2000-050; 2000-160 | 2007-046 | 2014-058; 2014-058 | 2014-058; 2014-058 | 2014-058 | 2014-058 | 2014-058 | 2014-058 | 2014-058 | 2014-058 | 2014-058 | 2014-058 | 2014-058 | 2014-058 | 2014-058 | 2014-058 | 2014-058 | 2014-058 | 2014-058 | 2014-058 | 2014-058 | 2014-058 | 2014-058 | 2014-058 | 2014-058 | 2014-058 | 2014-058 | 2014-058 | 2014-058 | 2014-058 | 2014-058 | 2014-058 | 2014-058 | 2014-058 | 2014-058 | 2014-058 | 2014-058 | 2014-058 | 2014-058 | 2014-058 | 2014-058 | 2014-058 | 2014-058 | 2014-058 | 2014-058 | 2014-058 | 2014-058 | 2014-058 | 2014-058 | 2014-058 | 2014-058 | 2014-058 | 2014-058 | 2014-058 | 2014-058 | 2014-058 | 2014-058 | 2014-058 | 2014-058 | 2014-058 | 2014-058 | 2014-058 | 2014-058 | 2014-058 | 2014-058 | 2014-058 | 2014-058 | 2014-058 | 2014-058 | 2014-058 | 2014-058 | 2014-058 | 2014-058 | 2014-058 | 2014-058 | 2014-058 | 2014-058 | 2014-058 | 2014-058 | 2014-058 | 2014-058 | 2014-058 | 2014-058 | 2014-058 | 2014-058 | 2014-058 | 2014-058 | 2014-058 | 2014-058 | 2014-058 | 2014-058 | 2014-058 | 2014-058 | 2014-058 | 2014-058 | 2014-058 | 2014-058 | 2014-058 | 2014-058 | 2014-058 | 2014-058 | 2014-058 | 2014-058 | 2014-058 | 2014-058 | 2014-058 | 2014-058 | 2014-058 | 2014-058 | 2014-058 | 2014-058 | 2014-058 | 2014-058 | 2014-058 | 2014-058 | 2014-058 | 2014-058 | 2014-058 | 2014-058 | 2014-058 | 2014-058 | 2014-058 | 2014-058 | 2014-058 | 2014-058 | 2014-058 | 2014-058 | 2014-058 | 2014-058 | 2014-058 | 2014-058 | 2014-058 | 2014-058 | 2014-058 | 2014-058 | 2014-058 | 2014-058 | 2014-058 | 2014-058 | 2014-058 | 2014-058 | 2014-058 | 2014-058 | 2014-058 | 2014-058 | 2014-058 | 2014-058 | 2014-058 | 2014-058 | 2014-058 | 2014-058 | 2014-058 | 2014-058 | 2014-058 | 2014-058 | 2014-058 | 2014-058 | 2014-058 | 2014-058 | 2014-058 | 2014-058 | 2014-058 | 2014-058 | 2014-058 | 2014-058 | 2014-058 | 2014-058 | 2014-058 | 2014-058 | 2014-058 | 201 Amended by By-law: 1985-201; 1986-78; 1987-100; 1988-56; 1988-54; 1980-28; 1990-201; 1990-224; 1991-225; 1





Column 1 Highway	Colu Loca	Column 2 <u>Location From</u>	Column 3 <u>Location To</u>	Column 4 Side(s)
Tawny Crescent		Creek Path Avenue	Creek Path Avenue	Both
Teak Crescent		Rosewood Lane	Rosewood Lane	Both
Tecumseh Crescent		Mississaga Street	Chalmers Street	Both
Tennyson Drive		Vickery Drive	Bridge Road	Both
Tesla Court		Over Its Entire Length		Both
The Canadian Road		Royal Windsor Drive	Its Easterly Limits	Both
The Greenery	Sixth	Sixth Line	Munn's Avenue East	Both
The Links Drive		Fairway Hills Boulevard	Its Northerly Limits	Both
The Promenade		Chester Street	Munn's Avenue East	Both

Page No.: 145B Schedule "6" Amended by By-law: 1985-201; 1986-78; 1987-100; 1988-68; 1988-68; 1988-84; 1989-219; 1990-28; 1990-224; 1991-425; 1991-425; 1991-226; 1991-270; 1992-99; 1992-184; Scheduled by By-law: 1985; April 1986; March 1987; Feb. 1988; May 1982; Sept. 1989; 1980; Sept. 1990; Dot. 1990; Sept. 1991; May 1982; Aug. 1992; Aug. 1993-123; 1993-136; 19






Column 1 Highway	Column 2 <u>Location From</u>	Column 3 <u>Location To</u>	Column 4 Side(s)
Thorncrest Crescent	Oakhaven Drive	Oakhaven Drive	Both
Thornhill Drive	Secord Avenue	Sherin Drive	Both
Thornlea Drive	Salvator Boulevard	Salmon Road (Westerly Intersection)	Both
Thruxton Drive	Hatfield Drive	Kestell Boulevard	Both
Tilcroft Gate	Fairmeadow Trail	Greenridge Circle	Both
Tilford Road	West Lynn Road	Its Southerly Limits	Both
Timber Lane	Lake Ontario	Seneca Drive	Both

Amended by By-law: 1985-201; 1986-78 ; 1987-100; 1988-56 ; 1988-54 ; 1989-719; 1990-201; 1990-224; 1991-225; 1991-225; 1991-270; 1991-270; 1992-99; 1992-184; July 1985; April 1986; March 1987; Feb. 1988; May 1989; Sept. 1990; Sept. 19

Page No.: 145D Schedule "6"

1993 -106 (1993-116 (1993-12) (1993-214 (1994-115) (1994-201) (1995-136) (1995-31 (1996-68 (1997-106) (1998-164) (1999-132 (1995-214) (2000-056) (2000-180) (2002-042) (2001-1893) (2002-056) (2002-1893) (2002-056) (2002-0






Column 1 <u>Highway</u>	Column 2 <u>Location From</u>	Column 3 <u>Location To</u>	Column 4 Side(s)
Ulman Road	Speyside Drive	Riverview Street	Both
Ulric Crescent	Pinegrove Road	Pinegrove Road	Both
Ulster Drive	Solingate Drive	Its South-Westerly Limits	Both
Urwin Crescent	Wyndotte Drive	Bridge Road	Both
Underwood Crescent	Bridge Road	Bridge Road	Both
Union Street	First Street	Second Street	Both
Unsworth Avenue	Weldon Avenue	Fourth Line	Both


Page No.: 146C Schedule "6" Amended by By-law: 1985-201; 1986-78; 1987-100; 1988-56; 1989-264; 1989-78; 1980-201; 1980-224; 1991-225; 1991-225; 1991-225; 1991-270; 1992-59; 1992-184; July 1985; April 1986; March 1987; Feb. 1988; May 1989; Sept. 1989; Feb. 1990; Cct. 1990; Feb. 1991; Aug. 1991; Nov. 1991; May 1992; Aug. 1992

1983 -106 | 1993-112 | 1993-124 | 1934-115 | 1994-201 | 1995-136 | 1995-231 | 1995-58 | 1997-106 | 1998-164 | 1998-132 | 1999-261 | 2000-050 | 2000-180 | 2002-042 | 2014-058 | 2014-121 | 2014-058 | 2014-058 | 2014-058 | 2014-058 | 2014-058 | 2014-058 | 2014-058 | 2014-058 | 2014-058 | 2014-058 | 2014-058 | 2014-058 | 2014-058 | 2014-058 | 2014-058 | 2014-058 | 2014-058 | 2014-058 | 2014-058 | 2014-058 | 2014-058 | 2014-058 | 2014-058 | 2014-058 | 2014-058 | 2014-058 | 2014-058 | 2014-058 | 2014-058 | 2014-058 | 2014-058 | 2014-058 | 2014-058 | 2014-058 | 2014-058 | 2014-058 | 2014-058 | 2014-058 | 2014-058 | 2014-058 | 2014-058 | 2014-058 | 2014-058 | 2014-058 | 2014-058 | 2014-058 | 2014-058 | 2014-058 | 2014-058 | 2014-058 | 2014-058 | 2014-058 | 2014-058 | 2014-058 | 2014-058 | 2014-058 | 2014-058 | 2014-058 | 2014-058 | 2014-058 | 2014-058 | 2014-058 | 2014-058 | 2014-058 | 2014-058 | 2014-058 | 2014-058 | 2014-058 | 2014-058 | 2014-058 | 2014-058 | 2014-058 | 2014-058 | 2014-058 | 2014-058 | 2014-058 | 2014-058 | 2014-058 | 2014-058 | 2014-058 | 2014-058 | 2014-058 | 2014-058 | 2014-058 | 2014-058 | 2014-058 | 2014-058 | 2014-058 | 2014-058 | 2014-058 | 2014-058 | 2014-058 | 2014-058 | 2014-058 | 2014-058 | 2014-058 | 2014-058 | 2014-058 | 2014-058 | 2014-058 | 2014-058 | 2014-058 | 2014-058 | 2014-058 | 2014-058 | 2014-058 | 2014-058 | 2014-058 | 2014-058 | 2014-058 | 2014-058 | 2014-058 | 2014-058 | 2014-058 | 2014-058 | 2014-058 | 2014-058 | 2014-058 | 2014-058 | 2014-058 | 2014-058 | 2014-058 | 2014-058 | 2014-058 | 2014-058 | 2014-058 | 2014-058 | 2014-058 | 2014-058 | 2014-058 | 2014-058 | 2014-058 | 2014-058 | 2014-058 | 2014-058 | 2014-058 | 2014-058 | 2014-058 | 2014-058 | 2014-058 | 2014-058 | 2014-058 | 2014-058 | 2014-058 | 2014-058 | 2014-058 | 2014-058 | 2014-058 | 2014-058 | 2014-058 | 2014-058 | 2014-058 | 2014-058 | 2014-058 | 2014-058 | 2014-058 | 2014-058 | 2014-058 | 2014-058 | 2014-058 | 2014-058 | 2014-058 | 2014-058 | 2014-058 | 2014-058 | 2014-058 | 2014-058 | 2014-058 | 2014-058 |





Page No.: 147A Schedule "6" 1993 -106 (1993-116 (1993-112) (1993-124 (1994-116) (1994-136) (1995-136) (1995-231) (1995-231) (1995-136) (1995-136) (1993-140) (1993) Amended by By-law: 1985-201; 1986-78; 1987-100; 1988-56; 1989-261; 1980-28; 1990-201; 1990-221; 1991-225;





Column 4 <u>Side(s)</u>	Both	Both	Both	Both	Both	Both	Both
Column 3 <u>Location To</u>	Third Line	Bridge Road	Sandlewood Drive		Westminster Drive	Its North-Westerly Limits	Westoak Trails Boulevard
Column 2 <u>Location From</u>	Walby Drive	Sussex Street	Tennyson Drive	Over Its Entire Length	Westminster Drive	Valhalla Court	Golden Orchard Trail
Column 1 <u>Highway</u>	Venetia Drive	Ventura Drive	Vickery Drive	Victoria Street	Viewbank Crescent	Viewmount Road	Village Squire Lane

Page No.: 147B Schedule "6"

1993 -106 | 1993-116 | 1993-126 | 1994-216 | 1994-116 | 1994-136 | 1995-231 | 1995-231 | 1995-28 | 1997-106 | 1998-164 | 1998-164 | 1999-261 | 2000-050 | 2002-042 | 2007-180 | 2007-042 | 2007-106 | 1993 | 2007-180 | 2007-042 | 2007-042 | 2007-042 | 2007-042 | 2007-042 | 2007-042 | 2007-042 | 2007-042 | 2007-042 | 2007-042 | 2007-042 | 2007-042 | 2007-042 | 2007-042 | 2007-042 | 2007-042 | 2007-042 | 2007-042 | 2007-042 | 2007-042 | 2007-042 | 2007-042 | 2007-042 | 2007-042 | 2007-042 | 2007-042 | 2007-042 | 2007-042 | 2007-042 | 2007-042 | 2007-042 | 2007-042 | 2007-042 | 2007-042 | 2007-042 | 2007-042 | 2007-042 | 2007-042 | 2007-042 | 2007-042 | 2007-042 | 2007-042 | 2007-042 | 2007-042 | 2007-042 | 2007-042 | 2007-042 | 2007-042 | 2007-042 | 2007-042 | 2007-042 | 2007-042 | 2007-042 | 2007-042 | 2007-042 | 2007-042 | 2007-042 | 2007-042 | 2007-042 | 2007-042 | 2007-042 | 2007-042 | 2007-042 | 2007-042 | 2007-042 | 2007-042 | 2007-042 | 2007-042 | 2007-042 | 2007-042 | 2007-042 | 2007-042 | 2007-042 | 2007-042 | 2007-042 | 2007-042 | 2007-042 | 2007-042 | 2007-042 | 2007-042 | 2007-042 | 2007-042 | 2007-042 | 2007-042 | 2007-042 | 2007-042 | 2007-042 | 2007-042 | 2007-042 | 2007-042 | 2007-042 | 2007-042 | 2007-042 | 2007-042 | 2007-042 | 2007-042 | 2007-042 | 2007-042 | 2007-042 | 2007-042 | 2007-042 | 2007-042 | 2007-042 | 2007-042 | 2007-042 | 2007-042 | 2007-042 | 2007-042 | 2007-042 | 2007-042 | 2007-042 | 2007-042 | 2007-042 | 2007-042 | 2007-042 | 2007-042 | 2007-042 | 2007-042 | 2007-042 | 2007-042 | 2007-042 | 2007-042 | 2007-042 | 2007-042 | 2007-042 | 2007-042 | 2007-042 | 2007-042 | 2007-042 | 2007-042 | 2007-042 | 2007-042 | 2007-042 | 2007-042 | 2007-042 | 2007-042 | 2007-042 | 2007-042 | 2007-042 | 2007-042 | 2007-042 | 2007-042 | 2007-042 | 2007-042 | 2007-042 | 2007-042 | 2007-042 | 2007-042 | 2007-042 | 2007-042 | 2007-042 | 2007-042 | 2007-042 | 2007-042 | 2007-042 | 2007-042 | 2007-042 | 2007-042 | 2007-042 | 2007-042 | 2007-042 | 2007-042 | 2007-042 | 2007-042 | 2007-042 | 2007-042 | 2007 Amended by By-law: 1985-201; 1986-78 ; 1987-100; 1988-56; 1989-219; 1990-28; 1990-201; 1990-224; 1991-225;






Column 1 Highway	Column 2 <u>Location From</u>	Column 3 <u>Location To</u>	Column 4 Side(s)
Wallace Park Lane	Reynolds Street	Allan Street	Both
Walton Street	Morden Road	Weighton Drive	Both
Wanetta Drive	Weybourne Road	Rebecca Street	Both
Warbler Road	Hummingbird Way	Third Line	Both
Ward Court	Riverview Street	Its Southerly Limits	Both
Warland Road	Westminster Drive	Tracina Drive	Both
Warminster Drive	Rebecca Street	Pinegrove Road	Both
Warner Drive	Waldie Road	Stevenson Road	Both
Warren Drive	Cavendish Court	Maple Grove Drive	Both
Warwick Avenue	Sandbrook Road	Pinegrove Road	Both

Page No.: 148 Schedule "6" Amended by By-law: 1985-201; 1986-78 : 1987-100; 1988-66; 1989-219; 1980-201; 1990-201; 1990-224; 1991-225

1993 -106 | 1993-116 | 1993-123 | 1993-214 | 1994-116 | 1994-201 | 1995-136 | 1995-231 | 1995-58 | 1997-106 | 1998-164 | 1998-164 | 1999-261 | 2000-050; 2000-180; 2002-042 | 2014-100; 2014-121 |
June 1993 | July 1993 | Aug. 1993 | Dec. 1993 | Aug. 1994 | Aug. 1995 | Dec. 1995 | Aug. 1995 | Aug

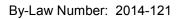




Column 1 Highway	Column 2 Location From	Column 3 <u>Location To</u>	Column 4 Side(s)
Willowdown Road	Hixon Street	Tracina Drive	Both
Willowbrook Drive	Rebecca Street	Its Westerly Limits	Both
Willowridge Court	Lakeshore Road West	Its Northerly Limits	Both
Willow Terrace	Windrush Drive	Its Westerly Limits	Both
Will Scarlett Drive	Prince John Circle (Southerly Intersection)	Sherwood Heights Drive	Both
Wilmot Crescent	Stevenson Road	Stevenson Road	Both
Wilson Street	Walker Street	Bond Street	Both

Page No.: 149C Schedule "6" Amended by By-law: 1985-201; 1986-78 ; 1987-100; 1988-56 ; 1985-54 ; 1899-28 ; 1990-201; 1990-224; 1991-225; 1991-22

1993 -106 | 1993-116 | 1993-123 | 1993-214 | 1994-115 | 1994-101 | 1995-131 | 1995-231 | 1995-58 | 1997-106 | 1998-132 | 1999-132 | 1999-281 | 2000-042 | 2001-180 | 2002-042 | 2014-121 | 2014-121 | 2014-121 | 2014-121 | 2014-121 | 2014-121 | 2014-121 | 2014-121 | 2014-121 | 2014-121 | 2014-121 | 2014-121 | 2014-121 | 2014-121 | 2014-121 | 2014-121 | 2014-121 | 2014-121 | 2014-121 | 2014-121 | 2014-121 | 2014-121 | 2014-121 | 2014-121 | 2014-121 | 2014-121 | 2014-121 | 2014-121 | 2014-121 | 2014-121 | 2014-121 | 2014-121 | 2014-121 | 2014-121 | 2014-121 | 2014-121 | 2014-121 | 2014-121 | 2014-121 | 2014-121 | 2014-121 | 2014-121 | 2014-121 | 2014-121 | 2014-121 | 2014-121 | 2014-121 | 2014-121 | 2014-121 | 2014-121 | 2014-121 | 2014-121 | 2014-121 | 2014-121 | 2014-121 | 2014-121 | 2014-121 | 2014-121 | 2014-121 | 2014-121 | 2014-121 | 2014-121 | 2014-121 | 2014-121 | 2014-121 | 2014-121 | 2014-121 | 2014-121 | 2014-121 | 2014-121 | 2014-121 | 2014-121 | 2014-121 | 2014-121 | 2014-121 | 2014-121 | 2014-121 | 2014-121 | 2014-121 | 2014-121 | 2014-121 | 2014-121 | 2014-121 | 2014-121 | 2014-121 | 2014-121 | 2014-121 | 2014-121 | 2014-121 | 2014-121 | 2014-121 | 2014-121 | 2014-121 | 2014-121 | 2014-121 | 2014-121 | 2014-121 | 2014-121 | 2014-121 | 2014-121 | 2014-121 | 2014-121 | 2014-121 | 2014-121 | 2014-121 | 2014-121 | 2014-121 | 2014-121 | 2014-121 | 2014-121 | 2014-121 | 2014-121 | 2014-121 | 2014-121 | 2014-121 | 2014-121 | 2014-121 | 2014-121 | 2014-121 | 2014-121 | 2014-121 | 2014-121 | 2014-121 | 2014-121 | 2014-121 | 2014-121 | 2014-121 | 2014-121 | 2014-121 | 2014-121 | 2014-121 | 2014-121 | 2014-121 | 2014-121 | 2014-121 | 2014-121 | 2014-121 | 2014-121 | 2014-121 | 2014-121 | 2014-121 | 2014-121 | 2014-121 | 2014-121 | 2014-121 | 2014-121 | 2014-121 | 2014-121 | 2014-121 | 2014-121 | 2014-121 | 2014-121 | 2014-121 | 2014-121 | 2014-121 | 2014-121 | 2014-121 | 2014-121 | 2014-121 | 2014-121 | 2014-121 | 2014-121 | 2014-121 | 2014-121 | 2014-121 | 2014-121 | 2014-121 | 2014-121 | 2014-121 | 2014-121 |






Column 1 Highwav_	Column 2 Location From	Column 3 Location To	Column 4 Side(s)
Windsor Gate	Worthington Drive	Lakeshore Road West	Both
Wingrove Crescent	Lees Lane	Lees Lane	Both
Winston Road	Maplehurst Avenue	Bridge Road	Both
Winston Park Drive	Upper Middle Road East	Dundas Street East	Both
Winterbourne Drive	Kingsway Drive	Clearview Drive	Both
Withnell Crescent	Sunset Drive	Sunset Drive	Both
Woburn Crescent	Trevor Drive	Trevor Drive	Both
Wolfdale Avenue	Its South-Easterly Limits	Lakeshore Road West	Both
Wolsey Crescent	Taplow Crescent	Pinegrove Road	Both

Page No.: 150 Schedule "6" Amended by By-law: 1985-201; 1985-201; 1985-760; 1987-700; 1988-56; 1989-249; 1989-201; 1980-221; 1990-221; 1991-225; 1991-225; 1991-225; 1991-225; 1991-225; 1991-225; 1991-225; 1991-225; 1991-220; 1992-49; 199


1993-106 (1993-116 (1993-123 (1994-214 (1994-116 (1994-136) (1995-136) (1995-231 (1995-28 (1997-106 (1998-164 (1998-132 (1999-28) (2000-60) 2002-146 (2000 (1993-132)





	Column 1 Highway_	Column 2 <u>Location From</u>	Column 3 <u>Location To</u>	Column 4 Side(s)
3	Wood Place	Over Its Entire Length		Both
3	Woodale Avenue	Jeanette Drive	Pineland Avenue	Both
5	Woodcrest Drive	Postmaster Drive	Mariposa Road	Both
5	Wooden Hill Circle	Over Its Entire Length		Both
>	Woodfield Road	Neyagawa Boulevard	Its Northerly Limits	Both
>	Woodbriar Court	Postmaster Drive	Its Southerly Limits	Both
>	Woodgate Drive	Postmaster Drive	Postmaster Drive	Both
>	Woodgrove Place	Springwood Crescent	Its Westerly Limits	Both
5	Woodhaven Park Drive	Lakeshore Road West	Sedgewick Crescent	Both
5	Woodland Drive	Maple Grove Drive	Pinehurst Drive	Both
3	Woodmont Crescent	Mariposa Road	Mariposa Road	Both

Page No.: 150A Schedule "6" Amended by By-law: 1985-201; 1986-78; 1987-100; 1988-56; 1989-28; 1989-219; 1990-28; 1990-221; 1991-225; 1






Column 1 <u>Highway</u>	Column 2 <u>Location From</u>	Column 3 <u>Location To</u>	Column 4 Side(s)
Woodridge Way	Eighth Line	Ravineview Way	Both
Woodside Drive	Sedgewick Crescent	Rebecca Street	Both
Woodview Drive	Abbeywood Drive	Fairmeadow Trail	Both
Woody Road	Speers Road	Its Northerly Limits	Both
Worth Place	Yale Crescent	Its Easterly Limits	Both
Worthington Drive	Marine Drive	Sarah Lane	Both
Wren Avenue	Valley Drive	Sherin Drive	Both
Wuthering Heights Way	Richview Boulevard	Colonel William Parkway	Both
Wyandotte Drive	Bridge Road	Bridge Road	Both

Page No.: 150B Schedule "6" Amended by By-law: 1985-201; 1985-201; 1986-760; 1988-56; 1989-219; 1989-201; 1980-201; 1980-224; 1991-225

1993 -106 | 1993-116 | 1993-212 | 1994-216 | 1994-115 | 1994-115 | 1994-115 | 1995-136 | 1997-106 | 1997-106 | 1998-164 | 1998-132 | 1999-214 | 1999-132 | 1999-132 | 1999-132 | 1999-132 | 1999-132 | 1999-132 | 1999-132 | 1999-132 | 1999-132 | 1999-132 | 1999-132 | 1999-132 | 1999-132 | 1999-132 | 1999-132 | 1999-132 | 1999-132 | 1999-132 | 1999-132 | 1999-132 | 1999-132 | 1999-132 | 1999-132 | 1999-132 | 1999-132 | 1999-132 | 1999-132 | 1999-132 | 1999-132 | 1999-132 | 1999-132 | 1999-132 | 1999-132 | 1999-132 | 1999-132 | 1999-132 | 1999-132 | 1999-132 | 1999-132 | 1999-132 | 1999-132 | 1999-132 | 1999-132 | 1999-132 | 1999-132 | 1999-132 | 1999-132 | 1999-132 | 1999-132 | 1999-132 | 1999-132 | 1999-132 | 1999-132 | 1999-132 | 1999-132 | 1999-132 | 1999-132 | 1999-132 | 1999-132 | 1999-132 | 1999-132 | 1999-132 | 1999-132 | 1999-132 | 1999-132 | 1999-132 | 1999-132 | 1999-132 | 1999-132 | 1999-132 | 1999-132 | 1999-132 | 1999-132 | 1999-132 | 1999-132 | 1999-132 | 1999-132 | 1999-132 | 1999-132 | 1999-132 | 1999-132 | 1999-132 | 1999-132 | 1999-132 | 1999-132 | 1999-132 | 1999-132 | 1999-132 | 1999-132 | 1999-132 | 1999-132 | 1999-132 | 1999-132 | 1999-132 | 1999-132 | 1999-132 | 1999-132 | 1999-132 | 1999-132 | 1999-132 | 1999-132 | 1999-132 | 1999-132 | 1999-132 | 1999-132 | 1999-132 | 1999-132 | 1999-132 | 1999-132 | 1999-132 | 1999-132 | 1999-132 | 1999-132 | 1999-132 | 1999-132 | 1999-132 | 1999-132 | 1999-132 | 1999-132 | 1999-132 | 1999-132 | 1999-132 | 1999-132 | 1999-132 | 1999-132 | 1999-132 | 1999-132 | 1999-132 | 1999-132 | 1999-132 | 1999-132 | 1999-132 | 1999-132 | 1999-132 | 1999-132 | 1999-132 | 1999-132 | 1999-132 | 1999-132 | 1999-132 | 1999-132 | 1999-132 | 1999-132 | 1999-132 | 1999-132 | 1999-132 | 1999-132 | 1999-132 | 1999-132 | 1999-132 | 1999-132 | 1999-132 | 1999-132 | 1999-132 | 1999-132 | 1999-132 | 1999-132 | 1999-132 | 1999-132 | 1999-132 | 1999-132 | 1999-132 | 1999-132 | 1999-132 | 1999-132 | 1999-132 | 1999-132 | 1999-132 | 1999-132 | 1999-132 | 1999-132 | 1999-132 | 1999-132 |

Aug. 2010; Dec 2014;

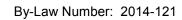




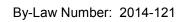
Page No.: 150C Schedule "6"

Amended by By-law: 1985-201; 1986-78; 1987-100; 1988-56; 1989-219; 1990-28; 1990-201; 1990-221; 1991-225;

1993 -106 ; 1993-176 ; 1993-123 ; 1993-214 ; 1984-115 ; 1994-201 ; 1995-138 ; 1995-231 ; 1996-58 ; 1997-106 ; 1998-142 ; 1999-132 ; 1999-281 ; 2000-160 ; 2002-042 ; 2014-121; 2014-121; 2014-1993 ; Aug. 1993 ; Aug. 1993 ; Aug. 1993 ; Aug. 1993 ; Aug. 1995 ; Aug. 1995 ; Aug. 1995 ; Aug. 1998 ; A



			SCHEDULE "8" SECTION 5 (11) LOADING ZONES - SIGNS ON DISPLAY	<u>I DISPLAY</u>		Page No.: 155
Column 1 Highway	Column 2 Location From	Column 3 Location To	Column 4 Side (s)	Column 5 Time(s))	Column 6 Duration	
Church Street	A point 37 metres West of Trafalgar Road	Trafalgar Road	Southerly	Monday to Sunday inclusive 8:00 a.m. to 5:00 p.m.	15 Minutes Commercial Vehicles Only	
Church Street	A point 40 metres East of Reynolds Street	A point 47 metres East of Reynolds Street	Southerly	Monday to Sunday inclusive.	Sign stating "Truck Delivery Only".	
Florence Drive	A point 16 metres East of Kerr Street	A point 25 metres East of Kerr Street	Northerly	Monday to Sunday inclusive 8:00 a.m. to 5:00 p.m.	15 Minutes Commercial Vehicles Only	
John Street	Chisholm Street	Forsythe Street	Southerly	Monday to Sunday	Commercial Vehicles Only Loading / Unloading Zone	
Robinson Street	A point 25 metres West of George Street	George Street	Northerly	Monday to Sunday inclusive 8:00 a.m. to 5:00 p.m.	15 Minutes Commercial Vehicles Only	
Amended by By-law:						
2002-032; 2014-121;	•••					Schedule "8"





Schedule "12" - 291 -

SCHEDULE "12" SECTION 7(1) THROUGH HIGHWAYS - STOP


Column 3 Location To	Easterly side of Weighton Drive	Easterly side of Weighton Drive	Easterly side of Prince John Circle	West side of Tennyson Drive	Its Northerly Limits	Its Southerly Limits	Easterly side of Weighton Drive
<u>Column 2</u> <u>Location From</u>	Westerly side of Morden	Westerly side of Morden Road	Easterly side of Prince John Circle	West side of Seaton Drive	Northerly side of Hixon Street	Southerly side of Hixon Street	Westerly side of Morden Road
Column 1 Highway	Wade Street	Wadsworth Street	Wakehurst Crescent	Wakely Street	Walby Drive	Walby Drive	Walton Street

Westerly side of Weybourne Road

Northerly side of Rebecca Street

Waneta Drive

2014-121; Dec 2014;





SCHEDULE "12" SECTION 7(1) THROUGH HIGHWAYS - STOP

Column 3 Location To

Westerly side of Pinegrove Road Its Westerly Limits

Easterly side of Sandbrook Road

Easterly side of Bronte Road

Westerly side of Third Line

Water's Edge Drive Warwick Avenue

Waterstone Court

Watson Avenue Watson Avenue

Waterford Street

Westerly side of Tipperton Crescent Its Westerly Limits Northerly side of Lakeshore Road East

Southerly side of MacDonald Road Southerly side of Maple Avenue Northerly side of Lakeshore Road East

Northerly side of MacDonald Road

Northerly side of Maple Avenue

Southerly side of Cornwall Road Easterly side of Proudfoot Trail

Easterly side of Sherin Drive

Westerly side of Valley Drive

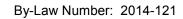
Westerly side of Fourth Line

Waubanoka Way

Waverly Avenue

Watson Avenue

Amended by By-law 1991-45; 1994-201; 2000-218; 2001-209; 2014-121; Peb. 1991; Nov. 1994; Oct. 2000; Nov. 2001; Dec 2014;





Westerly side of Wedgewood Drive Easterly side of Trelawn Avenue

> Wedgewood Drive Wedgewood Drive Wedgewood Drive

Weaver Avenue


Northerly side of Duncan Road Northerly side of Devon Road

Southerly side of Constance Drive Easterly side of West Ham Road Southerly side of Duncan Road Southerly side of Devon Road Its Westerly Limits Column 3 Location To

Westerly side of Oakhaven Drive

Weeping Willow Drive

:2001-209; 2014-121; Nov. 2001; Dec 2014; Amended by By-law






Schedule "-- 296 -

SECTION 7(1) REOUGH HIGHWAYS - STO

Column 1 Highway	Column 2 Location From	Column 3 Location To
Weighton Drive	West side of Morden Road	South side of Wildwood Drive
Weighton Drive	Northerly side of Wildwood Drive	South side of Pinegrove Road
Weir Avenue	Northerly side of Wellington Crescent	Easterly side of Wellington Crescent
Weldon Avenue	Easterly side of the Fourth Line	South side of Parkside Drive
Wellington Crescent	South side of Pinegrove Road	West side of Maplehurst Avenue
Wembley Road	Easterly side of Oakmead Boulevard	Southerly side of Glenashton Drive
Wendall Place	Southerly side of Pinegrove Road	Its Southerly Limits
Wendy Lane	Northerly side of Rebecca Street	Southerly side of Willowbrook Drive
Wentworth Street	Westerly side of Morden Road	Easterly side of Weighton Drive

Amended by By-law; 1993-123 2014-121; Aug. 1993; Dec 2014;





Page No.: 298A

Schedule "12" - 298A -

SCHEDULE "12" SECTION 7(1) (Cont'd) THROUGH HIGHWAYS - STOP

Column 3 Location To

Easterly side of Bronte Road Westerly side of Kerr Street

Westerly side of Baronwood Drive

Westoak Trails Boulevard

Westside Drive Westree Drive

Column 2 Location From

Southerly side of Sandpiper Road

Easterly side of Fourth Line Its Southerly Limits

Westerly side of Westoak Trails Boulevard

Westview Terrace

Weybourne Road Westwood Drive

Weynway Court

Northerly side of Brookstar Drive Easterly side of Felan Avenue

Southerly side of Rebecca Street


Its Northerly Limits

Its Northerly Limits

Northerly side of Rebecca Street Northerly side of Bridge Road

1998-264; 1999-132; 2000-180; 2001-209; 2008-159; 2009-016; 2014-121; Dec 1998; Aug 1999; Sept. 2000; Nov. 2001; Oct. 2008 Feb 2009; Dec 2014; Amended by By-law; 1987-100; 1988-56; 1993-123; 1995-231; 1996-58; Mar. 1987; Feb. 1988; Aug. 1993; Dec 1995; April 1996;

Page 56





SCHEDULE "12" SECTION 7(1) THROUGH HIGHWAYS - STOP

Column 3 Location To

Southerly side of Lumberman Lane Easterly side of Postmaster Drive

Westerly side of White Dove Circle Easterly side of Trafalgar Road Southerly side of Sandpiper Road

Northerly side of Westoak Trails Boulevard Easterly side of Trafalgar Road

White Oaks Boulevard

Whitecliff Way Whitecliff Way

Wheelwright Road White Dove Circle Westerly side of Stratus Drive

Easterly side of Stratus Drive

Northerly side of Lakeshore Road West

Whittington Place Wildwood Drive Wildwood Drive Wildwood Drive

Easterly side of Burton Road Easterly side of Fourth Line

Westerly side of Ashbury Road Westerly side of Morden Road

Westerly side of Burton Road


Its Northerly Limits Its Westerly Limits

Easterly side of Ashbury Road

1987-100; 1989-84; 2001-209; 2002-174; 2014-121; Mar. 1987; May 1989; Nov. 2001; Aug. 2002; Dec 2014;

Schedule "12" - 299 -

Amended by By-law;





Page No.: 302"

SCHEDULE "12" SECTION 7(1) (Cont'd) THROUGH HIGHWAYS - STOP

Column 3 Location To

Southerly side of Pilgrims Way Southerly side of Bristol Circle Northerly side of the Northerly Service Road East Southerly side of Pilgrims Way

Northerly side of Plymouth Drive Northerly side of Bristol Circle

Winston Park Drive

Winston Park Drive

Winston Park Drive Winston Park Drive

Windrush Drive

West side of Maplehurst Avenue Northerly side of Bristol Circle

Southerly side of Highway Number Five (5)

Westerly side of Clearview Drive

Southerly side of Trevor Drive Westerly side of Sunset Drive

Southerly side of Bridge Road

Southerly side of Plymouth Drive

Southerly side of Bristol Circle

Northerly side of Kingsway Drive

Winterbourne Drive

Winston Road

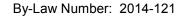
Withnell Crescent Woburn Crescent

Westerly side of Sunset Drive

Southerly side of Trevor Drive

Schedule "12" - 302 -

Amended by By-law; 1986-78; 1987-100; 1988-56; 1989-84; 1996-58; 2014-121; Apr. 1986; Mar. 1987; Feb. 1988; May 1989; April 1996; Dec 2014;





SCHEDULE "12" SECTION 7(1) THROUGH HIGHWAYS - STOP

Column 3 Location To

Southerly side of Pinegrove Road Its Easterly limits Southerly side of Lakeshore Road West Westerly side of Taplow Crescent

Wolfdale Avenue Wolsey Crescent Woodale Avenue

Wood Place

Woodbriar Court Woodcrest Drive Woodfield Road Woodgate Drive

Southerly side of Brookside Drive Its Southerly Limits Its Westerly Limits Northerly side of Jeanette Drive Westerly side of Tower Drive

Southerly side of Postmaster Drive Westerly side of Postmaster Drive

Westerly side of Neyagawa Boulevard

Easterly side of Springwood Crescent Easterly side of Postmaster Drive

Northerly side of Lakeshore Road West Easterly side of Maple Grove Drive

Woodhaven Park Drive

Woodgrove Place

Woodmont Crescent

Woodland Drive

Worthington Drive

Woodridge Way

Southerly side of Sedgewick Crescent

Easterly side of Postmaster Drive

Its Westerly limits

Southerly side of Mariposa Road

Its North-Westerly Limits

Southerly side of Mariposa Road Northerly side of Marine Drive Easterly side of Eighth Line

Southerly side of Ravineview Way


Westerly side of Sarah Lane

Southerly side of Mariposa Road

Westerly side of Pinehurst Drive

Schedule "12" - 303 -

Amended by By-law; 1987-100; 2001-209; 2014-121; Mar. 1987; Nov. 2001; Dec 2014;





SCHEDULE "12" SECTION 7(1) THROUGH HIGHWAYS - STOP

Column 3 Location To	Easterly side of Fairmeadow Trail	Its Easterly Limits	Easterly side of Sherin Drive	Northerly side of Bridge Road	Westerly side of Bridge Road	Westerly side of South Service Road West	Its Easterly Limits	Westerly side of South Service Road (Easterly Intersection)	Westerly side of Third Line	Westerly side of Dorval Drive	Westerly side of Sinclair Road	Westerly side of Kerr Street	Its Westerly limits	Southerly side of Kingsway Drive	
Column 2 Location From	Northerly side of Abbeywood Drive	Easterly side of Yale Crescent	Westerly side of Valley Drive	Northerly side of Bridge Road	Easterly side of Bronte Road	Easterly side of Burloak Drive	Easterly side of South Service Road West	Easterly side of Bronte Road	Easterly side of South Service Road (Easterly Intersecton)	Easterly side of Fourth Line	Easterly side of Dorval Drive	Easterly side of Sinclair Road	Westerly side of Lees Lane	Southerly side of Kingsway Drive	
<u>Column 1</u> <u>Highway</u>	Woodview Drive	Worth Place	Wren Avenue	Wyandotte Drive	Wyatt Street	Wyecroft Road	Wyecroft Road	Wyecroft Road	Wyecroft Road	Wyecroff Road	Wyecroff Road	Wyecroft Road	Wynchgate Street	Wynten Way	

Amended by By-law, 1987-100; 1988-56; 2000-050; 2002-032; 2007-038; 2007-184; 2014-121; Mar. 1987; Feb. 1988; May 2000; Apr. 2002; Mar. 2007; Dec 2014;