

THE CORPORATION OF THE TOWN OF OAKVILLE BY-LAW NUMBER 2016-106

A by-law to amend By-law 1984-1 (The Traffic By-law)

WHEREAS is it desirable to amend By-law 1984-001 by:

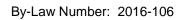
- Introducing "Through Highway Stop" provisions on ROBINSON STREET from the EASTERLY SIDE OF NAVY STREET to the WESTERLY SIDE OF DUNN STREET; and
- b) Introducing "Through Highway Stop" provisions on ROBINSON STREET from the EASTERLY SIDE OF DUNN STREET to the WESTERLY SIDE OF TRAFALGAR ROAD; and
- c) Introducing "Through Highway Stop" provisions on WILDWOOD DRIVE from the EASTERLY SIDE OF ASHBURY ROAD to the WESTERLY SIDE OF SOUTHVIEW ROAD; and
- d) Introducing "Through Highway Stop" provisions on WILDWOOD DRIVE from the EASTERLY SIDE OF SOUTHVIEW ROAD to the WESTERLY SIDE OF MORDEN ROAD; and

WHEREAS it is necessary to amend the Traffic By-law to enact these provisions with the appropriate schedules attached.

COUNCIL ENACTS AS FOLLOWS:

The Traffic By-law is amended by deleting the following pages:

- a) Deleting page 259 and substituting page 259 as set out in Schedule "12" of this bylaw; and
- b) Deleting page 300 and substituting page 300 as set out in Schedule "12" of this bylaw; and



Schedule "12" - 259 -

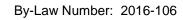
Amended by By-law; 1985-201; 1986-78; 1988-56; 1988-64; 1989-123; 1993-214; 1999-077; 2001-209; 2016-106; July 1985; Apr. 1986; Feb. 1988; May 1989; Dec. 1993; Dec. 1993; April 1999; Nov. 2001; Dec. 2016;



Page No.: 259

SCHEDULE "12" SECTION 7(1) (Cont'd) THROUGH HIGHWAYS - STOP

Column 3 Location To	Easterly side of Mississaga Street	Easterly side of Chalmers Street	Westerly side of Chalmers Street	Westerly side of Navy Street	Westerly side of Dunn Street	Westerly side of Trafalgar Road	Westerly side of Allan Street	Southerly side of Pinery Crescent	Westerly side of Dalebrook Drive	Southerly side of Westmount Drive	Southerly side of Westoak Trails Boulevard	Easterly side of Rosehill Drive	Easterly side of Postmaster Drive	Easterly side of Thoresby Drive	Easterly side of Towne Boulevard	Westerly side of Montrose Abbey Drive
Column 2 Location From	Its Easterly Limits	Westerly side of Mississaga Street	Westerly side of Chalmers Street	The Sixteen Mile Creek (Oakville Creek)	Easterly side of Navy Street	Easterly side of Dunn Street	Easterly side of Trafalgar Road	Northerly side of Bayshire Drive	Easterly side of Trafalgar Road	Northerly side of Rosemount Crescent	Northerly side of Westmount Drive	Easterly side of Postmaster Drive	Westerly side of Rosehill Drive	Easterly side of Thoresby Drive	Easterly side of McDowell Avenue	Easterly side of Monks Passage
Column 1 Highway	Riverview Street	Riverview Street	Riverview Street	Robinson Street	Robinson Street	Robinson Street	Robinson Street	Rockingham Drive	Rosegate Way	Rosehill Drive	Rosehill Drive	Rosemount Crescent	Rosemount Crescent	Rosewood Lane	Ross Lane	Roxborough Drive





Page No.: 300

Schedule "12" - 300 -

SCHEDULE "12" SECTION 7(1) THROUGH HIGHWAYS - STOP

Column 3 Location To

West Side of Prince John Circle

South Side of Prince John Circle

Will Scarlett Drive Wildwood Drive Wildwood Drive

Column 1 Highway

Esterly Side of Southview Road Easterly Side of Ashbury Road

Westerly Side of Southview Road Westerly Side of Morden Road

South Side of Bridge Road

Its Westerly Limits

Northerly Side of Hixon Street Its Westerly Limits

Northerly Side of Rebecca Street

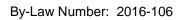
Willowbrook Drive Willowdown Road

Willow Terrace Willis Drive

Tracina Drive

West Side of Windrush Drive Easterly Side of Lees Lane

Amended by By-law; 1986-78; 2016-106; Apr. 1986; Dec. 2016;





PASSED this 12 th day of December, 2016	
	OI FDI
MAYOR	CLERK