



## THE CORPORATION OF THE TOWN OF OAKVILLE

## **BY-LAW NUMBER 2013-097**

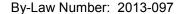
A by-law to amend By-law 1984-1 (The Traffic By-law).

## WHEREAS is it desirable to amend By-law 1984-001 by:

- a) Introducing a "No Parking at Anytime" restrictions on both sides of NADIA PLACE from MILLER ROAD to ITS NORTHERLY LIMITS; and
- b) Introducing a "No Parking at Anytime" restrictions on both sides of NAPIER CRESCENT from SEWELL DRIVE to SEWELL DRIVE; and
- Introducing a "No Parking at Anytime" restrictions on both sides of NEWTON ROAD from RIDGE DRIVE to SEWLL DRIVE; and
- d) Introducing a "No Parking at Anytime" restrictions on both sides of NORTH FORSTER PARK DRIVE from RIVER SIDE DRIVE to FORSTER PARK DRIVE; and
- e) Introducing a "No Parking at Anytime" restrictions on both sides of NOTLEY CRESCENT from MONTROSE ABBEY DRIVE to MONTROSE ABBEY DRIVE; and
- f) Introducing a "No Parking at Anytime" restrictions on both sides of NOTTINGHAM DRIVE from PRINCETON CRESCENT to MARTINDALE AVENUE; and
- g) Introducing a "No Parking at Anytime" restrictions on both sides of OAK MEADOW ROAD from FRIARS COURT to MONKS PASSAGE; and
- h) Introducing a "No Parking at Anytime" restrictions on both sides of OAK WALK DRIVE from OAK WALK DRIVE to TAUNTON ROAD; and
- i) Introducing a "No Parking at Anytime" restrictions on both sides of OAKDALE DRIVE from OXFORD AVENUE to ITS EASTERLY LIMITS; and

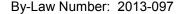


- j) Introducing a "No Parking at Anytime" restrictions on both sides of OAKERY WOODS PLACE from OAKERY WOODS PLACE to NOTTINGHILL GATE; and
- Introducing a "No Parking at Anytime" restrictions on both sides of OAKHILL DRIVE from COLCHESTER DRIVE to MAPLE GROVE DRIVE; and
- Introducing a "No Parking at Anytime" restrictions on both sides of OAKWOOD CRESCENT from RIVERSIDE DRIVE to SOUTH FORSTER PARK DRIVE; and
- m) Introducing a "No Parking at Anytime" restrictions on both sides of ODESSA CRESCENT from OXFORD AVENUE to OXFORD AVENUE; and
- n) Introducing a "No Parking at Anytime" restrictions on both sides of OLD BRIDLE PATH from PLEASANT VIEW COURT to MONTROSE ABBEY DRIVE; and
- Introducing a "No Parking at Anytime" restrictions on both sides of OLD CARRIAGE WAY from MONKS PASSAGE to MONKS PASSAGE; and
- p) Introducing a "No Parking at Anytime" restrictions on both sides of OLD COLONY ROAD from PILGRIMS WAY to RUSHBROOKE DRIVE; and
- q) Introducing a "No Parking at Anytime" restrictions on both sides of OLD ENGLISH LANE from STONEYBROOKE TRAIL to BISHOPS GATE; and
- r) Introducing a "No Parking at Anytime" restrictions on both sides of OLD POST DRIVE from ROXBOROUGH DRIVE to MONKS PASSAGE; and
- s) Introducing a "No Parking at Anytime" restrictions on both sides of OLIVER PLACE from OXFORD AVENUE to OXFORD AVENUE; and
- t) Introducing a "No Parking at Anytime" restrictions on both sides of ONSLOW COURT from MCCRANEY STREET WEST to ITS NORTHERLY LIMITS; and
- u) Introducing a "No Parking at Anytime" restrictions on both sides of ORCHARD DRIVE from WOODALE AVENUE to BURTON ROAD; and
- v) Introducing a "No Parking at Anytime" restrictions on both sides of ORIOLE DRIVE from BURTON ROAD to GLEN OAK DRIVE; and



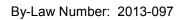


- w) Introducing a "No Parking at Anytime" restrictions on both sides of ORSETT STREET over ITS ENTIRE LENGTH; and
- x) Introducing a "No Parking at Anytime" restrictions on both sides of OSBORNE CRESCENT from CULHAM STREET to CULHAM STREET; and
- y) Introducing a "No Parking at Anytime" restrictions on both sides of OTTER CRESCENT from OXFORD AVENUE to OXFORD AVENUE; and
- Introducing a "No Parking at Anytime" restrictions on both sides of OUTLOOK TERRACE from MONKS PASSAGE to ITS NORTHERLY LIMITS; and
- aa) Introducing a "No Parking at Anytime" restrictions on both sides of OVERTON PLACE from OVERTON PLACE to RICHARDS CRESCENT;
   and
- bb) Introducing a "No Parking at Anytime" restrictions on both sides of OXLOW DRIVE from RICHARDS CRESCENT to OXFORD AVENUE; and
- cc) Introducing a "No Parking at Anytime" restrictions on both sides of PAINTED POST COURT from ROXBOROUGH DRIVE to ITS NORTHERLY LIMITS; and
- dd) Introducing a "No Parking at Anytime" restrictions on both sides of PALLATINE DRIVE from SEWELL DRIVE to MONTCLAIR DRIVE; and
- ee) Introducing a "No Parking at Anytime" restrictions on both sides of PAPERBIRCH LANE from BRIDDLEWOOD TRAIL to ABBEYWOOD DRIVE; and
- ff) Introducing a "No Parking at Anytime" restrictions on both sides of PARKRIDGE CRESCENT from OLD ABBEY LANE to OLD ABBEY LANE; and
- gg) Introducing a "No Parking at Anytime" restrictions on both sides of PARKSIDE DRIVE from GLEN OAK DRIVE to FOURTH LINE; and
- hh) Introducing a "No Parking at Anytime" restrictions on both sides of PARKWOOD COURT from LAKESHORE ROAD EAST to ITS NORTHERLY LIMITS; and





- ii) Introducing a "No Parking at Anytime" restrictions on both sides of PARSONS LANE from RUSHBROOKE DRIVE to OLD COLONY ROAD; and
- jj) Introducing a "No Parking at Anytime" restrictions on both sides of PATRICIA DRIVE from JEANETTE DRIVE to REBECCA STREET; and
- kk) Introducing a "No Parking at Anytime" restrictions on both sides of PEARSON DRIVE from NORTH SERVICE ROAD EAST to LEIGHLAND AVENUE; and
- II) Introducing a "No Parking at Anytime" restrictions on both sides of PEARTREE CIRCLE over ITS ENTIRE LENGTH; and
- mm) Introducing a "No Parking at Anytime" restrictions on both sides of PEERLESS COURT from MCCRANEY STREET WEST to ITS NORTHERLY LIMITS; and
- nn) Introducing a "No Parking at Anytime" restrictions on both sides of PINEHURST DRIVE from LAKESHORE ROAD EAST to DEVON ROAD; and
- oo) Introducing a "No Parking at Anytime" restrictions on both sides of PINELAND AVENUE from SOUTHVIEW ROAD to BURTON ROAD; and
- pp) Introducing a "No Parking at Anytime" restrictions on both sides of PINEWOOD AVENUE from CHARTWELL ROAD to POPLAR DRIVE; and
- qq) Introducing a "No Parking at Anytime" restrictions on both sides of PIPERS GREEN from PIPERS GREEN to MONTROSE ABBEY DRIVE; and
- rr) Introducing a "No Parking at Anytime" restrictions on both sides of POPLAR DRIVE from LAVENDER LANE to ITS NORTHERLY LIMITS; and
- ss) Introducing a "No Parking at Anytime" restrictions on both sides of POTTERS WHEEL CRESCENT from PILGRIMS WAY to PILGRIMS WAY; and





tt)	Introducing a "No Parking at Anytime" restrictions on both sides of PRESQUILE DRIVE from ARROWHEAD ROAD to WASAGA DRIVE; and
uu)	Introducing a "No Parking at Anytime" restrictions on both sides of PRINCESS ANNE COURT from PRINCE CHARLES DRIVE to ITS NORTHERLY LIMITS; and
vv)	Introducing a "No Parking at Anytime" restrictions on both sides of PRINCESS ROYAL COURT from PRINCESS ROYAL COURT to MCCRANEY STREET WEST; and
ww)	Introducing a "No Parking at Anytime" restrictions on both sides of PRINCETON CRESCENT from MARTINDALE AVENUE to MARTINDALE AVENUE; and
xx)	Introducing a "No Parking for Restricted Times" restrictions on east side of BALSAM DRIVE from NEW CENTRAL SCHOOL DRIVEWAY to MOORECROFT ROAD; and
yy)	Introducing a "No Stopping at Anytime" restrictions on both sides of NADIA PLACE from MILLER ROAD to ITS NORTHERLY LIMITS; and
zz)	Introducing a "No Stopping at Anytime" restrictions on both sides of NAPIER CRESCENT from SEWELL DRIVE to SEWELL DRIVE; and
aaa)	Introducing a "No Stopping at Anytime" restrictions on both sides of NEWTON ROAD from RIDGE DRIVE to SEWELL DRIVE; and
bbb)	Introducing a "No Stopping at Anytime" restrictions on both sides of NORTH FORSTER PARK DRIVE from RIVER SIDE DRIVE to FORSTER PARK DRIVE; and
ccc)	Introducing a "No Stopping at Anytime" restrictions on both sides of NORTHWOOD DRIVE from MAIDSTONE CRESCENT to OLD ABBEY LANE; and
ddd)	Introducing a "No Stopping at Anytime" restrictions on both sides of NOTLEY CRESCENT from MONTROSE ABBEY DRIVE to MONTROSE ABBEY DRIVE; and





Introducing a "No Stopping at Anytime" restrictions on both sides of eee) NOTTINGHAM DRIVE from PRINCETON CRESCENT to MARTINDALE AVENUE: and fff) Introducing a "No Stopping at Anytime" restrictions on both sides of OAK MEADOW ROAD from FRIARS COURT to MONKS PASSAGE; and Introducing a "No Stopping at Anytime" restrictions on both sides of ggg) OAK WALK DRIVE from OAK WALK DRIVE to TAUNTON ROAD; and hhh) Introducing a "No Stopping at Anytime" restrictions on both sides of OAKDALE DRIVE from OXFORD AVENUE to ITS EASTERLY LIMITS; and iii) Introducing a "No Parking at Anytime" restrictions on both sides of OAKERY WOODS PLACE from OAKERY WOODS PLACE to NOTTINGHILL GATE; and Introducing a "No Stopping at Anytime" restrictions on both sides of jjj) OAKHILL DRIVE from COLCHESTER DRIVE to MAPLE GROVE DRIVE; and kkk) Introducing a "No Stopping at Anytime" restrictions on both sides of OAKWOOD CRESCENT from RIVERSIDE DRIVE to SOUTH FORSTER PARK DRIVE: and III) Introducing a "No Stopping at Anytime" restrictions on both sides of ODESSA CRESCENT from OXFORD AVENUE to OXFORD AVENUE; and Introducing a "No Stopping at Anytime" restrictions on both sides of mmm) OLD BRIDLE PATH from PLEASANT VIEW COURT to MONTROSE ABBEY DRIVE; and Introducing a "No Stopping at Anytime" restrictions on both sides of nnn) OLD CARRIAGE WAY from MONKS PASSAGE to MONKS PASSAGE: and Introducing a "No Stopping at Anytime" restrictions on both sides of 000)

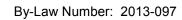
OLD COLONY ROAD from PILGRIMS WAY to RUSHBROOKE

DRIVE; and



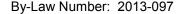


ppp)	Introducing a "No Stopping at Anytime" restrictions on both sides of OLD ENGLISH LANE from STONEYBROOK TRAIL to BISHOPS GATE; and
qqq)	Introducing a "No Stopping at Anytime" restrictions on both sides of OLD POST DRIVE from ROXBOROUGH DRIVE to MONKS PASSAGE; and
rrr)	Introducing a "No Stopping at Anytime" restrictions on both sides of OLIVER PLACE from OXFORD AVENUE to OXFORD AVENUE; and
sss)	Introducing a "No Stopping at Anytime" restrictions on both sides of ONSLOW COURT from MCCRANEY STREET WEST to ITS NORTHERLY LIMITS; and
ttt)	Introducing a "No Stopping at Anytime" restrictions on both sides of ORCHARD DRIVE from WOODALE AVENUE to BURTON ROAD; and
uuu)	Introducing a "No Stopping at Anytime" restrictions on both sides of ORIOLE DRIVE from BURTON ROAD to GLEN OAK DRIVE; and
vvv)	Introducing a "No Stopping at Anytime" restrictions on both sides of ORSETT STREET over ITS ENTIRE LENGTH; and
www)	Introducing a "No Stopping at Anytime" restrictions on both sides of OSBORNE CRESCENT from CULHAM STRET to CULHAM STREET; and
xxx)	Introducing a "No Stopping at Anytime" restrictions on both sides of OTTER CRESCENT from OXFORD AVENUE to OXFORD AVENUE; and
ууу)	Introducing a "No Stopping at Anytime" restrictions on both sides of OUTLOOK TERRACE from MONKS PASSAGE to ITS NORTHERLY LIMITS; and
zzz)	Introducing a "No Stopping at Anytime" restrictions on both sides of OVERTON PLACE from OVERTON PLACE to RICHARDS CRESCENT; and
aaaa)	Introducing a "No Stopping at Anytime" restrictions on both sides of OXLOW DRIVE from RICHARDS CRESCENT to OXFORD AVENUE; and





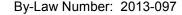
bbbb)	Introducing a "No Stopping at Anytime" restrictions on both sides of PAINTED POST COURT from ROXBOROUGH DRIVE to ITS NORTHERLY LIMITS; and
cccc)	Introducing a "No Stopping at Anytime" restrictions on both sides of PALLATINE DRIVE from SEWELL DRIVE to MONTCLAIR DRIVE; and
dddd)	Introducing a "No Stopping at Anytime" restrictions on both sides of PAPERBIRCH LANE from BRIDDLEWOOD TRAIL to ABBEYWOOD DRIVE; and
eeee)	Introducing a "No Stopping at Anytime" restrictions on both sides of PARK AVENUE from LAKESHORE ROAD EAST to ESPLANADE; and
ffff)	Introducing a "No Stopping at Anytime" restrictions on both sides of PARKRIDGE CRESCENT from OLD ABBEY LANE to OLD ABBEY LANE; and
gggg)	Introducing a "No Stopping at Anytime" restrictions on both sides of PARKSIDE DRIVE from GLEN OAK DRIVE to FOURTH LINE; and
hhhh)	Introducing a "No Stopping at Anytime" restrictions on both sides of PARKWOOD COURT from LAKESHORE ROAD EAST to ITS NORTHERLY LIMITS; and
iiii)	Introducing a "No Stopping at Anytime" restrictions on both sides of PARSONS LANE from RUSHBROOKE DRIVE to OLD COLONY ROAD; and
<u>ز</u> ززز	Introducing a "No Stopping at Anytime" restrictions on both sides of PATRICIA DRIVE from JEANETTE DRIVE to REBECCA STREET; and
kkkk)	Introducing a "No Stopping at Anytime" restrictions on both sides of PEARSON DRIVE from NORTH SERVICE ROAD EAST to LEIGHLAND AVENUE; and
IIII)	Introducing a "No Stopping at Anytime" restrictions on both sides of PEARTREE CIRCLE over ITS ENTIRE LENGTH; and





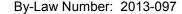
mmmm) Introducing a "No Stopping at Anytime" restrictions on both sides of PEERLESS COURT from MCCRANEY STREET WEST to ITS NORTHERLY LIMITS: and Introducing a "No Stopping at Anytime" restrictions on both sides of nnnn) PINEHURST DRIVE from LAKESHORE ROAD EAST to DEVON ROAD; and 0000) Introducing a "No Stopping at Anytime" restrictions on both sides of PINELAND AVENUE from SOUTHVIEW ROAD to BURTON ROAD and Introducing a "No Stopping at Anytime" restrictions on both sides of pppp) PINEWOOD AVENUE from CHARTWELL ROAD to POPLAR DRIVE: and Introducing a "No Stopping at Anytime" restrictions on both sides of (pppp PIPERS GREEN from PIPERS GREEN to MONROSE ABBEY DRIVE; and Introducing a "No Stopping at Anytime" restrictions on both sides of rrrr) POPLAR DRIVE from LAVENDER LANE to ITS NORTHERLY LIMITS: and ssss) Introducing a "No Stopping at Anytime" restrictions on both sides of POTTERS WHEEL CRESCENT from PILGRIMS WAY to PILGRIMS WAY; and tttt) Introducing a "No Stopping at Anytime" restrictions on both sides of PRESQUILE DRIVE from ARROWHEAD ROAD to WASAGA DRIVE; and Introducing a "No Stopping at Anytime" restrictions on both sides of uuuu) PRINCESS ANNE COURT from PRINCE CHARLES DRIVE to ITS NORTHERLY LIMITS; and vvvv) Introducing a "No Stopping at Anytime" restrictions on both sides of PRINCESS ROYAL COURT from PRINCESS ROYAL COURT to MCCRANEY STREET WEST; and wwww) Introducing a "No Stopping at Anytime" restrictions on both sides of PRINCETON CRESCENT from MARTINDALE AVENUE to

MARTINDALE AVENUE; and






- xxxx) Introducing a Through Highway Stop provision on NADIA PLACE from the northerly side of MILLER ROAD to ITS NORTHERLY LIMITS; and
- yyyy) Introducing a Through Highway Stop provision on NAPIER CRESCENT from the northerly side of SEWELL DRIVE to the northerly side of SEWELL DRIVE; and
- zzzz) Introducing a Through Highway Stop provision on NAUTICAL BOULEVARD from the easterly side of GREAT LAKES BOULEVARD to easterly side of GREAT LAKES BOULEVARD; and
- aaaaa) Introducing a Through Highway Stop provision on NEWTON ROAD from the northerly side of RIDGE DRIVE to the southerly side of SEWELL DRIVE; and
- bbbbb) Introducing a Through Highway Stop provision on NOTLEY
  CRESCENT from the westerly side of MONTROSE ABBEY DRIVE to
  the westerly side of MONTROSE ABBEY DRIVE; and
- ccccc) Introducing a Through Highway Stop provision on NOTTINGHAM DRIVE from the easterly side of PRINCETON CRESCENT to the westerly side of MARTINDALE AVENUE; and
- ddddd) Introducing a Through Highway Stop provision on OAK MEADOW ROAD from the easterly side of MONKS PASSAGE to ITS EASTERLY LIMITS; and
- eeeee) Introducing a Through Highway Stop provision on OAK WALK DRIVE from the westerly side of TAUNTON ROAD to ITS WESTERLY LIMITS; and
- fffff) Introducing a Through Highway Stop provision on OAKDALE DRIVE from the easterly side of OXFORD AVENUE to ITS EASTERLY LIMITS; and
- ggggg) Introducing a Through Highway Stop provision on OAKERY WOODS PLACE from the easterly side of NOTTINGHILL GATE to ITS EASTERLY LIMITS; and






hhhhh) Introducing a Through Highway – Stop provision on OAKWOOD CRESCENT from the northerly side of RIVER SIDE DRIVE to the southerly side of SOUTH FORSTER PARK DRIVE; and iiiii) Introducing a Through Highway – Stop provision on OLD BRIDLE PATH from the northerly side of PLEASANT VIEW COURT to the easterly side of MONTROSE ABBEY DRIVE; and (زرزز Introducing a Through Highway – Stop provision on OLD CARRIAGE WAY from the westerly side of MONKS PASSAGE to the westerly side of MONKS PASSAGE; and Introducing a Through Highway – Stop provision on OLD POST kkkkk) DRIVE from the northerly side of ROXBOROUGH DRIVE to the easterly side of MONKS PASSAGE; and Introducing a Through Highway – Stop provision on OLIVER PLACE from the westerly side of OXFORD AVENUE to the westerly side of OXFORD AVENUE; and Introducing a Through Highway – Stop provision on ONSLOW mmmmm) COURT from the northerly side of MCRANEY STREET WEST to ITS WESTERLY LIMITS; and nnnnn) Introducing a Through Highway – Stop provision on ORCHARD DRIVE from the westerly side of WOODALE AVENUE to the easterly side of BURTON ROAD; and 00000) Introducing a Through Highway – Stop provision on ORIOLE DRIVE from the westerly side of BURTON ROAD to the easterly side of GLEN OAK DRIVE; and Introducing a Through Highway – Stop provision on OSBORNE ppppp) CRESCENT from the southerly side of CULHAM STREET to southerly side of CULHAM STREET; and Introducing a Through Highway – Stop provision on OVERTON (ppppp PLACE from the westerly side of RICHARDS CRESCENT to ITS WESTERLY LIMITS; and rrrrr) Introducing a Through Highway – Stop provision on OXLOW DRIVE from the northerly side of RICHARDS CRESCENT to ITS WESTERLY LIMITS; and





sssss) Introducing a Through Highway – Stop provision on PAINTED POST COURT from the northerly side of ROXBOROUGH DRIVE to ITS NORTHERLY LIMITS; and ttttt) Introducing a Through Highway – Stop provision on PALLATINE DRIVE from the northerly side of SEWELL DRIVE to the westerly side of MONTCLAIR DRIVE; and Introducing a Through Highway – Stop provision on uuuuu) PAPERBIRCH LANE from the southerly side of ABBEYWOOD DRIVE to the easterly side of BRIDLEWOOD TRAIL; and Introducing a Through Highway – Stop provision on (VVVVV PARKRIDGE CRESCENT from the southerly side of OLD ABBEY LANE to the southerly side of OLD ABBEY LANE; and wwww) Introducing a Through Highway – Stop provision on PARKWOOD COURT from the northerly side of LAKESHORE ROAD EAST to ITS NORTHERLY LIMITS; and XXXXX) Introducing a Through Highway – Stop provision on PARSONS LANE from the westerly side of RUSHBROOKE DRIVE to the easterly side of OLD COLONY ROAD; and Introducing a Through Highway – Stop provision on PEERLESS yyyyy) COURT from the northerly side of MCCRANEY STREET WEST to ITS NORTHERLY LIMITS; and Introducing a Through Highway – Stop provision on PIPERS ZZZZZ) GREEN from the easterly side of MONTROSE ABBEY DRIVE to ITS EASTERLY LIMITS; and Introducing a Through Highway – Stop provision on POTTERS aaaaaaa) WHEEL CRESCENT from the southerly side of PILGRIMS WAY to the southerly side of PILGRIMS WAY; and bbbbbb) Introducing a Through Highway – Stop provision on PRESQUILE DRIVE from the northerly side of ARROWHEAD DRIVE to the southerly side of CRAIGLEITH ROAD; and





Introducing a Through Highway – Stop provision on PRINCESS cccccc) ANNE COURT from the northerly side of PRINCE CHARLES DRIVE to ITS NORTHERLY LIMITS; and dddddd) Introducing a Through Highway – Stop provision on PRINCES

ROYAL COURT from the westerly side of MCCRANEY

STREET WEST to ITS WESTERLY LIMITS; and

eeeeee) Introducing a Through Highway – Stop provision on

PRINCETON CRESCENT from the northerly side of

MARTINDALE AVENUE to the northerly side of MARTINDALE

AVENUE; and

**WHEREAS** it is necessary to amend the Traffic By-law to enact these provisions with the appropriate schedules attached.

## **COUNCIL ENACTS AS FOLLOWS:**

The Traffic By-law is amended by deleting the following pages:

- a) Deleting page 62 and substituting page 62 as set out in Schedule "1" of this bylaw; and
- b) Deleting page 62A and substituting page 62A as set out in Schedule "1" of this bylaw; and
- c) Deleting page 63 and substituting page 63 as set out in Schedule "1" of this bylaw; and
- d) Deleting page 63A and substituting page 63A as set out in Schedule "1" of this bylaw; and
- e) Deleting page 63B and substituting page 63B as set out in Schedule "1" of this bylaw; and
- f) Deleting page 64 and substituting page 64 as set out in Schedule "1" of this bylaw; and



- g) Deleting page 64A and substituting page 64A as set out in Schedule "1" of this bylaw; and
- h) Deleting page 64B and substituting page 64B as set out in Schedule "1" of this bylaw; and
- Deleting page 65 and substituting page 65 as set out in Schedule "1" of this bylaw; and
- j) Deleting page 65A and substituting page 65A as set out in Schedule "1" of this bylaw; and
- k) Deleting page 65B and substituting page 65B as set out in Schedule "1" of this bylaw; and
- Deleting page 66A and substituting page 66A as set out in Schedule "1" of this bylaw; and
- m) Deleting page 67A and substituting page 67A as set out in Schedule "1" of this bylaw; and
- n) Deleting page 88 and substituting page 88 as set out in Schedule "3" of this bylaw; and
- Deleting page 136C and substituting page 136C as set out in Schedule "6" of this bylaw; and
- p) Deleting page 136D and substituting page 136D as set out in Schedule "6" of this bylaw; and
- q) Deleting page 137 and substituting page 137 as set out in Schedule "6" of this bylaw; and
- r) Deleting page 137A and substituting page 137A as set out in Schedule "6" of this bylaw; and
- s) Deleting page 137B and substituting page 137B as set out in Schedule "6" of this bylaw; and
- t) Deleting page 137C and substituting page 137C as set out in Schedule "6" of this bylaw; and

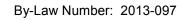


- u) Deleting page 137D and substituting page 137D as set out in Schedule "6" of this bylaw; and
- v) Deleting page 137E and substituting page 137E as set out in Schedule "6" of this bylaw; and
- w) Deleting page 137F and substituting page 137F as set out in Schedule "6" of this bylaw; and
- x) Deleting page 138 and substituting page 138 as set out in Schedule "6" of this bylaw; and
- y) Deleting page 138A and substituting page 138A as set out in Schedule "6" of this bylaw; and
- z) Deleting page 138D and substituting page 138D as set out in Schedule "6" of this bylaw; and
- aa) Deleting page 138E and substituting page 138E as set out in Schedule "6" of this bylaw; and
- bb) Deleting page 139 and substituting page 139 as set out in Schedule "6" of this bylaw; and
- cc) Deleting page 139A and substituting page 139A as set out in Schedule "6" of this bylaw; and
- dd) Deleting page 241 and substituting page 241 as set out in Schedule "12" of this bylaw; and
- ee) Deleting page 242 and substituting page 242 as set out in Schedule "12" of this bylaw; and
- ff) Deleting page 244 and substituting page 244 as set out in Schedule "12" of this bylaw; and
- gg) Deleting page 245 and substituting page 245 as set out in Schedule "12" of this bylaw; and
- hh) Deleting page 246 and substituting page 246 as set out in Schedule "12" of this bylaw; and



- ii) Deleting page 247 and substituting page 247 as set out in Schedule "12" of this bylaw; and
- jj) Deleting page 248 and substituting page 248 as set out in Schedule "12" of this bylaw; and
- kk) Deleting page 249 and substituting page 249 as set out in Schedule "12" of this bylaw; and
- II) Deleting page 250 and substituting page 250 as set out in Schedule "12" of this bylaw; and
- mm) Deleting page 253 and substituting page 253 as set out in Schedule "12" of this bylaw; and
- nn) Deleting page 254 and substituting page 254 as set out in Schedule "12" of this bylaw; and
- oo) Deleting page 254A and substituting page 254A as set out in Schedule "12" of this bylaw; and

PASSED this 16 <sup>th</sup> day of December, 2013	
MAYOR	CLERK



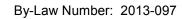


Page No.: 62 Schedule "1"

SCHEDULE "1"
SECTION 5(3)
NO PARKING AT ANYTIME – SIGNS ON DISPLAY

Column 1 <u>Highway</u>	Column 2 Location From	Column 3 Location To	Column 4 Side(s)
Nadia Place	Miller Road	Its Northerly Limits	Both
Napier Crescent	Sewell Drive	Sewell Drive	Both
Nautical Boulevard	Great Lakes Boulevard	Great Lakes Boulevard	Both
Navy Street	Lake Ontario	Its Northerly Limits	Both
Nelson Street	Lake Ontario	Hixon Street	Both
Nena Crescent	Over Its Entire Length		Both
Nettlecreek Crescent	Dashwood Drive	Dashwood Drive	Both

Amended by By-law; 1985-201; 1986-78; 1987-100; 1988-68; 1989-219; 1990-28; 1991-225; 1991-225; 1991-220; 1992-99; 1993-973; 1993-123; 1993-124; July 1985; April 1986; March 1987; Feb. 1988; May 1990; Feb. 1990; Feb. 1991; Aug. 1991; Nov. 1991; May 1992, June 1993; Aug. 1993; Dec. 1993; July 1994; May 1995; April 1996; April 1996; April 1996; April 1996; April 1996; April 1996; June 1997; July 1998; May 1999; May 2000-050; 2000-180; 2000-050; 2009-113; 2013-097; Aug. 1995; Dec. 1998; Aug. 1999; July 1998; Aug. 1998; May 2000; Spt. 2000; May 2002; July 2009; Dec. 2013;






 Column 1 Highway_	Column 2 Location From	Column 3 Location To	Column 4 Side(s)
New Wood Drive	Howell Road	River Glen Boulevard	Both
Newcastle Crescent	Pine Glen Road	Pine Glen Road	Both
Newton Road	Ridge Drive	Sewell Drive	Both
Neyagawa Boulevard	Upper Middle Road West	Its Northerly Limits	Both
Nichols Drive	Ravineview Way	Morning Dove Drive	Both
Nightingale Way	Sandpiper Road	Westoak Trails Bolllevard	Both

Amended by By-law: 1985-201; 1986-78; 1987-100; 1988-56; 1989-84; 1989-219; 1990-28; 1991-228; 1991-228; 1991-228; 1991-270; 1992-99; 1993-106; 1993-123; 1993-214; July 1985; April 1986; March 1987; Feb. 1988; May 1991; Feb. 1991; Aug. 1991; Sept.1991; Nov. 1991; May 1992, June 1993; Aug. 1993; Dec. 1993; Dec. 1993; 1994-201; 1994-201; 1995-201; 1995-201; 1995-201; 1995-201; 1995-201; 1995-201; 1995-201; 1995-201; 1995-201; 1995-201; 1995-201; 1995-201; 1995-201; 1995-201; 1995-201; 1995-201; 1995-201; 1995-201; 1995-201; 1995-201; 1995-201; 1995-201; 1995-201; 1995-201; 1995-201; 1995-201; 1995-201; 1995-201; 1995-201; 1995-201; 1995-201; 1995-201; 1995-201; 1995-201; 1995-201; 1995-201; 1995-201; 1995-201; 1995-201; 1995-201; 1995-201; 1995-201; 1995-201; 1995-201; 1995-201; 1995-201; 1995-201; 1995-201; 1995-201; 1995-201; 1995-201; 1995-201; 1995-201; 1995-201; 1995-201; 1995-201; 1995-201; 1995-201; 1995-201; 1995-201; 1995-201; 1995-201; 1995-201; 1995-201; 1995-201; 1995-201; 1995-201; 1995-201; 1995-201; 1995-201; 1995-201; 1995-201; 1995-201; 1995-201; 1995-201; 1995-201; 1995-201; 1995-201; 1995-201; 1995-201; 1995-201; 1995-201; 1995-201; 1995-201; 1995-201; 1995-201; 1995-201; 1995-201; 1995-201; 1995-201; 1995-201; 1995-201; 1995-201; 1995-201;

Page No.: 62A Schedule "1"

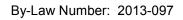




Column 1 <u>Hig</u> hway_	Column 2 Location From	Column 3 Location To	Column 4 Side(s)
Normandy Place	Its Easterly Limits	Kerr Street	Both
North Forster Park Drive	River Side Drive	Forster Park Drive	Both
North Park Boulevard	Neyagawa Boulevard	Its Easterly Limits	Both
North Ridge Trail	Postridge Drive	Glenashton Drive	Both
North Service Road East	Sixth Line	Upper Middle Road East	Both
North Service Road West	Q.E.W./Kerr Street/WB Off Ramp	Burloak Road	Both
Northwood Drive	Maidstone Crescent	Old Abbey Lane	Both
Nottingham Drive	Princeton Crescent	Martindale Avenue	Both
Nottinghill Gate	North Service Road West	Upper Middle Road West	Both
Notley Crescent	Montrose Abbey Drive	Montrose Abbey Drive	Both

Amended by By-law; 1986-201; 1986-78; 1987-100; 1988-68; 1989-84; 1989-219; 1990-28; 1991-226; 1991-226; 1991-220; 1992-306; 1992-93; 1993-123; 1993-124; 1991-210; 1992-99; 1993-123; 1993-214; 1991-220; 1992-92; 1992-93; 1992-93; 1993-123; 1993-214; 1993-120; 1993-123; 1993-123; 1993-214; 1993-136; 1993-231; 1995-231; 1995-231; 1995-261; 2000-050; 2000-180; 2002-042; 2003-03; 2013-037; 1993-136; 1993-136; 1995-231; 1995-231; 1995-106; 1998-164; 1999-106; 1999-106; 1999-106; 2000-050; 2000-050; 2003-032; 2013-037; 2013-097; 2013-097; 2013-097; 2013-097; 2013-097; 2013-097; 2013-097; 2013-097; 2013-097; 2013-097; 2013-097; 2013-097; 2013-097; 2013-097; 2013-097; 2013-097; 2013-097; 2013-097; 2013-097; 2013-097; 2013-097; 2013-097; 2013-097; 2013-097; 2013-097; 2013-097; 2013-097; 2013-097; 2013-097; 2013-097; 2013-097; 2013-097; 2013-097; 2013-097; 2013-097; 2013-097; 2013-097; 2013-097; 2013-097; 2013-097; 2013-097; 2013-097; 2013-097; 2013-097; 2013-097; 2013-097; 2013-097; 2013-097; 2013-097; 2013-097; 2013-097; 2013-097; 2013-097; 2013-097; 2013-097; 2013-097; 2013-097; 2013-097; 2013-097; 2013-097; 2013-097; 2013-097; 2013-097; 2013-097; 2013-097; 2013-097; 2013-097; 2013-097; 2013-097; 2013-097; 2013-097; 2013-097; 2013-097; 2013-097; 2013-097; 2013-097; 2013-097; 2013-097; 2013-097; 2013-097; 2013-097; 2013-097; 2013-097; 2013-097; 2013-097; 2013-097; 2013-097; 2013-097; 2013-097; 2013-097; 2013-097; 2013-097; 2013-097; 2013-097; 2013-097; 2013-097; 2013-097; 2013-097; 2013-097; 2013-097; 2013-097; 2013-097; 2013-097; 2013-097; 2013-097; 2013-097; 2013-097; 2013-097; 2013-097; 2013-097; 2013-097; 2013-097; 2013-097; 2013-097; 2013-097; 2013-097; 2013-097; 2013-097; 2013-097; 2013-097; 2013-097; 2013-097; 2013-097; 2013-097; 2013-097; 2013-097; 2013-097; 2013-097; 2013-097; 2013-097; 2013-097; 2013-097; 2013-097; 2013-097; 2013-097; 2013-097; 2013-097; 2013-097; 2013-097; 2013-097; 2013-097; 2013-097; 2013-097; 2013-097; 2013-097; 2013-097; 2013-097; 2013-097; 2013-097; 2013-097; 2013-097; 2013-097; 2013-09

Page No.: 63 Schedule "1"





Column 1 Highway_	Column 2 Location From	Column 3 Location To	Column 4 Side(s)
Oak Bliss Crescent	Glen Valley Road	Glen Valley Road	Both
Oak Hollow	Glen Valley Road	Oak Bliss Crescent	Both
Oak Meadow Road	Friars Court	Monks Passage	Both
Oak Park Boulevard	Trafalgar Road	Dundas Street East	Both
Oak Springs Road	Upper Middle Road East	River Oaks Boulevard East	Both
Oak Walk Drive	Oak Walk Drive	Taunton Road	Both
Oakdale Drive	Oxford Avenue	Its Easterly Limits	Both
Oakery Woods Place	Oakery Woods Place	Nottinghill Gate	Both

Amended by By-law: 1986-701; 1986-78; 1987-100; 1988-68; 1988-64; 1988-719; 1990-28; 1991-228; 1991-228; 1991-220; 1992-99; 1993-106; 1993-121; 1993-214; July 1985; Amir 1986; March 1987; Feb. 1988; May 1990; Amir 1989; May 1992; June 1993; Amir 1995; Amir 1996-261; Amir 1996; Amir 1996; Amir 1995; Amir 1998; Amir 1998; Amir 1998; Amir 1998; Amir 1995; Amir 1996; Amir 1998; Amir 199


Page No.: 63A Schedule "1"

Both Both

Pine Glen Road

Westoak Trails Boulevard

Oakhaven Drive

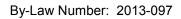




Column 1 <u>Highway</u>	Column 2 Location From	Column 3 Location To	Column 4 Side(s)
Oakhill Drive	Colchester Drive	Maple Grove Drive	Both
Oakmead Boulevard	Upper Middle Road East	Grand Ravine Drive	Both
Oakpoint Road	Westview Terrace	Westoak Trails Boulevard	Both
Oakridge Court	Over Its Entire Length		Both
Oakville Place Drive	Iroquois Shore Road	Its Westerly Limits	Both
Oakwood Crescent	Riverside Drive	South Forster Park Drive	Both
Odessa Crescent	Oxford Avenue	Oxford Avenue	Both
O'Donoghue Avenue	Munn's Avenue West	McDowell Avenue	Both

Page No.: 63B Schedule "1"

Amended by By-law: 1985-201; 1986-78; 1987-100; 1988-58; 1989-219; 1990-28; 1991-225; 1991-226; 1991-220; 1992-306; 1993-123; 1993-123; 1993-214; July 1985; April 1986; March 1987; Feb. 1988; May 1989; Sept. 1998; April 1989; April 1988; May 1989; Sept. 1989; Sept. 1990; April 1990

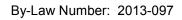




Column 1	Column 2	Column 3	Column 4
Highway_	Location From	<u>Location To</u>	Side(s)
Old Abbey Lane	Dorval Drive	Nottinghill Gate	Both
Old Briddle Path	Pleasant View Court	Montrose Abbey Drive	Both
Old Brompton Way	Grand Oak Trail	Its Southerly Limits	Both
Old Bronte Road	Pine Glen Road	Bronte Road	Both
Old Carriage Way	Monks Passage	Monks Passage	Both
Old Colony Road	Pilgrims Way	Rushbrooke Drive	Both
Old English Lane	Stoneybrooke Trail	Bishops Gate	Both
Old Lakeshore Road	Belvedere Drive	Third Line	Both
Old Mill Road	Cornwall Road	Its Northerly Limits	Both
Old Oak Drive	Westoak Trails Boulevard	Glen Valley Road (Westerly Intersection)	Both
Old Orchard Circle	Golden Briar Trail	Golden Brier Treil	Both

Amended by By-law: 1985-201; 1986-78; 1887-100; 1988-68; 1889-84; 1989-219; 1990-28; 1991-225; 1991-225; 1991-220; 1992-99; 1993-190; 1993-123; 1993-214; July 1985; April 1986; March 1987; Feb. 1988; May 1991; Sept. 1991; Sept. 1990-28; Nov. 1991; May 1992, June 1993; Aug. 1993; Dec. 1993; Dec. 1993; Dec. 1993; Dec. 1993; Dec. 1993; May 1992; June 1993; Dec. 1993; Dec. 1993; May 2002, May 2002; May 2002; May 2002; May 2003; June 2011; Dec. 2013; June 1997; Juny 1998; May 1999; May 2000; Sept. 2000; May 2002; March 2009; June 2011; Dec. 2013; June 1997; Juny 1998; May 1999; May 2000; Sept. 2000; May 2002; March 2009; June 2011; Dec. 2013; June 1997; Juny 1998; May 1999; May 2000; Sept. 2000; May 2002; March 2009; June 2011; Dec. 2013; June 1997; Juny 1998; May 1999; May 2000; Sept. 2000; May 2002; March 2009; June 2011; Dec. 2013; June 1997; Juny 1998; May 1998; May 2000; Sept. 2000; June 2011; Dec. 2013; June 2011; June 2011; Dec. 2013; June 2011; Dec. 2013; June 2011; Dec. 2013; June 2011; June 2011; Dec. 2013; June 2011; June 2

Page No.: 64 Schedule "1"





Column 1 Highway_	Column 2 <u>Location From</u>	Column 3 Location To	Column 4 Side(s)
Old Post Drive	Roxborough Drive	Monks Passage	Both
Old Upper Middle Road	Oxford Avenue	McCraney Street West	Both
Oliver Place	Oxford Avenue	Oxford Avenue	Both
Onslow Court	McCraney Street West	Its Northerly Limits	Both
Ontario Street	Bronte Road	East Street	Both
Orchard Drive	Woodale Avenue	Burton Road	Both
Oriole Drive	Burton Road	Glen Oak Drive	Both
Orion Court	Over Its Entire Length		Both
Orsett Street	Over Its Entire Length		Both
Osborne Crescent	Culham Street	Culham Street	Both
Osler Court	Great Lakes Boulevard	Its North-Easterly Limits	Both

Amended by By-law: 1985-201; 1986-78; 1987-100; 1988-56; 1989-84; 1989-219; 1990-28; 1991-225; 1991-225; 1991-220; 1992-99; 1993-193; 1993-123; 1993-214; July 1985; April 1986; March 1987; Feb. 1988; May 1991; Sept. 1991; Sept. 1991; Mov. 1991; Mov. 1991; Mov. 1992; June 1993; Aug. 1993; Dec. 1993; 1994-211; 1994-201; 1996-136; 1996-231; 1996-281; 1998-164; 1999-132; 1999-261; 2000-050; 2000-040; 2001-097; Dec. 2013; Aug. 1995; Dec. 1995; April 1996; June 1997; July 1998; Aug. 1999; Dec. 1999; May 2000; Sept. 2000; May 2000; Dec. 2013;

Page No.: 64A Schedule "1"






Column 1 Highway_	Column 2 Location From	Column 3 <u>Location To</u>	Column 4 Side(s)
Osprey Lane	Gulledge Trail	Pinecliff Road	Both
Otter Crescent	Oxford Avenue	Oxford Avenue	Both
Outlook Terrace	Monks Passage	Its Northerly Limits	Both
Overfield Road	Glenfield Road	Waubanoka Way	Both
Overton Place	Overton Place	Richards Crescent	Both
Owlridge Drive	Bingham Road	Waubanoka Way	Both
Oxford Avenue	Its Southerly Limits	River Oaks Boulevard West	Both
Oxlow Drive	Richards Crescent	Oxford Avenue	Both

Page No.: 64B Schedule "1"

Amended by By-law: 1985-201; 1986-78; 1987-100; 1988-66; 1985-84; 1986-219; 1990-28; 1991-225; 1991-225; 1991-226; 1991-270; 1992-99; 1993-102; 1993-123; 1993-123; 1993-214; July 1985; April 1986; March 1987; Feb. 1988; May 1990; Feb. 1990; Feb. 1991; Aug. 1991; Nov. 1991; May 1992; June 1993; Aug. 1993; Dec. 1993; 1994-201; 1994-201; 1995-136; 1995-231; 1995-231; 1996-164; 1999-162; 1999-261; 2000-050; 2000-180; 2002-042; 2013-087; Aug. 1995; Dec. 1995; April 1995; June 1997; July 1998; Aug. 1999; Dec. 1999; May 2000; Sept 2000; May 2002; Dec. 2013;



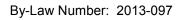


Page No.: 65 Schedule "1"

Both South Service Road West Oak Park Boulevard Gloucester Avenue Its Northerly Limits Its Northerly Limits Abbeywood Drive Deer Park Road Montclair Drive Column 3 Location To Reeves Gate Agram Drive Sewell Drive Esplanade Lakeshore Road East Chatsworth Avenue Roxborough Drive North Ridge Trail Springdale Road Glenashton Drive Bridlewood Trail Queens Avenue Column 2 Location From Trafalgar Road Wyecroft Road Heritage Way Sewell Drive Parkhaven Boulevard Pinted Post Court Palmerston Road Parkglen Avenue Paperbirch Lane Palmer Avenue Parkhurst Drive Pallatine Drive Parkhill Road Parish Lane Park Avenue Pacific Road Column 1 Highway

SCHEDULE "1"
SECTION 5(3)
NO PARKING AT ANYTIME – SIGNS ON DISPLAY

Amended by By-law: 1986-201; 1986-78; 1987-100; 1988-86; 1988-84; 1988-219; 1990-28; 1991-226; 1991-226; 1991-220; 1992-99; 1992-99; 1993-123; 1993-214; July 1985; April 1986; March 1987; Feb. 1988; May 1991; Feb. 1991; Aug. 1991; Sept. 1991; Nov. 1991; May 1992; June 1993; Aug. 1993; Dec. 1993; 1994-115; 1994-201; 1995-136; 1995-231; 1996-68; 1997-106; 1998-164; 1999-132; 1999-261; 2000-050; 2000-180; 2002-042; 2004-115; 2013-097; Aug 1994; Nex; 1994; Aug, 1995; Dec, 1995; April 1995; Dec, 1995; April 1995; Dec, 1995; April 1995; Dec, 1995; April 1995; Dec, 1995; May 2000; Sept. 2000; May 2002; July 2004; Dec, 2013;






Column 1 Highway_	Column 2 Location From	Column 3 <u>Location To</u>	Column 4 Side(s)
Parklane Road	Martindale Avenue	Martindale Avenue	Both
Parkmount Boulevard	Cashey Drive	Milna Drive	Both
Parkridge Crescent	Old Abbey Lane	Old Abbey Lane	Both
Parkside Drive	Glen Oak Drive	Fourth Line	Both
Parkwood Court	Lakeshore Road East	Its Northerly Limits	Both
Parsons Lane	Rushbrooke Drive	Old Colony Road	Both
Patricia Drive	Jeanette Drive	Rebecca Street	Both
Peachtree Lane	Golden Orchard Trail	Westoak Trails Boulevard	Both
Peak Place	Over Its Entire Length		Both
Pearson Drive	North Service Road East	Leighland Avenue	Both
Peartree Circle	Over Its Entire Length		

Amended by By-law: 1985-201; 1986-78; 1987-100; 1988-66; 1989-84; 1989-219; 1990-28; 1991-226; 1991-226; 1991-226; 1991-270; 1992-99; 1993-103; 1993-123; 1993-124; July 1985; April 1986; March 1987; Feb. 1988; May 1991; Aug. 1991; Aug. 1991; May 1992; June 1993; Aug. 1993; Dec. 1993; 1993-214; 1994-211; 1994-211; 1994-115; 1994-201; 1995-136; 1995-231; 1995-231; 1995-166; 1999-166; 1999-166; 1999-166; 1999-166; 1999-166; 1999-166; 1999-166; 1999-166; 1999-166; 1999-166; 1999-166; 1999-166; 1999-166; 1999-166; 1999-166; 1999-166; 1999-166; 1999-166; 1999-166; 1999-166; 1999-166; 1999-166; 1999-166; 1999-166; 1999-166; 1999-166; 1999-166; 1999-166; 1999-166; 1999-166; 1999-166; 1999-166; 1999-166; 1999-166; 1999-166; 1999-166; 1999-166; 1999-166; 1999-166; 1999-166; 1999-166; 1999-166; 1999-166; 1999-166; 1999-166; 1999-166; 1999-166; 1999-166; 1999-166; 1999-166; 1999-166; 1999-166; 1999-166; 1999-166; 1999-166; 1999-166; 1999-166; 1999-166; 1999-166; 1999-166; 1999-166; 1999-166; 1999-166; 1999-166; 1999-166; 1999-166; 1999-166; 1999-166; 1999-166; 1999-166; 1999-166; 1999-166; 1999-166; 1999-166; 1999-166; 1999-166; 1999-166; 1999-166; 1999-166; 1999-166; 1999-166; 1999-166; 1999-166; 1999-166; 1999-166; 1999-166; 1999-166; 1999-166; 1999-166; 1999-166; 1999-166; 1999-166; 1999-166; 1999-166; 1999-166; 1999-166; 1999-166; 1999-166; 1999-166; 1999-166; 1999-166; 1999-166; 1999-166; 1999-166; 1999-166; 1999-166; 1999-166; 1999-166; 1999-166; 1999-166; 1999-166; 1999-166; 1999-166; 1999-166; 1999-166; 1999-166; 1999-166; 1999-166; 1999-166; 1999-166; 1999-166; 1999-166; 1999-166; 1999-166; 1999-166; 1999-166; 1999-166; 1999-166; 1999-166; 1999-166; 1999-166; 1999-166; 1999-166; 1999-166; 1999-166; 1999-166; 1999-166; 1999-166; 1999-166; 1999-166; 1999-166; 1999-166; 1999-166; 1999-166; 1999-166; 1999-166; 1999-166; 1999-166; 1999-166; 1999-166; 1999-166; 1999-166; 1999-166; 1999-166; 1999-166; 1999-166; 1999-166; 1999-166; 1999-166; 1999-166; 1999-166; 1999-166; 1999-166; 1999-166; 1999-166; 1999-166; 1999-166; 1

Page No.: 65A Schedule "1"





Column 1 <u>Highway</u>	Column 2 Location From	Column 3 <u>Location To</u>	Column 4 Side(s)
Pebblestone Court	Glenayr Gate	Its South-Easterly Limits	Both
Peerless Court	McCraney Street West	Its Northerly Limits	Both
Pelee Boulevard	Nipigon Drive	River Oaks Boulevard East	Both
Pell Crescent	Westoak Trails Boulevard	Westoak Trails Boulevard	Both
Pembroke Drive	Miller Road	Upper Middle Road West	Both
Pen Street	Elm Road	River Oaks Boulevard West	Both
Penrose Lane	Rosegate Way	Dalebrook Drive	Both
Pepperbush Place	Over Its Entire Length		Both
Petrie Way	Great Lakes Boulevard	Spring Azure Crescent	Both

Amended by By-law: 1985-201; 1986-78; 1987-100; 1988-56; 1989-84; 1989-219; 1990-28; 1991-226; 1991-226; 1991-226; 1991-226; 1992-306; 1993-123; 1993-124; 1991-120; 1993-214; 1991-120; 1993-121; 1991-120; 1991-120; 1991-120; 1991-120; 1991-120; 1991-120; 1991-120; 1991-120; 1991-120; 1991-120; 1991-120; 1991-120; 1991-120; 1991-120; 1991-120; 1991-120; 1991-120; 1991-120; 1991-120; 1991-120; 1991-120; 1991-120; 1991-120; 1991-120; 1991-120; 1991-120; 1991-120; 1991-120; 1991-120; 1991-120; 1991-120; 1991-120; 1991-120; 1991-120; 1991-120; 1991-120; 1991-120; 1991-120; 1991-120; 1991-120; 1991-120; 1991-120; 1991-120; 1991-120; 1991-120; 1991-120; 1991-120; 1991-120; 1991-120; 1991-120; 1991-120; 1991-120; 1991-120; 1991-120; 1991-120; 1991-120; 1991-120; 1991-120; 1991-120; 1991-120; 1991-120; 1991-120; 1991-120; 1991-120; 1991-120; 1991-120; 1991-120; 1991-120; 1991-120; 1991-120; 1991-120; 1991-120; 1991-120; 1991-120; 1991-120; 1991-120; 1991-120; 1991-120; 1991-120; 1991-120; 1991-120; 1991-120; 1991-120; 1991-120; 1991-120; 1991-120; 1991-120; 1991-120; 1991-120; 1991-120; 1991-120; 1991-120; 1991-120; 1991-120; 1991-120; 1991-120; 1991-120; 1991-120; 1991-120; 1991-120; 1991-120; 1991-120; 1991-120; 1991-120; 1991-120; 1991-120; 1991-120; 1991-120; 1991-120; 1991-120; 1991-120; 1991-120; 1991-120; 1991-120; 1991-120; 1991-120; 1991-120; 1991-120; 1991-120; 1991-120; 1991-120; 1991-120; 1991-120; 1991-120; 1991-120; 1991-120; 1991-120; 1991-120; 1991-120; 1991-120; 1991-120; 1991-120; 1991-120; 1991-120; 1991-120; 1991-120; 1991-120; 1991-120; 1991-120; 1991-120; 1991-120; 1991-120; 1991-120; 1991-120; 1991-120; 1991-120; 1991-120; 1991-120; 1991-120; 1991-120; 1991-120; 1991-120; 1991-120; 1991-120; 1991-120; 1991-120; 1991-120; 1991-120; 1991-120; 1991-120; 1991-120; 1991-120; 1991-120; 1991-120; 1991-120; 1991-120; 1991-120; 1991-120; 1991-120; 1991-120; 1991-120; 1991-120; 1991-120; 1991-120; 1991-120; 1991-120; 1991-120; 1991-120; 1991-120; 1991-120; 1991-120; 1991-120; 1991-120; 1991-120; 1991-120; 1


Page No.: 65B Schedule "1"

Both

Its Easterly Limits

Parkhill Road

Pettit Court

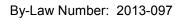




Column 1 Highway	Column 2 Location From	Column 3 Location To	Column 4 Side(s)
Pacific Road	Wyecroft Road	South Service Road West	Both
Pinted Post Court	Roxborough Drive	Its Northerly Limits	Both
Pallatine Drive	Sewell Drive	Montclair Drive	Both
Paperbirch Lane	Bridlewood Trail	Abbeywood Drive	Both
Palmer Avenue	Trafalgar Road	Gloucester Avenue	Both
Palmerston Road	North Ridge Trail	Agram Drive	Both
Parish Lane	Heritage Way	Reeves Gate	Both
Park Avenue	Lakeshore Road East	Esplanade	Both
Parkglen Avenue	Springdale Road	Its Northerly Limits	Both
Parkhaven Boulevard	Glenashton Drive	Oak Park Boulevard	Both
Parkhill Road	Queens Avenue	Sewell Drive	Both
Parkhurst Drive	Chatsworth Avenue	Deer Park Road	Both

Amended by By-law: 1985-201; 1986-78; 1987-100; 1988-68; 1986-84; 1988-219; 1990-28; 1991-225; 1991-225; 1991-226; 1991-220; 1992-99; 1993-198; 1993-123; 1993-214; July 1985; April 1986; March 1987; Feb. 1988; May 1990; Feb. 1990; Feb. 1991; Aug. 1991; Nov. 1991; May 1992; June 1993; Aug 1993; Dec. 1993; 1994-201; 1994-201; 1996-136; 1996-231; 1996-231; 1999-181; 1998-181; 1996-231; 1996-231; 1999-231; 1999-331; 1996-331; 1996-331; 1996-331; 1996-331; 1999-331; 1999-331; 1999-331; 1999-331; 1999-331; 1999-331; 1999-331; 1999-331; 1999-331; 1999-331; 1999-331; 1999-331; 1999-331; 1999-331; 1999-331; 1999-331; 1999-331; 1999-331; 1999-331; 1999-331; 1999-331; 1999-331; 1999-331; 1999-331; 1999-331; 1999-331; 1999-331; 1999-331; 1999-331; 1999-331; 1999-331; 1999-331; 1999-331; 1999-331; 1999-331; 1999-331; 1999-331; 1999-331; 1999-331; 1999-331; 1999-331; 1999-331; 1999-331; 1999-331; 1999-331; 1999-331; 1999-331; 1999-331; 1999-331; 1999-331; 1999-331; 1999-331; 1999-331; 1999-331; 1999-331; 1999-331; 1999-331; 1999-331; 1999-331; 1999-331; 1999-331; 1999-331; 1999-331; 1999-331; 1999-331; 1999-331; 1999-331; 1999-331; 1999-331; 1999-331; 1999-331; 1999-331; 1999-331; 1999-331; 1999-331; 1999-331; 1999-331; 1999-331; 1999-331; 1999-331; 1999-331; 1999-331; 1999-331; 1999-331; 1999-331; 1999-331; 1999-331; 1999-331; 1999-331; 1999-331; 1999-331; 1999-331; 1999-331; 1999-331; 1999-331; 1999-331; 1999-331; 1999-331; 1999-331; 1999-331; 1999-331; 1999-331; 1999-331; 1999-331; 1999-331; 1999-331; 1999-331; 1999-331; 1999-331; 1999-331; 1999-331; 1999-331; 1999-331; 1999-331; 1999-331; 1999-331; 1999-331; 1999-331; 1999-331; 1999-331; 1999-331; 1999-331; 1999-331; 1999-331; 1999-331; 1999-331; 1999-331; 1999-331; 1999-331; 1999-331; 1999-331; 1999-331; 1999-331; 1999-331; 1999-331; 1999-331; 1999-331; 1999-331; 1999-331; 1999-331; 1999-331; 1999-331; 1999-331; 1999-331; 1999-331; 1999-331; 1999-331; 1999-331; 1999-331; 1999-331; 1999-331; 1999-331; 1999-331; 1999-331; 1999-331; 1999-331; 1999-331; 1999-331; 1999-331;

Page No.: 65 Schedule "1"






Column 1 Highway_	Column 2 Location From	Column 3 <u>Location To</u>	Column 4 Side(s)
Parklane Road	Martindale Avenue	Martindale Avenue	Both
Parkmount Boulevard	Cashey Drive	Milna Drive	Both
Parkridge Crescent	Old Abbey Lane	Old Abbey Lane	Both
Parkside Drive	Glen Oak Drive	Fourth Line	Both
Parkwood Court	Lakeshore Road East	Its Northerly Limits	Both
Parsons Lane	Rushbrooke Drive	Old Colony Road	Both
Patricia Drive	Jeanette Drive	Rebecca Street	Both
Peachtree Lane	Golden Orchard Trail	Westoak Trails Boulevard	Both
Peak Place	Over Its Entire Length		Both
Pearson Drive	North Service Road East	Leighland Avenue	Both
Peartree Circle	Over Its Entire Length		

Amended by By-law: 1985-201; 1986-78; 1987-100; 1988-66; 1989-84; 1989-219; 1990-28; 1991-226; 1991-226; 1991-226; 1991-270; 1992-99; 1993-103; 1993-123; 1993-124; July 1985; April 1986; March 1987; Feb. 1988; May 1991; Aug. 1991; Aug. 1991; May 1992; June 1993; Aug. 1993; Dec. 1993; 1993-214; 1994-211; 1994-211; 1994-115; 1994-201; 1995-136; 1995-231; 1995-231; 1995-166; 1999-166; 1999-166; 1999-166; 1999-166; 1999-166; 1999-166; 1999-166; 1999-166; 1999-166; 1999-166; 1999-166; 1999-166; 1999-166; 1999-166; 1999-166; 1999-166; 1999-166; 1999-166; 1999-166; 1999-166; 1999-166; 1999-166; 1999-166; 1999-166; 1999-166; 1999-166; 1999-166; 1999-166; 1999-166; 1999-166; 1999-166; 1999-166; 1999-166; 1999-166; 1999-166; 1999-166; 1999-166; 1999-166; 1999-166; 1999-166; 1999-166; 1999-166; 1999-166; 1999-166; 1999-166; 1999-166; 1999-166; 1999-166; 1999-166; 1999-166; 1999-166; 1999-166; 1999-166; 1999-166; 1999-166; 1999-166; 1999-166; 1999-166; 1999-166; 1999-166; 1999-166; 1999-166; 1999-166; 1999-166; 1999-166; 1999-166; 1999-166; 1999-166; 1999-166; 1999-166; 1999-166; 1999-166; 1999-166; 1999-166; 1999-166; 1999-166; 1999-166; 1999-166; 1999-166; 1999-166; 1999-166; 1999-166; 1999-166; 1999-166; 1999-166; 1999-166; 1999-166; 1999-166; 1999-166; 1999-166; 1999-166; 1999-166; 1999-166; 1999-166; 1999-166; 1999-166; 1999-166; 1999-166; 1999-166; 1999-166; 1999-166; 1999-166; 1999-166; 1999-166; 1999-166; 1999-166; 1999-166; 1999-166; 1999-166; 1999-166; 1999-166; 1999-166; 1999-166; 1999-166; 1999-166; 1999-166; 1999-166; 1999-166; 1999-166; 1999-166; 1999-166; 1999-166; 1999-166; 1999-166; 1999-166; 1999-166; 1999-166; 1999-166; 1999-166; 1999-166; 1999-166; 1999-166; 1999-166; 1999-166; 1999-166; 1999-166; 1999-166; 1999-166; 1999-166; 1999-166; 1999-166; 1999-166; 1999-166; 1999-166; 1999-166; 1999-166; 1999-166; 1999-166; 1999-166; 1999-166; 1999-166; 1999-166; 1999-166; 1999-166; 1999-166; 1999-166; 1999-166; 1999-166; 1999-166; 1999-166; 1999-166; 1999-166; 1999-166; 1999-166; 1999-166; 1999-166; 1999-166; 1

Page No.: 65A Schedule "1"






Column 1 <u>Highway</u>	Column 2 <u>Location From</u>	Column 3 <u>Location To</u>	Column 4 Side(s)
Pebblestone Court	Glenayr Gate	Its South-Easterly Limits	Both
Peerless Court	McCraney Street West	Its Northerly Limits	Both
Pelee Boulevard	Nipigon Drive	River Oaks Boulevard East	Both
Pell Crescent	Westoak Trails Boulevard	Westoak Trails Boulevard	Both
Pembroke Drive	Miller Road	Upper Middle Road West	Both
Pen Street	Elm Road	River Oaks Boulevard West	Both
Penrose Lane	Rosegate Way	Dalebrook Drive	Both
Pepperbush Place	Over Its Entire Length		Both
Petrie Way	Great Lakes Boulevard	Spring Azure Crescent	Both
Pettit Court	Parkhill Road	Its Easterly Limits	Both

Amended by By-law: 1985-201; 1986-78; 1987-100; 1988-66; 1989-84; 1989-219; 1990-28; 1991-225; 1991-226; 1991-270; 1992-99; 1993-103; 1993-123; 1993-123; 1993-123; 1993-123; 1993-123; 1993-123; 1993-123; 1993-136; 1993-123; 1993-136; 1993-136; 1995-231; 1995-231; 1995-231; 1995-231; 1995-231; 1995-331; 1995-331; 1995-331; 1995-331; 1995-331; 1995-331; 1995-331; 1995-331; 1995-331; 1995-331; 1995-331; 1995-331; 1995-331; 1995-331; 1995-331; 1995-331; 1995-331; 1995-331; 1995-331; 1995-331; 1995-331; 1995-331; 1995-331; 1995-331; 1995-331; 1995-331; 1995-331; 1995-331; 1995-331; 1995-331; 1995-331; 1995-331; 1995-331; 1995-331; 1995-331; 1995-331; 1995-331; 1995-331; 1995-331; 1995-331; 1995-331; 1995-331; 1995-331; 1995-331; 1995-331; 1995-331; 1995-331; 1995-331; 1995-331; 1995-331; 1995-331; 1995-331; 1995-331; 1995-331; 1995-331; 1995-331; 1995-331; 1995-331; 1995-331; 1995-331; 1995-331; 1995-331; 1995-331; 1995-331; 1995-331; 1995-331; 1995-331; 1995-331; 1995-331; 1995-331; 1995-331; 1995-331; 1995-331; 1995-331; 1995-331; 1995-331; 1995-331; 1995-331; 1995-331; 1995-331; 1995-331; 1995-331; 1995-331; 1995-331; 1995-331; 1995-331; 1995-331; 1995-331; 1995-331; 1995-331; 1995-331; 1995-331; 1995-331; 1995-331; 1995-331; 1995-331; 1995-331; 1995-331; 1995-331; 1995-331; 1995-331; 1995-331; 1995-331; 1995-331; 1995-331; 1995-331; 1995-331; 1995-331; 1995-331; 1995-331; 1995-331; 1995-331; 1995-331; 1995-331; 1995-331; 1995-331; 1995-331; 1995-331; 1995-331; 1995-331; 1995-331; 1995-331; 1995-331; 1995-331; 1995-331; 1995-331; 1995-331; 1995-331; 1995-331; 1995-331; 1995-331; 1995-331; 1995-331; 1995-331; 1995-331; 1995-331; 1995-331; 1995-331; 1995-331; 1995-331; 1995-331; 1995-331; 1995-331; 1995-331; 1995-331; 1995-331; 1995-331; 1995-331; 1995-331; 1995-331; 1995-331; 1995-331; 1995-331; 1995-331; 1995-331; 1995-331; 1995-331; 1995-331; 1995-331; 1995-331; 1995-331; 1995-331; 1995-331; 1995-331; 1995-331; 1995-331; 1995-331; 1995-331; 1995-331; 1995-331; 1995-331; 1995-331; 1995-331; 1995-331; 1995-331; 19

Page No.: 65B Schedule "1"





Column 4 Side(s)	
Column 3 <u>Location To</u>	
Column 2 <u>Location From</u>	

Page No.: 66A Schedule "1"

Both

Both

Bayshire Drive Glenashton Drive

Valleybrook Drive

Bayshire Drive

Pinevalley Crescent

Pineview Drive

Both

Over Its Entire Length

Both

Its Westerly Limits
Its Westerly Limits
Warwick Avenue

Both

Both

Devon Road Burton Road

Lakeshore Road East

Proudfoot Trail Oakhaven Drive

Pine Glen Road


Column 1 Highway Pinecliff Road

Mary Street

Pinegrove Road Pinehurst Drive Southview Road

Pineland Avenue Pinery Crescent Amended by By-law: 1985-201; 1986-78; 1887-100; 1988-66; 1889-84; 1989-219; 1990-28; 1991-226; 1991-226; 1991-220; 1992-99; 1992-99; 1993-123; 1993-1214; July 1985; April 1986; March 1987; Feb. 1988; May 1990; Feb. 1990; Feb. 1990; Feb. 1991; Aug. 1991; Nov. 1991; May 1992; June 1993; Aug. 1993; Dec. 1993; 1994-115; 1994-201; 1995-138; 1995-231; 1995-58; 1997-106; 1998-132; 1999-132; 1999-261; 2000-060; 2000-180; 2002-042; 2005-074; 2013-097; Aug 1994; Nov 1994; Aug 1994; Aug 1999; Dec, 1995; Dec, 1995; Dec, 1995; Dec, 2013; Dec, 201

Page 31






Page No.: 66B Schedule "1"

Both Winston Churchill Boulevard Montrose Abbey Drive Dundas Street West Its Northerly Limits Its Southerly Limits Valleyridge Drive Woodridge Way Stratford Road Column 3 Location To Pilgrims Way Pilgrims Way Poplar Drive Bristol Circle (Westerly Intersection) King's College Drive Its Southerly Limits Valleyridge Drive Ravineview Way Column 2 Location From Chartwell Road Lavander Lane Maitland Road Heritage Way Pipers Green Pilgrims Way Potters Wheel Crescent Pinewood Avenue Postmaster Drive Portree Crescent Pondview Place Pineway Court Pipers Greeen Plymouth Drive Playter Place Poplar Drive Pond Road Column 1 Highway

SCHEDULE "1"
SECTION 5(3)
NO PARKING AT ANYTIME – SIGNS ON DISPLAY

Amended by By-law 1985-201; 1986-78; 1987-100; 1988-86; 1989-84; 1989-219; 1990-28; 1991-226; 1991-226; 1991-270; 1992-99; 1993-106; 1993-121; 1993-121; 1993-214; 1993-214; 1993-214; 1993-214; 1993-214; 1993-214; 1993-214; 1993-214; 1993-214; 1993-214; 1993-214; 1993-214; 1993-214; 1993-214; 1993-214; 1993-214; 1993-214; 1993-214; 1993-214; 1993-214; 1993-214; 1993-214; 1993-214; 1993-214; 1993-214; 1993-214; 1993-214; 1993-214; 1993-214; 1993-214; 1993-214; 1993-214; 1993-214; 1993-214; 1993-214; 1993-214; 1993-214; 1993-214; 1993-214; 1993-214; 1993-214; 1993-214; 1993-214; 1993-214; 1993-214; 1993-214; 1993-214; 1993-214; 1993-214; 1993-214; 1993-214; 1993-214; 1993-214; 1993-214; 1993-214; 1993-214; 1993-214; 1993-214; 1993-214; 1993-214; 1993-214; 1993-214; 1993-214; 1993-214; 1993-214; 1993-214; 1993-214; 1993-214; 1993-214; 1993-214; 1993-214; 1993-214; 1993-214; 1993-214; 1993-214; 1993-214; 1993-214; 1993-214; 1993-214; 1993-214; 1993-214; 1993-214; 1993-214; 1993-214; 1993-214; 1993-214; 1993-214; 1993-214; 1993-214; 1993-214; 1993-214; 1993-214; 1993-214; 1993-214; 1993-214; 1993-214; 1993-214; 1993-214; 1993-214; 1993-214; 1993-214; 1993-214; 1993-214; 1993-214; 1993-214; 1993-214; 1993-214; 1993-214; 1993-214; 1993-214; 1993-214; 1993-214; 1993-214; 1993-214; 1993-214; 1993-214; 1993-214; 1993-214; 1993-214; 1993-214; 1993-214; 1993-214; 1993-214; 1993-214; 1993-214; 1993-214; 1993-214; 1993-214; 1993-214; 1993-214; 1993-214; 1993-214; 1993-214; 1993-214; 1993-214; 1993-214; 1993-214; 1993-214; 1993-214; 1993-214; 1993-214; 1993-214; 1993-214; 1993-214; 1993-214; 1993-214; 1993-214; 1993-214; 1993-214; 1993-214; 1993-214; 1993-214; 1993-214; 1993-214; 1993-214; 1993-214; 1993-214; 1993-214; 1993-214; 1993-214; 1993-214; 1993-214; 1993-214; 1993-214; 1993-214; 1993-214; 1993-214; 1993-214; 1993-214; 1993-214; 1993-214; 1993-214; 1993-214; 1993-214; 1993-214; 1993-214; 1993-214; 1993-214; 1993-214; 1993-214; 1993-214; 1993-214; 1993-214; 1993-214; 1993-214; 1993-214; 1993-214; 1993-214; 1993-214; 199 1994-115; 1994-201; 1995-136; 1995-231; 1995-68; 1997-106; 1998-164; 1998-132; 1999-261; 2000-060; 2000-180; 2002-042; 2009-113; 2010-138; 2013-097; Aug. 1994; Nov. 1994; Aug. 1995; Dec. 1995; Dec. 1995; Aug. 1995; Dec. 1995; Aug. 2010; Dec. 2013

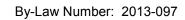




Column 1 <u>Highway</u>	Column 2 Location From	Column 3 <u>Location To</u>	Column 4 Side(s)
Presquille Drive	Arrowhead Road	Wasaga Drive	Both
Prince Charles Drive	Bartos Drive	St. Augustine Drive	Both
Prince John Circle	Kingsway Drive	Kingsway Drive	Both
Prince Michael Drive	North Ridge Trail	Dundas Street	Both
Princess Anne Court	Prince Charles Drive	Its Northerly Limits	Both
Princess Royal Court	Princess Royal Court	McCraney Street West	Both
Princeton Crescent	Martindale Avenue	Martindale Avenue	Both
Progress Court	Its Southerly Limits	South Service Road West	Both
Proudfoot Trail	Westoak Trails Boulevard	Dundas Street West	Both
Providence Road	Over Its Entire Length		Both

Amended by By-law: 1986-201; 1986-78; 1987-100; 1988-68; 1989-84; 1989-219; 1990-28; 1991-226; 1991-226; 1991-220; 1992-399; 1993-106; 1993-123; 1993-121; 1993-214; July 1985; April 1986; March 1987; Feb. 1988; May 1889; Sept. 1990; Feb. 1990; Feb. 1991; Aug. 1991; Aug. 1992; June 1993; Aug. 1993; Dec. 1993; Dec. 1993; Dec. 1993; July 1994; Aug. 1995; Aug. 1995; April 1996; Aug. 1995; Aug. 1999; Aug. 1999; Aug. 1999; Aug. 1995; April 1996; April

Page No∴67A Schedule "1"





Page No: 88

SCHEDULE "3"

NON-CONNECTING LINK - (Cont'd)

SECTION 5(4) (b)


NO PARKING FOR RESTRICTED TIMES - SIGNS ON DISPLAY

Column 6 Period of Time	No Parking at Anytime during this period	No Parking at Anytime during this period	No Parking at Anytime during this period	No Parking at Anytime during this period	No Parking at Anytime during this period	No Parking at Anytime during this period	No Parking at Anytime During this period
Column 5 Time(s) or Day(s)	Monday to Friday 8:00 a.m. to 5:00 p.m.	Monday to Friday 8:00 a.m. to 5:00 p.m.	Monday to Friday 8:00 a.m. to 5:00 p.m.	Monday to Friday 8:00 a.m. to 5:00 p.m.	Monday to Friday 8:00 a.m. to 5:00 p.m.	Monday to Sunday 8:00 a.m. to 5:00 p.m.	Monday to Friday 8:00 a.m. to 5:00 p.m.
Column Time(s)	Monday 8:00 a.n	Monday 8:00 a.n	Monday 8:00 a.n	Monday 8:00 a.n	Monday 8:00 a.n	Monday 8:00 a.n	Monday 8:00 a.n
Column 4 Side(s)	Both	Both	East	Both	Both	Both	Both
<u>Column 3</u> <u>Location To</u>	Pineview Drive	Its Westerly Limits	Moorecroft Road	Constance Drive	Duncan Road	Nottinghill Gate	Winterbourne Drive
Column 2 Location From	Grosvenor Street	Morrison Heights Drive	New Central School Driveway	Duncan Road	Devon Road	Monastery Drive	Kingsway Drive
Column 1 Highway	Ballantry Road	Balmoral Place	Balsam Drive	Bellwood Avenue	Bentley Road	Birchcliff Drive	Bishopstoke Way

Schedule "3" - 88 -

1986-78; 1990-28; 1992-99; 1993-123; 1994-115; 2013-097; Apr. 1986; Feb. 1990; May 1992; Aug. 1993; Aug. 1994; Dec. 2013;

Amended by By-law; 1985-201; July 1985;






SCHEDULE "6" SECTION 5(9)(v) NO STOPPING AT ANYTIME – SIGNS ON DISPLAY

Column 1 <u>Highway</u>	Column 2 <u>Location From</u>	Column 3 <u>Location To</u>	Column 4 Side(s)
Nadia Place	Miller Road	Its Northerly Limits	Both
Napier Crescent	Sewell Drive	Sewell Drive	Both
Nautical Boulevard	Great Lakes Boulevard	Great Lakes Boulevard	Both
Navy Street	Lake Ontario	Its Northerly Limits	Both
Nelson Street	Lake Ontario	Hixon Street	Both
Nena Crescent	Over Its Entire Length		Both
Nettlecreek Crescent	Dashwood Drive	Dashwood Drive	Roth

Page No.: 136C Schedule "6"

Amended by By-law: 1985-201; 1986-78; 1987-100; 1988-56; 1989-84; 1989-219; 1990-28; 1990-224; 1991-426; 1991-426; 1991-270; 1992-99; 1992-184; 1993-106; 1991-484; 1993-1985; Amil 1985; Amil 1986; March 1997; Feb. 1988; May 1992; Sept. 1990; Sept. 1990; Sept. 1990; Feb. 1991; Aug. 1991; Nov. 1991; May 1992; Aug. 1992; June 1993;

1993-116; (1993-123; 1993-214; (1994-115; (1994-201; 1995-138; (1995-138; 1995-8; (1997-106; (1998-164; 1999-132; (1999-261; 2000-360; 2002-042; 2009-042; 2009-043; 2009-043; 2009-043; 2009-043; 2009-043; 2009-043; 2009-043; 2009-043; 2009-043; 2009-043; 2009-043; 2009-043; 2009-043; 2009-043; 2009-043; 2009-043; 2009-043; 2009-043; 2009-043; 2009-043; 2009-043; 2009-043; 2009-043; 2009-043; 2009-043; 2009-043; 2009-043; 2009-043; 2009-043; 2009-043; 2009-043; 2009-043; 2009-043; 2009-043; 2009-043; 2009-043; 2009-043; 2009-043; 2009-043; 2009-043; 2009-043; 2009-043; 2009-043; 2009-043; 2009-043; 2009-043; 2009-043; 2009-043; 2009-043; 2009-043; 2009-043; 2009-043; 2009-043; 2009-043; 2009-043; 2009-043; 2009-043; 2009-043; 2009-043; 2009-043; 2009-043; 2009-043; 2009-043; 2009-043; 2009-043; 2009-043; 2009-043; 2009-043; 2009-043; 2009-043; 2009-043; 2009-043; 2009-043; 2009-043; 2009-043; 2009-043; 2009-043; 2009-043; 2009-043; 2009-043; 2009-043; 2009-043; 2009-043; 2009-043; 2009-043; 2009-043; 2009-043; 2009-043; 2009-043; 2009-043; 2009-043; 2009-043; 2009-043; 2009-043; 2009-043; 2009-043; 2009-043; 2009-043; 2009-043; 2009-043; 2009-043; 2009-043; 2009-043; 2009-043; 2009-043; 2009-043; 2009-043; 2009-043; 2009-043; 2009-043; 2009-043; 2009-043; 2009-043; 2009-043; 2009-043; 2009-043; 2009-043; 2009-043; 2009-043; 2009-043; 2009-043; 2009-043; 2009-043; 2009-043; 2009-043; 2009-043; 2009-043; 2009-043; 2009-043; 2009-043; 2009-043; 2009-043; 2009-043; 2009-043; 2009-043; 2009-043; 2009-043; 2009-043; 2009-043; 2009-043; 2009-043; 2009-043; 2009-043; 2009-043; 2009-043; 2009-043; 2009-043; 2009-043; 2009-043; 2009-043; 2009-043; 2009-043; 2009-043; 2009-043; 2009-043; 2009-043; 2009-043; 2009-043; 2009-043; 2009-043; 2009-043; 2009-043; 2009-043; 2009-043; 2009-043; 2009-043; 2009-043; 2009-043; 2009-043; 2009-043; 2009-043; 2009-043; 2009-043; 2009-043; 2009-043; 2009-043; 2009-043; 2009-043; 2009-043; 2009-043; 2009-043; 2009-043; 2009-043; 2009-043; 2009-043; 2009-043; 2009-043; 2009-043; 2009-043; 2





SCHEDULE "6" SECTION 5(9)(v) NO STOPPING AT ANYTIME – SIGNS ON DISPLAY

Column 1 Highway_	Column 2 Location From	Column 3 <u>Location To</u>	Column 4 Side(s)
New Wood Drive	Howell Road	River Glen Boulevard	Both
Newcastle Crescent	Pine Glen Road	Pine Glen Road	Both
Newton Road	Ridge Drive	Sewell Drive	Both
Neyagawa Boulevard	Upper Middle Road West	Its Northerly Limits	Both

Both Both

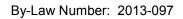
Westoak Trails Boulevard Morning Dove Drive

Ravineview Way Sandpiper Road

Nightingale Way Nichols Drive

Page No.: 136D Schedule "6"

1993 - 106 ; 1993-116 ; 1993-124 ; 1994-214 ; 1994-101 ; 1994-101 ; 1995-138 ; 1995-68 ; 1997-106 ; 1998-164 ; 1999-132 ; 1999-261 ; 2000-050; 2000-180; 2002-042 ; June 1993 ; July 1993 ; Aug. 1993 ; Dec. 1993 ; Aug. 1994 ; Nov. 1994 ; Aug. 1995, Dec. 1995, April 1996 ; June 1997 ; July 1998, Aug. 1999, Dec. 1999, May 2000; Sept. 2000; May 2002; Dec. 1997 ; Dec. 2013; Dec Amended by By-law: 1885-201; 1986-78 ; 1987-100; 1988-66; 1989-219; 1990-28; 1990-201; 1990-224; 1991-225; 1991-225; 1991-225; 1991-225; 1991-225; 1991-225; 1991-225; 1991-225; 1991-225; 1991-225; 1991-225; 1991-225; 1991-225; 1991-225; 1991-225; 1991-225; 1991-225; 1991-225; 1991-225; 1991-225; 1991-225; 1991-225; 1991-225; 1991-225; 1991-225; 1991-225; 1991-225; 1991-225; 1991-225; 1991-225; 1991-225; 1991-225; 1991-225; 1991-225; 1991-225; 1991-225; 1991-225; 1991-225; 1991-225; 1991-225; 1991-225; 1991-225; 1991-225; 1991-225; 1991-225; 1991-225; 1991-225; 1991-225; 1991-225; 1991-225; 1991-225; 1991-225; 1991-225; 1991-225; 1991-225; 1991-225; 1991-225; 1991-225; 1991-225; 1991-225; 1991-225; 1991-225; 1991-225; 1991-225; 1991-225; 1991-225; 1991-225; 1991-225; 1991-225; 1991-225; 1991-225; 1991-225; 1991-225; 1991-225; 1991-225; 1991-225; 1991-225; 1991-225; 1991-225; 1991-225; 1991-225; 1991-225; 1991-225; 1991-225; 1991-225; 1991-225; 1991-225; 1991-225; 1991-225; 1991-225; 1991-225; 1991-225; 1991-225; 1991-225; 1991-225; 1991-225; 1991-225; 1991-225; 1991-225; 1991-225; 1991-225; 1991-225; 1991-225; 1991-225; 1991-225; 1991-225; 1991-225; 1991-225; 1991-225; 1991-225; 1991-225; 1991-225; 1991-225; 1991-225; 1991-225; 1991-225; 1991-225; 1991-225; 1991-225; 1991-225; 1991-225; 1991-225; 1991-225; 1991-225; 1991-225; 1991-225; 1991-225; 1991-225; 1991-225; 1991-225; 1991-225; 1991-225; 1991-225; 1991-225; 1991-225; 1991-225; 1991-225; 1991-225; 1991-225; 1991-225; 1991-225; 1991-225; 1991-225; 1991-225; 1991-225; 1991-225; 1991-225; 1991-225; 1991-225; 1991-225; 1991-225; 1991-225; 1991-225; 1991-225; 1991-225; 1991-225; 1991-225; 1991-225; 1991-225; 1991-225; 1991-225; 1991-225; 1991-225; 1991-225; 1991-225; 1991-225; 1991-225; 1991-225; 1991-225; 1991-225; 1991-225; 1991-225; 1991-225; 1991-225; 1991-225; 1991-225; 1991-225; 1991-225; 1991-225; 1991-225; 1991-225; 1991-225; 1991-225; 1991-225; 1991-225; 1991-225; 1991-225; 1991-225; 1991-225; 1991-225; 1991-225; 1991-225; 1991-225; 1991-225; 1991-225;






Column 1 Highway	Column 2 <u>Location From</u>	Column 3 <u>Location To</u>	Column 4 Side(s)
Normandy Place	Its Easterly Limits	Kerr Street	Both
North Forster Park Drive	River Side Drive	Forster Park Drive	Both
North Park Boulevard	Neyagawa Boulevard	Its Easterly Limits	Both
North Ridge Trail	Postridge Drive	Glenashton Drive	Both
North Service Road East	Sixth Line	Upper Middle Road East	Both
North Service Road West	Q.E.W./Kerr Street/WB Off Ramp	Burloak Road	Both
Northwood Drive	Maidstone Crescent	Old Abbey Lane	Both
Notley Crescent	Montrose Abbey Drive	Montrose Abbey Drive	Both
Nottinghill Gate	North Service Road West	Upper Middle Road West	Both
Nottingham Drive	Princeton Crescent	Martindale Avenue	Both

1993 -106; June 1993; Amended by By-law; 1985-201; 1986-78 ; 1987-100; 1988-56 ; 1988-54 ; 1989-219; 1990-28 ; 1990-201; 1990-224; 1991-425; 1991-225; 1991-270; 1991-270; 1992-99 ; 1992-194; July 1985, April 1986; March 1987; Feb. 1988; May 1989; Sept. 1990; Sept. 199

Page No.: 137 Schedule "6"

1993-116 ; 1993-123 ; 1993-214 ;1994-115 ;1994-201 ; 1995-136 ; 1995-231 ; 1996-58 ; 1997-105 ; 1998-164 ; 1999-132 ; 1999-122 ; 1999-125 ; 2000-150; 2000-180; 2002-042 ; 2009-113; July 1998 ; Aug. 1993 ; Dec. 1993 ; Aug. 1994 ; Aug. 1994 ; Aug. 1995 ; Dec. 1995 ; Aug. 1995 ; Aug. 1995 ; Dec. 1999 ; Aug. 1994 ; Aug. 1995 ; Dec. 1995 ; Aug. 1995 ; Aug.






Column 1 Highway	Column 2 Location From	Column 3 Location To	Column 4 Side(s)
Oak Bliss Crescent	Glen Valley Road	Glen Valley Road	Both
Oak Hollow	Glen Valley Road	Oak Bliss Crescent	Both
Oak Meadow Road	Friars Court	Monks Passage	Both
Oak Park Boulevard	Trafalgar Road	Dundas Street East	Both
Oak Springs Road	Upper Middle Road East	River Oaks Boulevard East	Both
Oak Walk Drive	Oak Walk Drive	Taunton Road	Both
Oakdale Drive	Oxford Avenue	Its Easterly Limits	Both
Oakery Woods Place	Oakery Woods Place	Nottinghill Gate	Both
Oakhaven Drive	Westoak Trails Boulevard	Pine Glen Road	Both
Oakhill Drive	Colchester Drive	Maple Grove Drive	Both

Page No.: 137A Schedule "6" Amended by By-law: 1985-201; 1986-78 ; 1987-100; 1988-56; 1989-219; 1980-201; 1990-221; 1991-225; 1991-225; 1991-225; 1991-225; 1991-225; 1991-225; 1991-225; 1991-225; 1991-225; 1991-225; 1991-225; 1991-225; 1991-225; 1991-225; 1991-225; 1991-225; 1991-225; 1991-225; 1991-225; 1991-225; 1991-225; 1991-225; 1991-225; 1991-225; 1991-225; 1991-225; 1991-225; 1991-225; 1991-225; 1991-225; 1991-225; 1991-225; 1991-225; 1991-225; 1991-225; 1991-225; 1991-225; 1991-225; 1991-225; 1991-225; 1991-225; 1991-225; 1991-225; 1991-225; 1991-225; 1991-225; 1991-225; 1991-225; 1991-225; 1991-225; 1991-225; 1991-225; 1991-225; 1991-225; 1991-225; 1991-225; 1991-225; 1991-225; 1991-225; 1991-225; 1991-225; 1991-225; 1991-225; 1991-225; 1991-225; 1991-225; 1991-225; 1991-225; 1991-225; 1991-225; 1991-225; 1991-225; 1991-225; 1991-225; 1991-225; 1991-225; 1991-225; 1991-225; 1991-225; 1991-225; 1991-225; 1991-225; 1991-225; 1991-225; 1991-225; 1991-225; 1991-225; 1991-225; 1991-225; 1991-225; 1991-225; 1991-225; 1991-225; 1991-225; 1991-225; 1991-225; 1991-225; 1991-225; 1991-225; 1991-225; 1991-225; 1991-225; 1991-225; 1991-225; 1991-225; 1991-225; 1991-225; 1991-225; 1991-225; 1991-225; 1991-225; 1991-225; 1991-225; 1991-225; 1991-225; 1991-225; 1991-225; 1991-225; 1991-225; 1991-225; 1991-225; 1991-225; 1991-225; 1991-225; 1991-225; 1991-225; 1991-225; 1991-225; 1991-225; 1991-225; 1991-225; 1991-225; 1991-225; 1991-225; 1991-225; 1991-225; 1991-225; 1991-225; 1991-225; 1991-225; 1991-225; 1991-225; 1991-225; 1991-225; 1991-225; 1991-225; 1991-225; 1991-225; 1991-225; 1991-225; 1991-225; 1991-225; 1991-225; 1991-225; 1991-225; 1991-225; 1991-225; 1991-225; 1991-225; 1991-225; 1991-225; 1991-225; 1991-225; 1991-225; 1991-225; 1991-225; 1991-225; 1991-225; 1991-225; 1991-225; 1991-225; 1991-225; 1991-225; 1991-225; 1991-225; 1991-225; 1991-225; 1991-225; 1991-225; 1991-225; 1991-225; 1991-225; 1991-225; 1991-225; 1991-225; 1991-225; 1991-225; 1991-225; 1991-225; 1991-225; 1991-225; 1991-225; 1991-225; 1991-225; 1991-225; 1991-225

1993 -106 ; 1993-116 ; 1993-121 ; 1994-214 ; 1994-115 ; 1994-201 ; 1995-136 ; 1995-231 ; 1995-58 ; 1997-106 ; 1995-164 ; 1999-132 ; 1999-261 ; 2000-160 ; 2000-160 ; 2000-160 ; 2000-160 ; 2000-160 ; 2000-160 ; 2000-160 ; 2000-160 ; 2000-160 ; 2000-160 ; 2000-160 ; 2000-160 ; 2000-160 ; 2000-160 ; 2000-160 ; 2000-160 ; 2000-160 ; 2000-160 ; 2000-160 ; 2000-160 ; 2000-160 ; 2000-160 ; 2000-160 ; 2000-160 ; 2000-160 ; 2000-160 ; 2000-160 ; 2000-160 ; 2000-160 ; 2000-160 ; 2000-160 ; 2000-160 ; 2000-160 ; 2000-160 ; 2000-160 ; 2000-160 ; 2000-160 ; 2000-160 ; 2000-160 ; 2000-160 ; 2000-160 ; 2000-160 ; 2000-160 ; 2000-160 ; 2000-160 ; 2000-160 ; 2000-160 ; 2000-160 ; 2000-160 ; 2000-160 ; 2000-160 ; 2000-160 ; 2000-160 ; 2000-160 ; 2000-160 ; 2000-160 ; 2000-160 ; 2000-160 ; 2000-160 ; 2000-160 ; 2000-160 ; 2000-160 ; 2000-160 ; 2000-160 ; 2000-160 ; 2000-160 ; 2000-160 ; 2000-160 ; 2000-160 ; 2000-160 ; 2000-160 ; 2000-160 ; 2000-160 ; 2000-160 ; 2000-160 ; 2000-160 ; 2000-160 ; 2000-160 ; 2000-160 ; 2000-160 ; 2000-160 ; 2000-160 ; 2000-160 ; 2000-160 ; 2000-160 ; 2000-160 ; 2000-160 ; 2000-160 ; 2000-160 ; 2000-160 ; 2000-160 ; 2000-160 ; 2000-160 ; 2000-160 ; 2000-160 ; 2000-160 ; 2000-160 ; 2000-160 ; 2000-160 ; 2000-160 ; 2000-160 ; 2000-160 ; 2000-160 ; 2000-160 ; 2000-160 ; 2000-160 ; 2000-160 ; 2000-160 ; 2000-160 ; 2000-160 ; 2000-160 ; 2000-160 ; 2000-160 ; 2000-160 ; 2000-160 ; 2000-160 ; 2000-160 ; 2000-160 ; 2000-160 ; 2000-160 ; 2000-160 ; 2000-160 ; 2000-160 ; 2000-160 ; 2000-160 ; 2000-160 ; 2000-160 ; 2000-160 ; 2000-160 ; 2000-160 ; 2000-160 ; 2000-160 ; 2000-160 ; 2000-160 ; 2000-160 ; 2000-160 ; 2000-160 ; 2000-160 ; 2000-160 ; 2000-160 ; 2000-160 ; 2000-160 ; 2000-160 ; 2000-160 ; 2000-160 ; 2000-160 ; 2000-160 ; 2000-160 ; 2000-160 ; 2000-160 ; 2000-160 ; 2000-160 ; 2000-160 ; 2000-160 ; 2000-160 ; 2000-160 ; 2000-160 ; 2000-160 ; 2000-160 ; 2000-160 ; 2000-160 ; 2000-160 ; 2000-160 ; 2000-160 ; 2000-160 ; 2000-160 ; 2000-160 ; 2000-160 ; 2000-160 ; 2000-160 ; 2000-160 ; 2000-160 ; 2000-160 ;






Column 1 <u>Highway</u>	Column 2 Location From	Column 3 <u>Location To</u>	Column 4 Side(s)
Oakmead Boulevard	Upper Middle Road East	Grand Ravine Drive	Both
Oakpoint Road	Westview Terrace	Westoak Trails Boulevard	Both
Oakridge Court	Over Its Entire Length		Both
Oakville Place Drive	Iroquois Shore Road	Its Westerly Limits	Both
Oakwood Crescent	Riverside Drive	South Forster Park Drive	Both
Odessa Crescent	Oxford Avenue	Oxford Avenue	Both
O'Donoghue Avenue	Munn's Avenue West	McDowell Avenue	Both

Page No.: 137B Schedule "6" Amended by By-law: 1985-201; 1985-70 ; 1988-70 ; 1988-64; 1989-219; 1990-28; 1990-201; 1990-224; 1991-225; 1991-225; 1991-225; 1991-225; 1991-225; 1991-225; 1991-225; 1991-225; 1991-225; 1991-225; 1991-225; 1991-225; 1991-225; 1991-225; 1991-225; 1991-225; 1991-225; 1991-225; 1991-225; 1991-225; 1991-225; 1991-225; 1991-225; 1991-225; 1991-225; 1991-225; 1991-225; 1991-225; 1991-225; 1991-225; 1991-225; 1991-225; 1991-225; 1991-225; 1991-225; 1991-225; 1991-225; 1991-225; 1991-225; 1991-225; 1991-225; 1991-225; 1991-225; 1991-225; 1991-225; 1991-225; 1991-225; 1991-225; 1991-225; 1991-225; 1991-225; 1991-225; 1991-225; 1991-225; 1991-225; 1991-225; 1991-225; 1991-225; 1991-225; 1991-225; 1991-225; 1991-225; 1991-225; 1991-225; 1991-225; 1991-225; 1991-225; 1991-225; 1991-225; 1991-225; 1991-225; 1991-225; 1991-225; 1991-225; 1991-225; 1991-225; 1991-225; 1991-225; 1991-225; 1991-225; 1991-225; 1991-225; 1991-225; 1991-225; 1991-225; 1991-225; 1991-225; 1991-225; 1991-225; 1991-225; 1991-225; 1991-225; 1991-225; 1991-225; 1991-225; 1991-225; 1991-225; 1991-225; 1991-225; 1991-225; 1991-225; 1991-225; 1991-225; 1991-225; 1991-225; 1991-225; 1991-225; 1991-225; 1991-225; 1991-225; 1991-225; 1991-225; 1991-225; 1991-225; 1991-225; 1991-225; 1991-225; 1991-225; 1991-225; 1991-225; 1991-225; 1991-225; 1991-225; 1991-225; 1991-225; 1991-225; 1991-225; 1991-225; 1991-225; 1991-225; 1991-225; 1991-225; 1991-225; 1991-225; 1991-225; 1991-225; 1991-225; 1991-225; 1991-225; 1991-225; 1991-225; 1991-225; 1991-225; 1991-225; 1991-225; 1991-225; 1991-225; 1991-225; 1991-225; 1991-225; 1991-225; 1991-225; 1991-225; 1991-225; 1991-225; 1991-225; 1991-225; 1991-225; 1991-225; 1991-225; 1991-225; 1991-225; 1991-225; 1991-225; 1991-225; 1991-225; 1991-225; 1991-225; 1991-225; 1991-225; 1991-225; 1991-225; 1991-225; 1991-225; 1991-225; 1991-225; 1991-225; 1991-225; 1991-225; 1991-225; 1991-225; 1991-225; 1991-225; 1991-225; 1991-225; 1991-225; 1991-225; 1991-225; 1991-225; 1991-225; 1991-225; 1991-225; 1991-225; 1991-225; 1991-225;

1983 -106 (1993-116 (1993-123 (1993-214 (1934-116) (1994-201) (1995-136) (1995-231) (1996-231) (1996-18 (1997-106) (1998-146) (1998-142) (1998-122) (1998-146) (1993-146) (1993-146) (1993-146) (1993-146) (1993-146) (1993-146) (1993-146) (1993-146) (1993-146) (1993-146) (1993-146) (1993-146) (1993-146) (1993-146) (1993-146) (1993-146) (1993-146) (1993-146) (1993-146) (1993-146) (1993-146) (1993-146) (1993-146) (1993-146) (1993-146) (1993-146) (1993-146) (1993-146) (1993-146) (1993-146) (1993-146) (1993-146) (1993-146) (1993-146) (1993-146) (1993-146) (1993-146) (1993-146) (1993-146) (1993-146) (1993-146) (1993-146) (1993-146) (1993-146) (1993-146) (1993-146) (1993-146) (1993-146) (1993-146) (1993-146) (1993-146) (1993-146) (1993-146) (1993-146) (1993-146) (1993-146) (1993-146) (1993-146) (1993-146) (1993-146) (1993-146) (1993-146) (1993-146) (1993-146) (1993-146) (1993-146) (1993-146) (1993-146) (1993-146) (1993-146) (1993-146) (1993-146) (1993-146) (1993-146) (1993-146) (1993-146) (1993-146) (1993-146) (1993-146) (1993-146) (1993-146) (1993-146) (1993-146) (1993-146) (1993-146) (1993-146) (1993-146) (1993-146) (1993-146) (1993-146) (1993-146) (1993-146) (1993-146) (1993-146) (1993-146) (1993-146) (1993-146) (1993-146) (1993-146) (1993-146) (1993-146) (1993-146) (1993-146) (1993-146) (1993-146) (1993-146) (1993-146) (1993-146) (1993-146) (1993-146) (1993-146) (1993-146) (1993-146) (1993-146) (1993-146) (1993-146) (1993-146) (1993-146) (1993-146) (1993-146) (1993-146) (1993-146) (1993-146) (1993-146) (1993-146) (1993-146) (1993-146) (1993-146) (1993-146) (1993-146) (1993-146) (1993-146) (1993-146) (1993-146) (1993-146) (1993-146) (1993-146) (1993-146) (1993-146) (1993-146) (1993-146) (1993-146) (1993-146) (1993-146) (1993-146) (1993-146) (1993-146) (1993-146) (1993-146) (1993-146) (1993-146) (1993-146) (1993-146) (1993-146) (1993-146) (1993-146) (1993-146) (1993-146) (1993-146) (1993-146) (1993-146) (1993-146) (1993-146) (1993-146) (1993-146) (1993-146) (1993-146) (1993-146) (1993-146) (1993-146) (1993-146) (1993-





SCHEDULE "6" SECTION 5(9)(v)

SECTION 5(9)(v)


NO STOPPING AT ANYTIME – SIGNS ON DISPLAY

Column 1 <u>Highway</u>	Column 2 Location From	Column 3 <u>Location To</u>	Column 4 Side(s)
Old Abbey Lane	Dorval Drive	Nottinghill Gate	Both
Old Bridle Path	Pleasant View Court	Montrose Abbey Drive	Both
Old Brompton Way	Grand Oak Trail	Its Southerly Limits	Both
Old Bronte Road	Pine Glen Road	Bronte Road	Both
Old Carriage Way	Monks Passage	Monks Passage	Both
Old Colony Road	Pilgrims Way	Rushbrooke Drive	Both
Old English Lane	Stoneybrooke Trail	Bishops Gate	Both
Old Lakeshore Road	Belvedere Drive	Third Line	Both
Old Mill Road	Cornwall Road	Its Northerly Limits	Both

1993 -106 ; 1993-116 ; 1993-123 ; 1993-116 ; 1994-116 ; 1994-201 ; 1995-136 ; 1995-231 ; 1996-88 ; 1997-106 ; 1998-164 ; 1999-132 ; 1999-261 ; 2000-050 ; 2000-180 ; 2000-180 ; 2000-180 ; 2000-180 ; 2000-180 ; 2000-180 ; 2000-180 ; 2000-180 ; 2000-180 ; 2000-180 ; 2000-180 ; 2000-180 ; 2000-180 ; 2000-180 ; 2000-180 ; 2000-180 ; 2000-180 ; 2000-180 ; 2000-180 ; 2000-180 ; 2000-180 ; 2000-180 ; 2000-180 ; 2000-180 ; 2000-180 ; 2000-180 ; 2000-180 ; 2000-180 ; 2000-180 ; 2000-180 ; 2000-180 ; 2000-180 ; 2000-180 ; 2000-180 ; 2000-180 ; 2000-180 ; 2000-180 ; 2000-180 ; 2000-180 ; 2000-180 ; 2000-180 ; 2000-180 ; 2000-180 ; 2000-180 ; 2000-180 ; 2000-180 ; 2000-180 ; 2000-180 ; 2000-180 ; 2000-180 ; 2000-180 ; 2000-180 ; 2000-180 ; 2000-180 ; 2000-180 ; 2000-180 ; 2000-180 ; 2000-180 ; 2000-180 ; 2000-180 ; 2000-180 ; 2000-180 ; 2000-180 ; 2000-180 ; 2000-180 ; 2000-180 ; 2000-180 ; 2000-180 ; 2000-180 ; 2000-180 ; 2000-180 ; 2000-180 ; 2000-180 ; 2000-180 ; 2000-180 ; 2000-180 ; 2000-180 ; 2000-180 ; 2000-180 ; 2000-180 ; 2000-180 ; 2000-180 ; 2000-180 ; 2000-180 ; 2000-180 ; 2000-180 ; 2000-180 ; 2000-180 ; 2000-180 ; 2000-180 ; 2000-180 ; 2000-180 ; 2000-180 ; 2000-180 ; 2000-180 ; 2000-180 ; 2000-180 ; 2000-180 ; 2000-180 ; 2000-180 ; 2000-180 ; 2000-180 ; 2000-180 ; 2000-180 ; 2000-180 ; 2000-180 ; 2000-180 ; 2000-180 ; 2000-180 ; 2000-180 ; 2000-180 ; 2000-180 ; 2000-180 ; 2000-180 ; 2000-180 ; 2000-180 ; 2000-180 ; 2000-180 ; 2000-180 ; 2000-180 ; 2000-180 ; 2000-180 ; 2000-180 ; 2000-180 ; 2000-180 ; 2000-180 ; 2000-180 ; 2000-180 ; 2000-180 ; 2000-180 ; 2000-180 ; 2000-180 ; 2000-180 ; 2000-180 ; 2000-180 ; 2000-180 ; 2000-180 ; 2000-180 ; 2000-180 ; 2000-180 ; 2000-180 ; 2000-180 ; 2000-180 ; 2000-180 ; 2000-180 ; 2000-180 ; 2000-180 ; 2000-180 ; 2000-180 ; 2000-180 ; 2000-180 ; 2000-180 ; 2000-180 ; 2000-180 ; 2000-180 ; 2000-180 ; 2000-180 ; 2000-180 ; 2000-180 ; 2000-180 ; 2000-180 ; 2000-180 ; 2000-180 ; 2000-180 ; 2000-180 ; 2000-180 ; 2000-180 ; 2000-180 ; 2000-180 ; 2000-180 ; 2000-180 ; 2000-180 ; Amended by By-law: 1985-201; 1985-706; 1988-700; 1988-66; 1989-719; 1990-28; 1990-201; 1990-224; 1991-225; 1991-225; 1991-225; 1991-225; 1991-225; 1991-225; 1991-225; 1991-225; 1991-225; 1991-225; 1991-225; 1991-225; 1991-225; 1991-225; 1991-225; 1991-225; 1991-225; 1991-225; 1991-225; 1991-225; 1991-225; 1991-225; 1991-225; 1991-225; 1991-225; 1991-225; 1991-225; 1991-225; 1991-225; 1991-225; 1991-225; 1991-225; 1991-225; 1991-225; 1991-225; 1991-225; 1991-225; 1991-225; 1991-225; 1991-225; 1991-225; 1991-225; 1991-225; 1991-225; 1991-225; 1991-225; 1991-225; 1991-225; 1991-225; 1991-225; 1991-225; 1991-225; 1991-225; 1991-225; 1991-225; 1991-225; 1991-225; 1991-225; 1991-225; 1991-225; 1991-225; 1991-225; 1991-225; 1991-225; 1991-225; 1991-225; 1991-225; 1991-225; 1991-225; 1991-225; 1991-225; 1991-225; 1991-225; 1991-225; 1991-225; 1991-225; 1991-225; 1991-225; 1991-225; 1991-225; 1991-225; 1991-225; 1991-225; 1991-225; 1991-225; 1991-225; 1991-225; 1991-225; 1991-225; 1991-225; 1991-225; 1991-225; 1991-225; 1991-225; 1991-225; 1991-225; 1991-225; 1991-225; 1991-225; 1991-225; 1991-225; 1991-225; 1991-225; 1991-225; 1991-225; 1991-225; 1991-225; 1991-225; 1991-225; 1991-225; 1991-225; 1991-225; 1991-225; 1991-225; 1991-225; 1991-225; 1991-225; 1991-225; 1991-225; 1991-225; 1991-225; 1991-225; 1991-225; 1991-225; 1991-225; 1991-225; 1991-225; 1991-225; 1991-225; 1991-225; 1991-225; 1991-225; 1991-225; 1991-225; 1991-225; 1991-225; 1991-225; 1991-225; 1991-225; 1991-225; 1991-225; 1991-225; 1991-225; 1991-225; 1991-225; 1991-225; 1991-225; 1991-225; 1991-225; 1991-225; 1991-225; 1991-225; 1991-225; 1991-225; 1991-225; 1991-225; 1991-225; 1991-225; 1991-225; 1991-225; 1991-225; 1991-225; 1991-225; 1991-225; 1991-225; 1991-225; 1991-225; 1991-225; 1991-225; 1991-225; 1991-225; 1991-225; 1991-225; 1991-225; 1991-225; 1991-225; 1991-225; 1991-225; 1991-225; 1991-225; 1991-225; 1991-225; 1991-225; 1991-225; 1991-225; 1991-225; 1991-225; 1991-225; 1991-225; 1991-225; 1991-225; 1991-225; 1991-225; 1991-225; 1991-225;

Page No.: 137C Schedule "6"

> 2009-036; 2011-072; 2013-097; March 2009; June 2011; Dec. 2013;






SCHEDULE "6"

SECTION 5(9)(v)
NO STOPPING AT ANYTIME – SIGNS ON DISPLAY

Column 1 Highway	Column 2 Location From	Column 3 Location To	Column 4 Side(s)
Old Oak Drive	Westoak Trails Boulevard	Glen Valley Road (Westerly Intersection)	Both
Old Orchard Circle	Golden Briar Trail	Golden Briar Trail	Both
Old Post Drive	Roxborough Drive	Monks Passage	Both
Old Upper Middle Road	Oxford Avenue	McCraney Street West	Both
Oliver Place	Oxford Avenue	Oxford Avenue	Both
Onslow Court	McCraney Street West	Its Northerly Limits	Both
Ontario Street	Bronte Road	East Street	Both
Orchard Drive	Woodale Avenue	Burton Road	Both
Oriole Drive	Burton Road	Glen Oak Drive	Both
Orion Court	Over Its Entire Length		Both
Orsett Street	Over Its Entire Length		Both

Page No.: 137D Schedule "6" Amended by By-law: 1985-201; 1986-78; 1987-100; 1988-56; 1988-24; 1989-219; 1990-221; 1990-221; 1991-225; 1991-225; 1991-225; 1991-225; 1991-225; 1991-225; 1991-225; 1991-225; 1991-225; 1991-225; 1991-225; 1991-225; 1991-225; 1991-225; 1991-225; 1991-225; 1991-225; 1991-225; 1991-225; 1991-225; 1991-225; 1991-225; 1991-225; 1991-225; 1991-225; 1991-225; 1991-225; 1991-225; 1991-225; 1991-225; 1991-225; 1991-225; 1991-225; 1991-225; 1991-225; 1991-225; 1991-225; 1991-225; 1991-225; 1991-225; 1991-225; 1991-225; 1991-225; 1991-225; 1991-225; 1991-225; 1991-225; 1991-225; 1991-225; 1991-225; 1991-225; 1991-225; 1991-225; 1991-225; 1991-225; 1991-225; 1991-225; 1991-225; 1991-225; 1991-225; 1991-225; 1991-225; 1991-225; 1991-225; 1991-225; 1991-225; 1991-225; 1991-225; 1991-225; 1991-225; 1991-225; 1991-225; 1991-225; 1991-225; 1991-225; 1991-225; 1991-225; 1991-225; 1991-225; 1991-225; 1991-225; 1991-225; 1991-225; 1991-225; 1991-225; 1991-225; 1991-225; 1991-225; 1991-225; 1991-225; 1991-225; 1991-225; 1991-225; 1991-225; 1991-225; 1991-225; 1991-225; 1991-225; 1991-225; 1991-225; 1991-225; 1991-225; 1991-225; 1991-225; 1991-225; 1991-225; 1991-225; 1991-225; 1991-225; 1991-225; 1991-225; 1991-225; 1991-225; 1991-225; 1991-225; 1991-225; 1991-225; 1991-225; 1991-225; 1991-225; 1991-225; 1991-225; 1991-225; 1991-225; 1991-225; 1991-225; 1991-225; 1991-225; 1991-225; 1991-225; 1991-225; 1991-225; 1991-225; 1991-225; 1991-225; 1991-225; 1991-225; 1991-225; 1991-225; 1991-225; 1991-225; 1991-225; 1991-225; 1991-225; 1991-225; 1991-225; 1991-225; 1991-225; 1991-225; 1991-225; 1991-225; 1991-225; 1991-225; 1991-225; 1991-225; 1991-225; 1991-225; 1991-225; 1991-225; 1991-225; 1991-225; 1991-225; 1991-225; 1991-225; 1991-225; 1991-225; 1991-225; 1991-225; 1991-225; 1991-225; 1991-225; 1991-225; 1991-225; 1991-225; 1991-225; 1991-225; 1991-225; 1991-225; 1991-225; 1991-225; 1991-225; 1991-225; 1991-225; 1991-225; 1991-225; 1991-225; 1991-225; 1991-225; 1991-225; 1991-225; 1991-225; 1991-225; 1991-225; 1991-225; 1991-225;

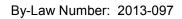
1993 - 106 | 1993-116 | 1993-123 | 1993-214 | 1994-116 | 1994-136 | 1995-136 | 1995-231 | 1995-58 | 1997-106 | 1998-132 | 1999-132 | 1999-281 | 2000-050 | 2000-160 | 2002-042 | 2013-097 | 2000-160 | 2000-160 | 2000-160 | 2000-160 | 2000-160 | 2000-160 | 2000-160 | 2000-160 | 2000-160 | 2000-160 | 2000-160 | 2000-160 | 2000-160 | 2000-160 | 2000-160 | 2000-160 | 2000-160 | 2000-160 | 2000-160 | 2000-160 | 2000-160 | 2000-160 | 2000-160 | 2000-160 | 2000-160 | 2000-160 | 2000-160 | 2000-160 | 2000-160 | 2000-160 | 2000-160 | 2000-160 | 2000-160 | 2000-160 | 2000-160 | 2000-160 | 2000-160 | 2000-160 | 2000-160 | 2000-160 | 2000-160 | 2000-160 | 2000-160 | 2000-160 | 2000-160 | 2000-160 | 2000-160 | 2000-160 | 2000-160 | 2000-160 | 2000-160 | 2000-160 | 2000-160 | 2000-160 | 2000-160 | 2000-160 | 2000-160 | 2000-160 | 2000-160 | 2000-160 | 2000-160 | 2000-160 | 2000-160 | 2000-160 | 2000-160 | 2000-160 | 2000-160 | 2000-160 | 2000-160 | 2000-160 | 2000-160 | 2000-160 | 2000-160 | 2000-160 | 2000-160 | 2000-160 | 2000-160 | 2000-160 | 2000-160 | 2000-160 | 2000-160 | 2000-160 | 2000-160 | 2000-160 | 2000-160 | 2000-160 | 2000-160 | 2000-160 | 2000-160 | 2000-160 | 2000-160 | 2000-160 | 2000-160 | 2000-160 | 2000-160 | 2000-160 | 2000-160 | 2000-160 | 2000-160 | 2000-160 | 2000-160 | 2000-160 | 2000-160 | 2000-160 | 2000-160 | 2000-160 | 2000-160 | 2000-160 | 2000-160 | 2000-160 | 2000-160 | 2000-160 | 2000-160 | 2000-160 | 2000-160 | 2000-160 | 2000-160 | 2000-160 | 2000-160 | 2000-160 | 2000-160 | 2000-160 | 2000-160 | 2000-160 | 2000-160 | 2000-160 | 2000-160 | 2000-160 | 2000-160 | 2000-160 | 2000-160 | 2000-160 | 2000-160 | 2000-160 | 2000-160 | 2000-160 | 2000-160 | 2000-160 | 2000-160 | 2000-160 | 2000-160 | 2000-160 | 2000-160 | 2000-160 | 2000-160 | 2000-160 | 2000-160 | 2000-160 | 2000-160 | 2000-160 | 2000-160 | 2000-160 | 2000-160 | 2000-160 | 2000-160 | 2000-160 | 2000-160 | 2000-160 | 2000-160 | 2000-160 | 2000-160 | 2000-160 | 2000-160 | 2000-160 | 2000-160 | 2000-160 | 2000-160 | 2000-160 | 2000-160 |





Column 1 Highway	Column 2 Location From	Column 3 <u>Location To</u>	Column 4 Side(s)
Osborne Crescent	Culham Street	Culham Street	Both
Osler Court	Great Lakes Boulevard	Its North-Easterly Limits	Both
Osprey Lane	Gulledge Trail	Pinecliff Road	Both
Otter Crescent	Oxford Avenue	Oxford Avenue	Both
Outlook Terrace	Monks Passage	Its Northerly Limits	Both
Overfield Road	Glenfield Road	Waubanoka Way	Both
Overton Place	Overton Place	Richards Crescent	Both
Owlridge Drive	Bingham Roac	Waubanoka Way	Both
Oxford Avenue	Its Southerly Lmits	River Oaks Boulevard West	Both
Oxlow Drive	Richards Crescent	Oxford Avenue	Both

Page No.: 137E Schedule "6" 1993 - 108 ; 1993-116 ; 1993-123 ; 1993-214 ; 1994-116 ; 1994-136 ; 1995-136 ; 1995-231 ; 1996-58 ; 1997-106 ; 1998-164 ; 1999-132 ; 1999-261 ; 2000-050; 2000-150; 2007-042 ; 2013-097 ; July 1995 ; Aug. 1995 ; Amended by By-law: 1985-201; 1985-201; 1986-760; 1988-56; 1989-219; 1989-28; 1990-201; 1990-224; 1991-225; 1991-225; 1991-225; 1991-225; 1991-225; 1991-225; 1991-225; 1991-225; 1991-225; 1991-225; 1991-225; 1991-225; 1991-225; 1991-225; 1991-225; 1991-225; 1991-225; 1991-225; 1991-225; 1991-225; 1991-225; 1991-225; 1991-225; 1991-225; 1991-225; 1991-225; 1991-225; 1991-225; 1991-225; 1991-225; 1991-225; 1991-225; 1991-225; 1991-225; 1991-225; 1991-225; 1991-225; 1991-225; 1991-225; 1991-225; 1991-225; 1991-225; 1991-225; 1991-225; 1991-225; 1991-225; 1991-225; 1991-225; 1991-225; 1991-225; 1991-225; 1991-225; 1991-225; 1991-225; 1991-225; 1991-225; 1991-225; 1991-225; 1991-225; 1991-225; 1991-225; 1991-225; 1991-225; 1991-225; 1991-225; 1991-225; 1991-225; 1991-225; 1991-225; 1991-225; 1991-225; 1991-225; 1991-225; 1991-225; 1991-225; 1991-225; 1991-225; 1991-225; 1991-225; 1991-225; 1991-225; 1991-225; 1991-225; 1991-225; 1991-225; 1991-225; 1991-225; 1991-225; 1991-225; 1991-225; 1991-225; 1991-225; 1991-225; 1991-225; 1991-225; 1991-225; 1991-225; 1991-225; 1991-225; 1991-225; 1991-225; 1991-225; 1991-225; 1991-225; 1991-225; 1991-225; 1991-225; 1991-225; 1991-225; 1991-225; 1991-225; 1991-225; 1991-225; 1991-225; 1991-225; 1991-225; 1991-225; 1991-225; 1991-225; 1991-225; 1991-225; 1991-225; 1991-225; 1991-225; 1991-225; 1991-225; 1991-225; 1991-225; 1991-225; 1991-225; 1991-225; 1991-225; 1991-225; 1991-225; 1991-225; 1991-225; 1991-225; 1991-225; 1991-225; 1991-225; 1991-225; 1991-225; 1991-225; 1991-225; 1991-225; 1991-225; 1991-225; 1991-225; 1991-225; 1991-225; 1991-225; 1991-225; 1991-225; 1991-225; 1991-225; 1991-225; 1991-225; 1991-225; 1991-225; 1991-225; 1991-225; 1991-225; 1991-225; 1991-225; 1991-225; 1991-225; 1991-225; 1991-225; 1991-225; 1991-225; 1991-225; 1991-225; 1991-225; 1991-225; 1991-225; 1991-225; 1991-225; 1991-225; 1991-225; 1991-225; 1991-225; 1991-225; 1991-225; 1991-225; 1991-225; 1991-225; 1991-225; 1991-225; 1991-225; 1991-225; 1991-225; 1991-225; 1991-225; 1991-225; 1991-225;






Column 1 Highway	Column 2 <u>Location From</u>	Column 3 <u>Location To</u>	Column 4 Side(s)
Pacific Road	Wyecroft Road	South Service Road West	Both
Painted Post Court	Roxborough Drive	Its Northerly Limits	Both
Pallatine Drive	Sewell Drive	Montclair Drive	Both
Palmer Avenue	Trafalgar Road	Gloucester Avenue	Both
Palmerston Road	North Ridge Trail	Agram Drive	Both
Paperbirch Lane	Bridlewood Trail	Abbeywood Drive	Both
Parish Lane	Heritage Way	Reeves Gate	Both
Park Avenue	Lakeshore Road East	Esplanade	Both
Parkglen Avenue	Springdale Road	Its Northerly Limits	Both

Amended by By-law: 1985-201; 1986-78; 1987-100; 1988-56; 1988-56; 1989-219; 1990-28; 1990-224; 1991-225; 1991-225; 1991-225; 1991-270; 1992-99; 1992-184; July 1985; April 1986; March 1987; Feb. 1988; May 1989; Sept. 1989; Feb. 1990; Sept. 1990; Cet. 1990; Cet. 1990; Feb. 1991; Aug. 1991; Nov. 1991; May 1992; Aug. 1992

Page No.: 137F Schedule "6"

1993 -106 (1993-116 (1993-12) (1994-214 (1994-115 (1994-201 (1994-120) (1995-33) (1995-33) (1995-16 (1998-164 (1999-132 (1999-132 (1993-214 (1994-115 (1994-13) (1994-13) (1995-13) (1995-36) (1995-36) (1995-36) (1995-36) (1995-36) (1995-36) (1995-36) (1995-36) (1995-36) (1995-36) (1995-36) (1995-36) (1995-36) (1995-36) (1995-36) (1995-36) (1995-36) (1995-36) (1995-36) (1995-36) (1995-36) (1995-36) (1995-36) (1995-36) (1995-36) (1995-36) (1995-36) (1995-36) (1995-36) (1995-36) (1995-36) (1995-36) (1995-36) (1995-36) (1995-36) (1995-36) (1995-36) (1995-36) (1995-36) (1995-36) (1995-36) (1995-36) (1995-36) (1995-36) (1995-36) (1995-36) (1995-36) (1995-36) (1995-36) (1995-36) (1995-36) (1995-36) (1995-36) (1995-36) (1995-36) (1995-36) (1995-36) (1995-36) (1995-36) (1995-36) (1995-36) (1995-36) (1995-36) (1995-36) (1995-36) (1995-36) (1995-36) (1995-36) (1995-36) (1995-36) (1995-36) (1995-36) (1995-36) (1995-36) (1995-36) (1995-36) (1995-36) (1995-36) (1995-36) (1995-36) (1995-36) (1995-36) (1995-36) (1995-36) (1995-36) (1995-36) (1995-36) (1995-36) (1995-36) (1995-36) (1995-36) (1995-36) (1995-36) (1995-36) (1995-36) (1995-36) (1995-36) (1995-36) (1995-36) (1995-36) (1995-36) (1995-36) (1995-36) (1995-36) (1995-36) (1995-36) (1995-36) (1995-36) (1995-36) (1995-36) (1995-36) (1995-36) (1995-36) (1995-36) (1995-36) (1995-36) (1995-36) (1995-36) (1995-36) (1995-36) (1995-36) (1995-36) (1995-36) (1995-36) (1995-36) (1995-36) (1995-36) (1995-36) (1995-36) (1995-36) (1995-36) (1995-36) (1995-36) (1995-36) (1995-36) (1995-36) (1995-36) (1995-36) (1995-36) (1995-36) (1995-36) (1995-36) (1995-36) (1995-36) (1995-36) (1995-36) (1995-36) (1995-36) (1995-36) (1995-36) (1995-36) (1995-36) (1995-36) (1995-36) (1995-36) (1995-36) (1995-36) (1995-36) (1995-36) (1995-36) (1995-36) (1995-36) (1995-36) (1995-36) (1995-36) (1995-36) (1995-36) (1995-36) (1995-36) (1995-36) (1995-36) (1995-36) (1995-36) (1995-36) (1995-36) (1995-36) (1995-36) (1995-36) (1995-36) (1995-36) (1995-36) (1995-36) (1995-36) (1995-36) (1995-36) (1995-36) (1995-






4											84 ; 992;
Column 4 Side(s)	Both	Both	Both	Both	Both	Both	Both	Both	Both	Both	0 ; 1992-99 ; 1992-1 991; May 1992; Aug.1
Column 3 <u>Location To</u>	Oak Park Boulevard	Sewell Drive	Deer Park Road	Martindale Avenue	Milna Drive	Old Abbey Lane	Fourth Line	Its Northerly Limits	Old Colony Road	Rebecca Street	1990-224 ; 1991-45 ; 1991-225 ; 1991-226 ; 1991-27 ; Oct.1990 ; Feb. 1991; Aug. 1991; Sept.1991; Nov. 15
Column 2 <u>Location From</u>	Glenashton Drive	Queens Avenue	Chatsworth Avenue	Martindale Avenue	Cashey Drive	Old Abbey Lane	Glen Oak Drive	Lakeshore Road East	Rushbrooke Drive	Jeanette Drive	Amended by By-law; 1985-201; 1985-78; 1987-100; 1988-56; 1989-84; 1989-82; 1990-20; 1990-224; 1991-45; 1991-225; 1991-226; 1991-270; 1992-99; 1992-184; 1990-204; 1990-204; 1990-204; 1991; Aug. 1991; Aug. 1991; Nay. 1991; Nay. 1992; Nay. 1992, Aug. 1992; Aug. 1992; Aug. 1991; Nay. 1991; Nay. 1992;
Column 1 Highway	Parkhaven Boulevard	Parkhill Road	Parkhurst Drive	Parklane Road	Parkmount Boulevard	Parkridge Crescent	Parkside Drive	Parkwood Court	Parsons Lane	Patricia Drive	Amended by By-law; 1985-201; 1986-78; 1987-10 July 1985; April 1986; March 11

1993 - 106 ; 1993-116 ; 1993-124 ; 1994-116 ; 1994-201 ; 1995-136 ; 1995-231 ; 1995-58 ; 1997-106 ; 1996-132 ; 1999-132 ; 1999-261 ; 2000-160; 2000-160; 2000-140; 2000-140; 2000-140; 2000-140; 2000-140; 2000-140; 2000-140; 2000-140; 2000-140; 2000-140; 2000-140; 2000-140; 2000-140; 2000-140; 2000-140; 2000-140; 2000-140; 2000-140; 2000-140; 2000-140; 2000-140; 2000-140; 2000-140; 2000-140; 2000-140; 2000-140; 2000-140; 2000-140; 2000-140; 2000-140; 2000-140; 2000-140; 2000-140; 2000-140; 2000-140; 2000-140; 2000-140; 2000-140; 2000-140; 2000-140; 2000-140; 2000-140; 2000-140; 2000-140; 2000-140; 2000-140; 2000-140; 2000-140; 2000-140; 2000-140; 2000-140; 2000-140; 2000-140; 2000-140; 2000-140; 2000-140; 2000-140; 2000-140; 2000-140; 2000-140; 2000-140; 2000-140; 2000-140; 2000-140; 2000-140; 2000-140; 2000-140; 2000-140; 2000-140; 2000-140; 2000-140; 2000-140; 2000-140; 2000-140; 2000-140; 2000-140; 2000-140; 2000-140; 2000-140; 2000-140; 2000-140; 2000-140; 2000-140; 2000-140; 2000-140; 2000-140; 2000-140; 2000-140; 2000-140; 2000-140; 2000-140; 2000-140; 2000-140; 2000-140; 2000-140; 2000-140; 2000-140; 2000-140; 2000-140; 2000-140; 2000-140; 2000-140; 2000-140; 2000-140; 2000-140; 2000-140; 2000-140; 2000-140; 2000-140; 2000-140; 2000-140; 2000-140; 2000-140; 2000-140; 2000-140; 2000-140; 2000-140; 2000-140; 2000-140; 2000-140; 2000-140; 2000-140; 2000-140; 2000-140; 2000-140; 2000-140; 2000-140; 2000-140; 2000-140; 2000-140; 2000-140; 2000-140; 2000-140; 2000-140; 2000-140; 2000-140; 2000-140; 2000-140; 2000-140; 2000-140; 2000-140; 2000-140; 2000-140; 2000-140; 2000-140; 2000-140; 2000-140; 2000-140; 2000-140; 2000-140; 2000-140; 2000-140; 2000-140; 2000-140; 2000-140; 2000-140; 2000-140; 2000-140; 2000-140; 2000-140; 2000-140; 2000-140; 2000-140; 2000-140; 2000-140; 2000-140; 2000-140; 2000-140; 2000-140; 2000-140; 2000-140; 2000-140; 2000-140; 2000-140; 2000-140; 2000-140; 2000-140; 2000-140; 2000-140; 2000-140; 2000-140; 2000-140; 2000-140; 2000-140; 2000-140; 2000-140; 2000-140; 2000-140; 2000-140; 200

Page No.: 138 Schedule "6"





Column 1 <u>Highway</u>	Column 2 <u>Location From</u>	Column 3 Location To	Column 4 Side(s)
Peachtree Lane	Golden Orchard Trail	Westoak Trails Boulevard	Both
Peak Place	Over Its Entire Length		Both
Pearson Drive	North Service Road East	Leighland Avenue	Both
Peartree Circle	Over its Entire Length		Both
Pebblestone Court	Glenayr Gate	Its South-Easterly Limits	Both
Peerless Court	McCraney Street West	Its Northerly Limits	Both
Pelee Boulevard	Nipigon Drive	River Oaks Boulevard East	Both
Pell Crescent	Westoak Trails Boulevard	Westoak Trails Boulevard	Both

Page No.: 138A Schedule "6"

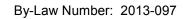
Both

Upper Middle Road West

Miller Road

Pembroke Drive

1993 -106 ; 1993-116 ; 1993-123 ; 1993-214 ; 1994-115 ; 1994-201 ; 1995-136 ; 1995-231 ; 1996-88 ; 1997-106 ; 1998-164 ; 1999-132 ; 1999-261 ; 2000-050 ; 2000-160; 2002-042 ; June 1993 ; Juny 1993 ; Dec. 1993 ; Dec. 1994 ; Aug. 1995 ; Dec. 1995 ; Aug. 1995 ; Amended by By-law; 1985-201; 1986-78 ; 1987-100; 1988-66; 1989-219; 1980-28; 1990-221; 1991-225; 1991-225; 1991-225; 1991-225; 1991-225; 1991-225; 1991-225; 1991-225; 1991-225; 1991-225; 1991-225; 1991-225; 1991-225; 1991-225; 1991-225; 1991-225; 1991-225; 1991-225; 1991-225; 1991-225; 1991-225; 1991-225; 1991-225; 1991-225; 1991-225; 1991-225; 1991-225; 1991-225; 1991-225; 1991-225; 1991-225; 1991-225; 1991-225; 1991-225; 1991-225; 1991-225; 1991-225; 1991-225; 1991-225; 1991-225; 1991-225; 1991-225; 1991-225; 1991-225; 1991-225; 1991-225; 1991-225; 1991-225; 1991-225; 1991-225; 1991-225; 1991-225; 1991-225; 1991-225; 1991-225; 1991-225; 1991-225; 1991-225; 1991-225; 1991-225; 1991-225; 1991-225; 1991-225; 1991-225; 1991-225; 1991-225; 1991-225; 1991-225; 1991-225; 1991-225; 1991-225; 1991-225; 1991-225; 1991-225; 1991-225; 1991-225; 1991-225; 1991-225; 1991-225; 1991-225; 1991-225; 1991-225; 1991-225; 1991-225; 1991-225; 1991-225; 1991-225; 1991-225; 1991-225; 1991-225; 1991-225; 1991-225; 1991-225; 1991-225; 1991-225; 1991-225; 1991-225; 1991-225; 1991-225; 1991-225; 1991-225; 1991-225; 1991-225; 1991-225; 1991-225; 1991-225; 1991-225; 1991-225; 1991-225; 1991-225; 1991-225; 1991-225; 1991-225; 1991-225; 1991-225; 1991-225; 1991-225; 1991-225; 1991-225; 1991-225; 1991-225; 1991-225; 1991-225; 1991-225; 1991-225; 1991-225; 1991-225; 1991-225; 1991-225; 1991-225; 1991-225; 1991-225; 1991-225; 1991-225; 1991-225; 1991-225; 1991-225; 1991-225; 1991-225; 1991-225; 1991-225; 1991-225; 1991-225; 1991-225; 1991-225; 1991-225; 1991-225; 1991-225; 1991-225; 1991-225; 1991-225; 1991-225; 1991-225; 1991-225; 1991-225; 1991-225; 1991-225; 1991-225; 1991-225; 1991-225; 1991-225; 1991-225; 1991-225; 1991-225; 1991-225; 1991-225; 1991-225; 1991-225; 1991-225; 1991-225; 1991-225; 1991-225; 1991-225; 1991-225; 1991-225; 1991-225; 1991-225; 1991-225; 1991-225; 1991-225; 1991-225; 1991-225; 1991-225; 1991-225; 1991-225; 1991-225; 1991-225; 1991-225; 1991-225; 1991-225; 1991-225; 1991-225; 1991-225; 1991-225; 1991-225; 1991-225;






Column 1 Highway	Column 2 <u>Location From</u>	Column 3 <u>Location To</u>	Column 4 Side(s)
Pine Glen Road	Proudfoot Trail	Its Westerly Limits	Both
Pinecliff Road	Oakhaven Drive	Its Westerly Limits	Both
Pinegrove Road	Mary Street	Warwick Avenue	Both
Pinehurst Drive	Lakeshore Road East	Devon Road	Both
Pineland Avenue	Southview Road	Burton Road	Both
Pinery Crescent	Over Its Entire Length		Both
Pinevalley Crescent	Bayshire Drive	Bayshire Drive	Both
Pineview Drive	Valleybrook Drive	Glenashton Drive	Both

Page No.: 138D Schedule "6"

1993 -106 | 1993-116 | 1993-121 | 1994-115 | 1994-116 | 1995-136 | 1995-131 | 1995-231 | 1995-138 | 1997-106 | 1998-142 | 1999-132 | 1999-132 | 1999-132 | 2000-140 | 2000-140 | 2000-042 | 2005-042 | 2005-042 | 2005-042 | 2005-042 | 2005-042 | 2005-042 | 2005-042 | 2005-042 | 2005-042 | 2005-042 | 2005-042 | 2005-042 | 2005-042 | 2005-042 | 2005-042 | 2005-042 | 2005-042 | 2005-042 | 2005-042 | 2005-042 | 2005-042 | 2005-042 | 2005-042 | 2005-042 | 2005-042 | 2005-042 | 2005-042 | 2005-042 | 2005-042 | 2005-042 | 2005-042 | 2005-042 | 2005-042 | 2005-042 | 2005-042 | 2005-042 | 2005-042 | 2005-042 | 2005-042 | 2005-042 | 2005-042 | 2005-042 | 2005-042 | 2005-042 | 2005-042 | 2005-042 | 2005-042 | 2005-042 | 2005-042 | 2005-042 | 2005-042 | 2005-042 | 2005-042 | 2005-042 | 2005-042 | 2005-042 | 2005-042 | 2005-042 | 2005-042 | 2005-042 | 2005-042 | 2005-042 | 2005-042 | 2005-042 | 2005-042 | 2005-042 | 2005-042 | 2005-042 | 2005-042 | 2005-042 | 2005-042 | 2005-042 | 2005-042 | 2005-042 | 2005-042 | 2005-042 | 2005-042 | 2005-042 | 2005-042 | 2005-042 | 2005-042 | 2005-042 | 2005-042 | 2005-042 | 2005-042 | 2005-042 | 2005-042 | 2005-042 | 2005-042 | 2005-042 | 2005-042 | 2005-042 | 2005-042 | 2005-042 | 2005-042 | 2005-042 | 2005-042 | 2005-042 | 2005-042 | 2005-042 | 2005-042 | 2005-042 | 2005-042 | 2005-042 | 2005-042 | 2005-042 | 2005-042 | 2005-042 | 2005-042 | 2005-042 | 2005-042 | 2005-042 | 2005-042 | 2005-042 | 2005-042 | 2005-042 | 2005-042 | 2005-042 | 2005-042 | 2005-042 | 2005-042 | 2005-042 | 2005-042 | 2005-042 | 2005-042 | 2005-042 | 2005-042 | 2005-042 | 2005-042 | 2005-042 | 2005-042 | 2005-042 | 2005-042 | 2005-042 | 2005-042 | 2005-042 | 2005-042 | 2005-042 | 2005-042 | 2005-042 | 2005-042 | 2005-042 | 2005-042 | 2005-042 | 2005-042 | 2005-042 | 2005-042 | 2005-042 | 2005-042 | 2005-042 | 2005-042 | 2005-042 | 2005-042 | 2005-042 | 2005-042 | 2005-042 | 2005-042 | 2005-042 | 2005-042 | 2005-042 | 2005-042 | 2005-042 | 2005-042 | 2005-042 | 2005-042 | 2005-042 | 2005-042 | 2005-042 | 2005-042 |

Amended by By-law: 1885-201; 1986-78; 1987-100; 1988-56; 1989-219; 1989-28; 1990-201; 1990-224; 1991-225; 1991-225; 1991-225; 1991-225; 1991-225; 1991-225; 1991-225; 1991-225; 1991-225; 1991-225; 1991-225; 1991-225; 1991-225; 1991-225; 1991-225; 1991-225; 1991-225; 1991-225; 1991-225; 1991-225; 1991-225; 1991-225; 1991-225; 1991-225; 1991-225; 1991-225; 1991-225; 1991-225; 1991-225; 1991-225; 1991-225; 1991-225; 1991-225; 1991-225; 1991-225; 1991-225; 1991-225; 1991-225; 1991-225; 1991-225; 1991-225; 1991-225; 1991-225; 1991-225; 1991-225; 1991-225; 1991-225; 1991-225; 1991-225; 1991-225; 1991-225; 1991-225; 1991-225; 1991-225; 1991-225; 1991-225; 1991-225; 1991-225; 1991-225; 1991-225; 1991-225; 1991-225; 1991-225; 1991-225; 1991-225; 1991-225; 1991-225; 1991-225; 1991-225; 1991-225; 1991-225; 1991-225; 1991-225; 1991-225; 1991-225; 1991-225; 1991-225; 1991-225; 1991-225; 1991-225; 1991-225; 1991-225; 1991-225; 1991-225; 1991-225; 1991-225; 1991-225; 1991-225; 1991-225; 1991-225; 1991-225; 1991-225; 1991-225; 1991-225; 1991-225; 1991-225; 1991-225; 1991-225; 1991-225; 1991-225; 1991-225; 1991-225; 1991-225; 1991-225; 1991-225; 1991-225; 1991-225; 1991-225; 1991-225; 1991-225; 1991-225; 1991-225; 1991-225; 1991-225; 1991-225; 1991-225; 1991-225; 1991-225; 1991-225; 1991-225; 1991-225; 1991-225; 1991-225; 1991-225; 1991-225; 1991-225; 1991-225; 1991-225; 1991-225; 1991-225; 1991-225; 1991-225; 1991-225; 1991-225; 1991-225; 1991-225; 1991-225; 1991-225; 1991-225; 1991-225; 1991-225; 1991-225; 1991-225; 1991-225; 1991-225; 1991-225; 1991-225; 1991-225; 1991-225; 1991-225; 1991-225; 1991-225; 1991-225; 1991-225; 1991-225; 1991-225; 1991-225; 1991-225; 1991-225; 1991-225; 1991-225; 1991-225; 1991-225; 1991-225; 1991-225; 1991-225; 1991-225; 1991-225; 1991-225; 1991-225; 1991-225; 1991-225; 1991-225; 1991-225; 1991-225; 1991-225; 1991-225; 1991-225; 1991-225; 1991-225; 1991-225; 1991-225; 1991-225; 1991-225; 1991-225; 1991-225; 1991-225; 1991-225; 1991-225; 1991-225; 1991-225; 1991-225; 1991-225; 1991-225; 1991-225;






Column 1 Highway		Column 2 Location From	Column 3 <u>Location To</u>	Column 4 Side(s)
Pineway Court	Sourt	Its Southerly Lmits	Pilgrims Way	Both
Pinewood Avenue	Avenue	Chartwell Road	Poplar Drive	Both
Pipers Green	sen	Pipers Green	Montrose Abbey Drive	Both
Playter Place	3Ce	King's College Drive	Its Southerly Limits	Both
Plymouth Drive	Drive	Bristol Circle (Westerly Intersection)	Winston Churchill Boulevard	Both
Pond Road	Q	Maitland Road	Stratford Road	Both
Pondview Place	Place	Ravineview Way	Woodridge Way	Both
Poole Drive	O.	Munn's Avenue West	O'Donoghue Avenue	Both
Poplar Drive	\epsilon \text{\text{\text{\text{\text{\text{\text{\text{\text{\text{\text{\text{\text{\text{\text{\text{\text{\text{\text{\text{\text{\text{\text{\text{\text{\text{\text{\text{\text{\text{\text{\text{\text{\text{\text{\text{\text{\text{\text{\text{\text{\text{\text{\text{\text{\text{\text{\text{\text{\text{\text{\text{\text{\text{\text{\text{\text{\text{\text{\text{\text{\text{\text{\text{\text{\text{\text{\text{\text{\text{\text{\text{\text{\text{\text{\text{\text{\text{\text{\text{\text{\text{\text{\text{\text{\text{\text{\text{\text{\text{\text{\text{\text{\text{\text{\text{\text{\text{\text{\text{\text{\text{\text{\text{\text{\text{\text{\text{\text{\text{\text{\text{\text{\text{\text{\text{\text{\text{\text{\text{\text{\text{\text{\text{\text{\text{\text{\text{\text{\text{\text{\text{\text{\text{\text{\text{\text{\text{\text{\text{\text{\text{\text{\text{\text{\text{\text{\text{\text{\text{\text{\text{\text{\text{\text{\text{\text{\text{\text{\text{\text{\text{\text{\text{\text{\text{\text{\text{\text{\text{\text{\text{\text{\text{\text{\text{\text{\text{\text{\tin}\text{\text{\text{\text{\text{\text{\text{\text{\text{\text{\text{\text{\text{\text{\text{\text{\text{\text{\text{\text{\text{\text{\text{\text{\text{\text{\text{\text{\text{\text{\text{\text{\text{\text{\text{\text{\text{\text{\text{\text{\text{\text{\text{\text{\text{\text{\text{\text{\text{\text{\text{\text{\text{\text{\text{\text{\text{\text{\text{\text{\text{\text{\text{\text{\text{\text{\text{\text{\text{\text{\text{\text{\text{\text{\tin}\text{\text{\text{\text{\text{\text{\text{\text{\text{\text{\text{\text{\text{\text{\text{\text{\text{\text{\text{\text{\text{\text{\text{\text{\text{\text{\text{\text{\text{\text{\text{\ti}}\\ \ti}\\\ \text{\text{\text{\text{\text{\text{\text{\text{\ti}\tint{\text{\text{\text{\text{\text{\text{\text{\text{\text{\ti}\tint{\text{\text{\text{\text{\text{\text{\text{\text{\texi}\titt{\text{\text{\text{\text{\text{\texi}\text{\text{\texi}\text{\text{\text{\text{\text{\text{\texi}\text{\text{\texi}\tex{	Lavender Lane	Its Northerly Limits	Both
Portree Crescent	escent	Valleyridge Drive	Valleyridge Drive	Both

1993 - 106 ; 1993-116 ; 1993-124 ; 1994-116 ; 1994-201 ; 1995-136 ; 1995-231 ; 1996-86 ; 1997-106 ; 1998-132 ; 1999-132 ; 1999-261 ; 2000-160; 2000-160; 2000-050; 2000-180; 2000-180; 2000-180; 2000-180; 2000-180; 2000-180; 2000-180; 2000-180; 2000-180; 2000-180; 2000-180; 2000-180; 2000-180; 2000-180; 2000-180; 2000-180; 2000-180; 2000-180; 2000-180; 2000-180; 2000-180; 2000-180; 2000-180; 2000-180; 2000-180; 2000-180; 2000-180; 2000-180; 2000-180; 2000-180; 2000-180; 2000-180; 2000-180; 2000-180; 2000-180; 2000-180; 2000-180; 2000-180; 2000-180; 2000-180; 2000-180; 2000-180; 2000-180; 2000-180; 2000-180; 2000-180; 2000-180; 2000-180; 2000-180; 2000-180; 2000-180; 2000-180; 2000-180; 2000-180; 2000-180; 2000-180; 2000-180; 2000-180; 2000-180; 2000-180; 2000-180; 2000-180; 2000-180; 2000-180; 2000-180; 2000-180; 2000-180; 2000-180; 2000-180; 2000-180; 2000-180; 2000-180; 2000-180; 2000-180; 2000-180; 2000-180; 2000-180; 2000-180; 2000-180; 2000-180; 2000-180; 2000-180; 2000-180; 2000-180; 2000-180; 2000-180; 2000-180; 2000-180; 2000-180; 2000-180; 2000-180; 2000-180; 2000-180; 2000-180; 2000-180; 2000-180; 2000-180; 2000-180; 2000-180; 2000-180; 2000-180; 2000-180; 2000-180; 2000-180; 2000-180; 2000-180; 2000-180; 2000-180; 2000-180; 2000-180; 2000-180; 2000-180; 2000-180; 2000-180; 2000-180; 2000-180; 2000-180; 2000-180; 2000-180; 2000-180; 2000-180; 2000-180; 2000-180; 2000-180; 2000-180; 2000-180; 2000-180; 2000-180; 2000-180; 2000-180; 2000-180; 2000-180; 2000-180; 2000-180; 2000-180; 2000-180; 2000-180; 2000-180; 2000-180; 2000-180; 2000-180; 2000-180; 2000-180; 2000-180; 2000-180; 2000-180; 2000-180; 2000-180; 2000-180; 2000-180; 2000-180; 2000-180; 2000-180; 2000-180; 2000-180; 2000-180; 2000-180; 2000-180; 2000-180; 2000-180; 2000-180; 2000-180; 2000-180; 2000-180; 2000-180; 2000-180; 2000-180; 2000-180; 2000-180; 2000-180; 2000-180; 2000-180; 2000-180; 2000-180; 2000-180; 2000-180; 2000-180; 2000-180; 2000-180; 2000-180; 2000-180; 2000-180; 2000-180; 2000-180; 2000-180; 2000-180; 2000-180; 2000-180; 200 Amended by By-law: 1985-201; 1985-703; 1987-100; 1988-56; 1989-219; 1980-28; 1990-201; 1990-224; 1991-45; 1991-225; 1991-225; 1991-270; 1992-99; 1992-184; July 1985; April 1986; March 1987; Feb. 1988; May '989; Sept. 1989; Sept. 1990; Oct. 1990; Feb. 1991; Aug. 1991; Nov. 1991; May 1992; Aug. 199

Page No.: 138E Schedule "6"

2010-138; 2013-097; Aug. 2010; Dec. 2013;






Column 1 Highway	Column 2 <u>Location From</u>	Column 3 Location To	Column 4 Side(s)
Portland Drive	Bristol Circle	Bristol Circle	Both
Postmaster Drive	Heritage Way	Dundas Street West	Both
Postridge Drive	Trafalgar Roac	Dundas Street East	Both
Potters Wheel Crescent	Pilgrims Way	Pilgrims Way	Both
Presquile Drive	Arrowhead Drive	Wasaga Drive	Both

Page No.: 139 Schedule "6"

Amended by By-law: 1985-201; 1986-78; 1987-100; 1988-56; 1989-24; 1989-219; 1990-201; 1990-201; 1990-221; 1991-226; 1991-226; 1991-226; 1991-220; 1992-99; 1992-99; 1992-99; 1992-99; 1992-99; 1992-99; 1992-99; 1992-99; 1992-99; 1992-99; 1992-99; 1992-99; 1992-99; 1992-99; 1992-99; 1992-99; 1992-99; 1992-99; 1992-99; 1992-99; 1992-99; 1992-99; 1992-99; 1992-99; 1992-99; 1992-99; 1992-99; 1992-99; 1992-99; 1992-99; 1992-99; 1992-99; 1992-99; 1992-99; 1992-99; 1992-99; 1992-99; 1992-99; 1992-99; 1992-99; 1992-99; 1992-99; 1992-99; 1992-99; 1992-99; 1992-99; 1992-99; 1992-99; 1992-99; 1992-99; 1992-99; 1992-99; 1992-99; 1992-99; 1992-99; 1992-99; 1992-99; 1992-99; 1992-99; 1992-99; 1992-99; 1992-99; 1992-99; 1992-99; 1992-99; 1992-99; 1992-99; 1992-99; 1992-99; 1992-99; 1992-99; 1992-99; 1992-99; 1992-99; 1992-99; 1992-99; 1992-99; 1992-99; 1992-99; 1992-99; 1992-99; 1992-99; 1992-99; 1992-99; 1992-99; 1992-99; 1992-99; 1992-99; 1992-99; 1992-99; 1992-99; 1992-99; 1992-99; 1992-99; 1992-99; 1992-99; 1992-99; 1992-99; 1992-99; 1992-99; 1992-99; 1992-99; 1992-99; 1992-99; 1992-99; 1992-99; 1992-99; 1992-99; 1992-99; 1992-99; 1992-99; 1992-99; 1992-99; 1992-99; 1992-99; 1992-99; 1992-99; 1992-99; 1992-99; 1992-99; 1992-99; 1992-99; 1992-99; 1992-99; 1992-99; 1992-99; 1992-99; 1992-99; 1992-99; 1992-99; 1992-99; 1992-99; 1992-99; 1992-99; 1992-99; 1992-99; 1992-99; 1992-99; 1992-99; 1992-99; 1992-99; 1992-99; 1992-99; 1992-99; 1992-99; 1992-99; 1992-99; 1992-99; 1992-99; 1992-99; 1992-99; 1992-99; 1992-99; 1992-99; 1992-99; 1992-99; 1992-99; 1992-99; 1992-99; 1992-99; 1992-99; 1992-99; 1992-99; 1992-99; 1992-99; 1992-99; 1992-99; 1992-99; 1992-99; 1992-99; 1992-99; 1992-99; 1992-99; 1992-99; 1992-99; 1992-99; 1992-99; 1992-99; 1992-99; 1992-99; 1992-99; 1992-99; 1992-99; 1992-99; 1992-99; 1992-99; 1992-99; 1992-99; 1992-99; 1992-99; 1992-99; 1992-99; 1992-99; 1992-99; 1992-99; 1992-99; 1992-99; 1992-99; 1992-99; 1992-99; 1992-99; 1992-99; 1992-99; 1992-99; 1992-99; 1992-99; 1992-99; 1992-99; 1992-99; 1992-99; 1992-99; 1

1983 -106 ; 1993-116 ; 1993-126 ; 1993-214 ; 1994-136 ; 1995-136 ; 1995-231 ; 1995-58 ; 1995-58 ; 1995-164 ; 1999-164 ; 1999-164 ; 1999-167 ; 2000-050; 2000-050 ; 2000-180 ; 2000-042 ; 2000-180 ; 2000-042 ; 2000-180 ; 2000-042 ; 2000-180 ; 2000-042 ; 2000-180 ; 2000-042 ; 2000-180 ; 2000-042 ; 2000-042 ; 2000-042 ; 2000-042 ; 2000-042 ; 2000-042 ; 2000-042 ; 2000-042 ; 2000-042 ; 2000-042 ; 2000-042 ; 2000-042 ; 2000-042 ; 2000-042 ; 2000-042 ; 2000-042 ; 2000-042 ; 2000-042 ; 2000-042 ; 2000-042 ; 2000-042 ; 2000-042 ; 2000-042 ; 2000-042 ; 2000-042 ; 2000-042 ; 2000-042 ; 2000-042 ; 2000-042 ; 2000-042 ; 2000-042 ; 2000-042 ; 2000-042 ; 2000-042 ; 2000-042 ; 2000-042 ; 2000-042 ; 2000-042 ; 2000-042 ; 2000-042 ; 2000-042 ; 2000-042 ; 2000-042 ; 2000-042 ; 2000-042 ; 2000-042 ; 2000-042 ; 2000-042 ; 2000-042 ; 2000-042 ; 2000-042 ; 2000-042 ; 2000-042 ; 2000-042 ; 2000-042 ; 2000-042 ; 2000-042 ; 2000-042 ; 2000-042 ; 2000-042 ; 2000-042 ; 2000-042 ; 2000-042 ; 2000-042 ; 2000-042 ; 2000-042 ; 2000-042 ; 2000-042 ; 2000-042 ; 2000-042 ; 2000-042 ; 2000-042 ; 2000-042 ; 2000-042 ; 2000-042 ; 2000-042 ; 2000-042 ; 2000-042 ; 2000-042 ; 2000-042 ; 2000-042 ; 2000-042 ; 2000-042 ; 2000-042 ; 2000-042 ; 2000-042 ; 2000-042 ; 2000-042 ; 2000-042 ; 2000-042 ; 2000-042 ; 2000-042 ; 2000-042 ; 2000-042 ; 2000-042 ; 2000-042 ; 2000-042 ; 2000-042 ; 2000-042 ; 2000-042 ; 2000-042 ; 2000-042 ; 2000-042 ; 2000-042 ; 2000-042 ; 2000-042 ; 2000-042 ; 2000-042 ; 2000-042 ; 2000-042 ; 2000-042 ; 2000-042 ; 2000-042 ; 2000-042 ; 2000-042 ; 2000-042 ; 2000-042 ; 2000-042 ; 2000-042 ; 2000-042 ; 2000-042 ; 2000-042 ; 2000-042 ; 2000-042 ; 2000-042 ; 2000-042 ; 2000-042 ; 2000-042 ; 2000-042 ; 2000-042 ; 2000-042 ; 2000-042 ; 2000-042 ; 2000-042 ; 2000-042 ; 2000-042 ; 2000-042 ; 2000-042 ; 2000-042 ; 2000-042 ; 2000-042 ; 2000-042 ; 2000-042 ; 2000-042 ; 2000-042 ; 2000-042 ; 2000-042 ; 2000-042 ; 2000-042 ; 2000-042 ; 2000-042 ; 2000-042 ; 2000-042 ; 2000-042 ; 2000-042 ; 2000-042 ; 2000-042 ; 2000-042 ; 2000-042 ; 2000-042 ; 20

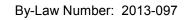




Column 1 Highway_	Column 2 <u>Location From</u>	Column 3 <u>Location To</u>	Column 4 Side(s)
Prince Charles Drive	Bartos Drive	St. Augustine Drive	Both
Prince John Circle	Kingsway Drive	Kingsway Drive	Both
Prince Michael Drive	North Ridge Trail	Dundas Street	Both
Princess Anne Court	Prince Charles Drive	Its Northerly Limits	Both
Princess Royal Court	Princess Royal Court	McCraney Street West	Both
Princeton Crescent	Martindale Avenue	Martindale Avenue	Both
Progress Court	Its Southerly Limits	South Service Road West	Both
Proudfoot Trail	Westoak Trails Boulevard	Dundas Street West	Both
Providence Road	Over Its Entire Length		Both

Page No.: 139A Schedule "6" Amended by By-law: 1985-201; 1986-78; 1987-100; 1988-56; 1989-219; 1990-28; 1990-201; 1990-224; 1991-225; 1991-225; 1991-225; 1991-225; 1991-225; 1991-225; 1991-225; 1991-225; 1991-225; 1991-225; 1991-225; 1991-225; 1991-225; 1991-225; 1991-225; 1991-225; 1991-225; 1991-225; 1991-225; 1991-225; 1991-225; 1991-225; 1991-225; 1991-225; 1991-225; 1991-225; 1991-225; 1991-225; 1991-225; 1991-225; 1991-225; 1991-225; 1991-225; 1991-225; 1991-225; 1991-225; 1991-225; 1991-225; 1991-225; 1991-225; 1991-225; 1991-225; 1991-225; 1991-225; 1991-225; 1991-225; 1991-225; 1991-225; 1991-225; 1991-225; 1991-225; 1991-225; 1991-225; 1991-225; 1991-225; 1991-225; 1991-225; 1991-225; 1991-225; 1991-225; 1991-225; 1991-225; 1991-225; 1991-225; 1991-225; 1991-225; 1991-225; 1991-225; 1991-225; 1991-225; 1991-225; 1991-225; 1991-225; 1991-225; 1991-225; 1991-225; 1991-225; 1991-225; 1991-225; 1991-225; 1991-225; 1991-225; 1991-225; 1991-225; 1991-225; 1991-225; 1991-225; 1991-225; 1991-225; 1991-225; 1991-225; 1991-225; 1991-225; 1991-225; 1991-225; 1991-225; 1991-225; 1991-225; 1991-225; 1991-225; 1991-225; 1991-225; 1991-225; 1991-225; 1991-225; 1991-225; 1991-225; 1991-225; 1991-225; 1991-225; 1991-225; 1991-225; 1991-225; 1991-225; 1991-225; 1991-225; 1991-225; 1991-225; 1991-225; 1991-225; 1991-225; 1991-225; 1991-225; 1991-225; 1991-225; 1991-225; 1991-225; 1991-225; 1991-225; 1991-225; 1991-225; 1991-225; 1991-225; 1991-225; 1991-225; 1991-225; 1991-225; 1991-225; 1991-225; 1991-225; 1991-225; 1991-225; 1991-225; 1991-225; 1991-225; 1991-225; 1991-225; 1991-225; 1991-225; 1991-225; 1991-225; 1991-225; 1991-225; 1991-225; 1991-225; 1991-225; 1991-225; 1991-225; 1991-225; 1991-225; 1991-225; 1991-225; 1991-225; 1991-225; 1991-225; 1991-225; 1991-225; 1991-225; 1991-225; 1991-225; 1991-225; 1991-225; 1991-225; 1991-225; 1991-225; 1991-225; 1991-225; 1991-225; 1991-225; 1991-225; 1991-225; 1991-225; 1991-225; 1991-225; 1991-225; 1991-225; 1991-225; 1991-225; 1991-225; 1991-225; 1991-225; 1991-225; 1991-225; 1991-225; 1991-225;

1993 - 106 ; 1993-116 ; 1993-121 ; 1994-115 ; 1994-116 ; 1995-136 ; 1995-231 ; 1995-58 ; 1997-106 ; 1996-164 ; 1999-132 ; 1999-361 ; 2000-460 ; 2000-460 ; 2007-488 ; 2007-488 ; 2007-488 ; 2007-489 ; 2007-489 ; 2007-489 ; 2007-489 ; 2007-489 ; 2007-489 ; 2007-489 ; 2007-489 ; 2007-489 ; 2007-489 ; 2007-489 ; 2007-489 ; 2007-489 ; 2007-489 ; 2007-489 ; 2007-489 ; 2007-489 ; 2007-489 ; 2007-489 ; 2007-489 ; 2007-489 ; 2007-489 ; 2007-489 ; 2007-489 ; 2007-489 ; 2007-489 ; 2007-489 ; 2007-489 ; 2007-489 ; 2007-489 ; 2007-489 ; 2007-489 ; 2007-489 ; 2007-489 ; 2007-489 ; 2007-489 ; 2007-489 ; 2007-489 ; 2007-489 ; 2007-489 ; 2007-489 ; 2007-489 ; 2007-489 ; 2007-489 ; 2007-489 ; 2007-489 ; 2007-489 ; 2007-489 ; 2007-489 ; 2007-489 ; 2007-489 ; 2007-489 ; 2007-489 ; 2007-489 ; 2007-489 ; 2007-489 ; 2007-489 ; 2007-489 ; 2007-489 ; 2007-489 ; 2007-489 ; 2007-489 ; 2007-489 ; 2007-489 ; 2007-489 ; 2007-489 ; 2007-489 ; 2007-489 ; 2007-489 ; 2007-489 ; 2007-489 ; 2007-489 ; 2007-489 ; 2007-489 ; 2007-489 ; 2007-489 ; 2007-489 ; 2007-489 ; 2007-489 ; 2007-489 ; 2007-489 ; 2007-489 ; 2007-489 ; 2007-489 ; 2007-489 ; 2007-489 ; 2007-489 ; 2007-489 ; 2007-489 ; 2007-489 ; 2007-489 ; 2007-489 ; 2007-489 ; 2007-489 ; 2007-489 ; 2007-489 ; 2007-489 ; 2007-489 ; 2007-489 ; 2007-489 ; 2007-489 ; 2007-489 ; 2007-489 ; 2007-489 ; 2007-489 ; 2007-489 ; 2007-489 ; 2007-489 ; 2007-489 ; 2007-489 ; 2007-489 ; 2007-489 ; 2007-489 ; 2007-489 ; 2007-489 ; 2007-489 ; 2007-489 ; 2007-489 ; 2007-489 ; 2007-489 ; 2007-489 ; 2007-489 ; 2007-489 ; 2007-489 ; 2007-489 ; 2007-489 ; 2007-489 ; 2007-489 ; 2007-489 ; 2007-489 ; 2007-489 ; 2007-489 ; 2007-489 ; 2007-489 ; 2007-489 ; 2007-489 ; 2007-489 ; 2007-489 ; 2007-489 ; 2007-489 ; 2007-489 ; 2007-489 ; 2007-489 ; 2007-489 ; 2007-489 ; 2007-489 ; 2007-489 ; 2007-489 ; 2007-489 ; 2007-489 ; 2007-489 ; 2007-489 ; 2007-489 ; 2007-489 ; 2007-489 ; 2007-489 ; 2007-489 ; 2007-489 ; 2007-489 ; 2007-489 ; 2007-489 ; 2007-489 ; 2007-489 ; 2007-489 ; 2007-489 ; 2007-489 ; 2007-489 ; 2007-489 ; 2007-489 ;





Schedule "12" - 241 -

SCHEDULE "12" SECTION 7(1) (Cont'd) THROUGH HIGHWAYS - STOP

Column 3 Location To

Northerly Side of Sewell Drive Its Northerly Limits

> Northerly side of Sewell Drive Northerly side of Miller Road

Lake Ontario

Nautical Boulevard Napier Crescent Nadia Place

Navy Street Navy Street Navy Street Navy Street

Easterly side of Great Lakes Boulevard Southerly side of Robinson Street

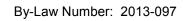
Southerly side of Lakeshore Road Easterly side of Great Lakes Boulevard

Southerly side of Randall Street Southerly side of Water Street

Northerly side of Lakeshore Road Northerly side of Robinson Street

Northerly side of Randall Street

1999-077; 2013-097; April 1999; Dec. 2013; Amended by By-law:






## SCHEDULE "12" SECTION 7(1) THROUGH HIGHWAYS - STOP

Column 1 Highway	<u>Column 2</u> <u>Location From</u>	Column 3 Location To
Nelson Street	Northerly side of Ontario Street	Southerly side of Marine Drive
Nelson Street	Northerly side of Marine Drive	Southerly side of Lakeshore Road West
Nelson Street	Northerly side of Lakeshore Road West	Southerly side of Hixon Street
Nena Crescent	Southerly side of Kestell Boulevard	Westerly side of Woodington Lane/Nena Crescent
Nena Crescent	Northerly side of Nena Crescent	Southerly side of Kestell Boulevard
Nettlecreek Crescent	Easterly side of Dashwood Drive	Easterly side of Dashwood Drive
Newcastle Crescent	Northerly side of Pine Glen Road	Northerly side of Pine Glen Road
Newton Road	Northerly side of Ridge Drive	Southerly side of Sewell Drive
New Wood Drive	Easterly side of Howell Road	Southerly side of River Glen Boulevard

Schedule "12" -242 -



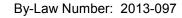


## SECTION 7(1) (Cont'd) THROUGH HIGHWAYS - STC

المارك	Column 1 Highway Defended into North Coming Dood West	Column 2 Location From	Column 3 Location To
	Property Numbers 200, 208, 210, 220, 230 and 240	Southerly side of Notifi Selvice Road West	A Point 10 Metres Southerly
	Northwood Drive	Easterly side of Old Abbey Lane	Its Easterly Limits
	Notley Crescent	Westerly side of Montrose Abbey Drive	Westerly side of Montrose Abbey Drive
_	Nottingham Drive	Estserly side of Princeton Crescent	Westerly side of Martindale Avenue
	Nottinghill Gate	Northerly side of the North Service Road West	Southerly side of Old Abbey Lane/Edgehill Place
_	Nottinghill Gate	Northerly side of Old Abbey Lane/Edgehill Place	Easterly side of Monks Passage
-	Nottinghill Gate	Westerly side of Monks Passage	Easterly side of Pilgrims Way
_	Nottinghill Gate	Westerly side of Pilgrims Way	Southerly side of Monastery Drive/Barberry Green
_	Nottinghill Gate	Northerly side of Monastery Drive/ Barberry Green	Southerly side of Pilgrims Way (Northerly Intersection)
	Nottinghill Gate	Northerly side of Pilgrims Way (Northerly Intersection)	Southerly side of the Upper Middle Road West

; 1986-78, 1994-77; 2007-088; 2013-097; ; April 1986; May 1994; July 2007; Dec. 2013;

Amended by By-law;





SCHEDULE "12" SECTION 7(1) - (Cont'd) THROUGH HIGHWAYS - STOP

Column 3 Location To Column 2 Location From

Northerly side of Glen Valley Road Northerly side of Glen Valley Road

Southerly side of Oak Bliss Crescent Northerly side of Glen Valley Road

Its Easterly Limits

Easterly side of Monks Passage

Southerly side of River Oaks Boulevard East Westerly side of Trafalgar Road

Oak Park Boulevard

Oak Springs Road

Oak Walk Drive

Oakdale Drive

Oak Meadow Road

Oak Bliss Crescent

Column 1 Highway

Oak Hollow

Northerly side of Upper Middle Road East Southerly side of Dundas Street East

Its Westerly Limits Its Easterly Limits Its Easterly Limits

Westerly side of Taunton Road

Easterly side of Oxford Avenue

Northerly side of Westoak Trails Boulevard Easterly side of Nottinghill Gate

Oakery Woods Place

Oakhaven Drive Oakhaven Drive Oakhaven Drive

Oakhill Drive

Northerly side of Weeping Willow Drive / Sagewood Crescent Northerly side of Pinecliff Road

Westerly side of Maple Grove Drive

Easterly side of Colchester Drive

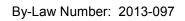
Southerly side of Weeping Willow Drive / Sagewood Crescent

Southerly side of Pinecliff Rcad

Southerly side of Pine Glen Road

Schedule "12" - 245 -

Amended by By-law; 1987-100; 1989-84; 1993-123; 1997-106; 2001-209; 2013-097; Mar. 1987; May 1969; Aug. 1993; June 1997; Nov. 2001; Dec. 2013;






SECTION 7(1) - (Cont'd) HROUGH HIGHWAYS - STO

Column 1 Highway	Column 2 Location From	Column 3 Location To
Oakmead Boulevard	Northerly side of Upper Middle Road East	Southerly side of River Oaks Boulevard East
Oakmead Boulevard	Northerly side of River Oaks Boulevard East	Southerly side of Grand Ravine Drive
Oakpoint Road	Northerly side of Westview Terrace	Southerly side of Westoak Trails Boulevard
Oakville Place Drive	Southerly side of Iroquois Shore Road	Westerly side of Trafalgar Road
Oakwood Crescent	Northerly side of River Side Drive	Southerly side of South Forster Park Drive
O'Donahue Avenue	Easterly side of McDowell Avenue	Northerly side of Munn's Avenue West
Odessa Crescent	Westerly side of Oxford Avenue	Westerly side of Oxford Avenue
Old Abbey Lane	Easterly side of Fourth Line	A point 40 metres south of Priory Court
Old Abbey Lane	A point 40 metres south of Priory Court	Southerly side of Dorval Drive
Old Bridle Path	Northerly side of Pleasan View Court	Easterly side of Montrose Abbey Drive
Old Bronte Road	Northerly side of Pine Glen Road	Southerly side of Dundas Street West
Old Bronte Road	Northerly side of Dundas Street West	Easterly side of Bronte Road
Old Carriage Way	Westerly side of Monks Passage	Westerly side of Monks Passage
Old Colony Road	Northerly side of Pilgrims Way	Northerly side of Rushbrooke Drive (Fasterly Intersection)

Amended by By-law: 1985-201; 1987-100; 1988-56; 1991-270; 1994-201; 1998-164; 2001-209; 2009-036; 2010-101; 2013-097; July 1985; Mar. 1987; Feb. 1988; Nov. 1994; July 1998; Nov. 2001; March 2009; May 2010; Dec. 2013;





SCHEDULE "12" SECTION 7(1) THROUGH HIGHWAYS - STOP

Westerly side of Stoneybrook Trail Its Easterly Limits Column 3 Location To Easterly side of Bishops Gate Column 2 Location From

Northerly side of Cornwall Road Easterly Side of Third Line

Old Lakeshore Road

Old Oak Drive Old Oak Drive Old Post Drive

Old Mill Road

Old English Lane

Its Northerly Limits

Southerly side of Glen Valley Road Northerly side of Glen Valley Road

Westerly side of Westoak Trails Boulevard Southerly side of Glen Valley Road

Easterly side of Monks Passage Westerly side of Oxford Avenue

Northerly side of Roxborough Drive Westerly side of Oxford Avenue

Northerly side of McCraney Street W Its Westerly limits

> Ontario Street Orchard Drive

Onslow Court

Oliver Place

Westerly side of Woodale Avenue Westerly side of Burton Road

Souterly side of Culham Street Westerly side of Sixth Line

Osborne Crescent

Osprey Lane

Orsett Street

Oriole Drive

Northerly side of Gulledge Trail

Southerly side of Culham Street

Southerly side of Pinecliff Road

Easterly side of Glen Oak Drive

Easterly side of Burton Road

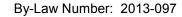
Its Westerly Limits

Its Easterly Limits

Westerly side of Orsett Street

Amended by By-law; 1985-201; 1987-100; 1988-56; 1991-270; 1994-201; 1998-164; 2001-209; 2009-036; 2010-101; 2013-097; July 1985; Mar. 1987; Feb. 1988; Nov. 1991; Nov. 1994; July 1998; Nov. 2001; March 2009; May 2010; Dec. 2013;

Schedule "12" - 247 -





SCHEDULE "12" NON – CONNECTING LINK – (Cont'd) SECTION 7(1) THROUGH HIGHWAYS - STOP

Column 2 Location From

Outlook Terrace

Overfield Road Overfield Road

Otter Crescent

Column 1 Highway

Easterly side of Oxford Avenue Its Northerly limits Easterly side of Oxford Avenue

Southerly side of Westoak Trails Boulevard Easterly side of Monks Passage

Southerly side Waubanoka Way Its Westerly Limits Northerly side of Westoak Trails Boulevard Northerly side of Glenfield Road

Northerly side of Upper Middle Road West Northerly side of McCraney Street West Southerly side of Waubanoka Way Westerly side of Richards Crescent Northerly side of Bingham Road

Owlridge Drive

Overton Place

Oxford Avenue Oxford Avenue

Oxford Avenue Oxford Avenue

South side of River Oaks Boulevard West South side of Upper Middle Road West South side of McCraney Street West

Northerly side of Culham Street

Westerly side of Oxford Avenue

Its Southerly limits

Its Northerly Limits

Northerly side of Richards Crescent Northerly side of Roxborough Drive South side of Culnam Street

Pianted Post Court

Oxlow Drive

Paperbirch Lane

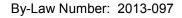
Pallatine Drive

Southerly side of Abbeywood Drive Northerly side of Sewell Drive

Westerly side of Montclair Drive Easterly side of Bridlewood Trail

Schedule "12" - 248 -

Amended by By-law; 1985-201; 1987-100; 1988-56; 1991-270; 1994-201; 1998-164; 2001-209; 2009-036; 2010-101; 2013-097; July 1995; Mar. 1987; Feb. 1988; Nov. 1991; Nov. 1994; July 1998; Nov. 2001; March 2009; May 2010; Dec. 2073;





SCHEDULE "12" SECTION 7(1) THROUGH HIGHWAYS - STOP

Column 3 Location To

Southerly side of Lakeshore Road East Southerly side of Pine Glen Road Northerly side of Springdale Road

Southerly side of Oak Park Boulevard Southerly side of Sewell Drive

Northerly side of Glenashton Drive

Parkhaven Boulevard

Parkglen Avenue

Park Avenue

Southerly side of The Esplanade

Column 2 Location From

Northerly side of Queen's Avenue

Easterly side of Martindale Avenue Southerly side of Old Abbey Lane Easterly side of Deer Park Road Westerly side of Chatsworth Avenue

Easterly side of Martindale Avenue

Easterly side of Weldon Avenue Its Northerly Limits Southerly side of Old Abbey Lane

Easterly side of Fourth Line

Parkridge Crescent

Parkhurst Drive Parklane Road

Parkhill Road

Parkwood Court

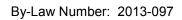
Parsons Lane Patricia Drive Patricia Drive

Parkside Drive

Easterly side of Old Colony Road Northerly side of Lakeshore Road E Westerly side of Rushbrooke Drive Northerly side of Jeanette Drive Westerly side of Burton Road

Northerly side of Rebecca Street Easterly side of Burton Road Schedule "12" - 249 -

Amended by By-law; 1985-201; 1987-100; 1988-56; 2001-209; 2007-172; 2013-097; July 1985; Mar. 1987; Feb. 1988; Nov. 2001; Oct. 2007; Dec. 2013;



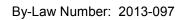


## SECTION 7(1) HROUGH HIGHWAYS - ST

Column 1 Highwa <u>y</u>	Column 2 Location From	Column 3 Location To
Peachtree Lane	Northerly side of Golden Orchard Trail	Southerly side of Westoak Trails Boulevard
Pearson Drive	Northerly side of Northerly Service Road East Southerly side of Leighland Avenue	Southerly side of Leighland Avenue
Peartree Circle	Northerly side of Greenridge Circle	Northerly side of Peartree Circle
Pebblestone Court	Southerly side of Glenayr Gate	Its Southerly limits
Peerless Court	Northerly side of McCraney Street	Its Northerly Limits
Pelee Boulevard	Southerly side of River Oaks Boulevard East	Its Southerly limits
Pell Crescent	Northerly side of Westoak Trails Boulevard	Northerly side of Westoak Trails Boulevard
Pembroke Drive	Southerly side of Upper Middle Road West	Northerly side of Miller Road
Penrose Lane	Northerly side of Rosegate Way	Westerly side of Dalebrook Drive
Pepperbush Place	Easterly side of Oakhaven Drive	Northerly side of Pepperbush Place
Pheasant Lane	Northerly side of Sandpiper Road	Southerly side of Westoak Trails Boulevard
Pilgrims Way	Southerly side of Nottinghill Gate (southerly intersection)	Southerly side of Abbeywood Drive
Pilgrims Way	Northerly side of Abbeywood Drive	Southerly side of Glen Abbey Gate
Pilgrims Way	Northerly side of Glen Abbey Gate	Westerly side of Bishops Gate
Pilgrims Way	Easterly side of Bishops Gate	Westerly side of Nottinghill Gate (Northerly Intersection)

Schedule "12" - 250 -

Amended by By-law, 1986-78; 1987-100; 1992-99; 2001-209; 2013-097; Apr. 1986; Mar. 1987; May 1992; Nov. 2001; Dec.2013;



Schedule "12" - 254 -

2006-179; 2007-184; 2013-097; Oct. 2006; Nov. 2007; Dec. 2013;

2001-209; Nov. 2001;

2000-180; Sept. 2000; N

1985-201; 1986-78; 1989-84; 1990-28; 2000-050; July 1985; Apr. 1986; May 1989; Feb. 1990; May 2000;

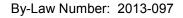
Amended by By-law:



Page No.: 254

SECTION 7(1) HROUGH HIGHWAYS - STO

0 0 0 0 0	Its Southerly limits Westerly side of Woodridge Way Southerly Side of Cedar Grove Boulevard Its Northarly Limits Southerly side of Upper Middle Road West Southerly side of Westoak Trails Boulevard Southerly side of Woodcrest Drive / Springdale Road Southerly side of Woodcrest Drive / Springdale Road Southerly side of Dundas Street West Westerly side of Dalebrook Drive Southerly side of Dalebrook Drive Southerly side of Dalebrook Drive Canadian Tire Driveway
Postridge Drive Northerfy side of English Lane / Canadian Lire Driveway Potters Wheel Crescent Southerfy side of Pilgrims Way	Southerly side of Dundas Street East Southerly side of Pilgrims Way





Page No.: 254A

SCHEDULE "12" SECTION 7(1) THROUGH HIGHWAYS - STOP

Northerly side of Pine Glen Road / Glenayr Gate Southerly side of South Service Road West Northerly side of Westoak Trails Boulevard Northerly side of Prince Charles Drive Westerly side of McCraney Streeet W. Northerly side of Martindale Avenue Northerly Side of Martindale Avenue Northerly side of Waubanoka Way Northerly side of North Ridge Trail Westerly Side of Old Abbey Lane Northerly side of Arrowhead Road Northerly Side of Kingsway Drive Westerly Side of Kerr Street Princess Royal Court Prince Charles Drive Prince Michael Drive Princes Anne Court Princeton Crescent Princeton Crescent Prince John Circle Presquile Drive Proudfoot Trail Progress Court Proudfoot Trail Proudfoot Trail Priory Court

Southerly side of Dundas Street East Northerly Side of Martindale Avenue

Northerly Side of Kingsway Drive

Its Northerly Limits Its Westerly Limits

Easterly Side of St. Augustine Drive

Sotherly side Craigleith Road

Schedule "12" - 254 A-

2001-209; 2013-097; Nov. 2001; Dec. 2013;

2000-050; 2000-180; May 2000; Sept. 2000;

1985-201; 1986-78; 1989-84; 1990-28; July 1985; Apr. 1986; May 1989; Feb. 1990;

Amended by By-law:

Easterly side of Hampstead Road

Providence Road

Southerly side of Pine Glen Road / Glenayr Gate

Southerly side of Waubanoka Way

Northerly side of Martindale Avenue

Its Northerly Limits Its Southerly Limits Southerly side of Dundas Street West

Its Southerly limits