

# Appendix A

## THE CORPORATION OF THE TOWN OF OAKVILLE

# **BY-LAW NUMBER 2011-143**

A by-law to amend By-law 1984-1 (The Traffic By-law)

WHEREAS it is desirable to amend By-law 1984-1 by:

- a) Introducing a "No Parking at Anytime" restrictions on both sides of FIDDLERS WAY over its entire length; and
- b) Introducing "No Parking for Restricted Times" 2 hours prohibitions Monday to Saturday, 9:00 a.m. to 6:00 p.m. along both sides of LAKESHORE ROAD EAST from NAVY STREET to ALLAN STREET; and
- c) Introducing a "No Stopping at Anytime" restrictions on both sides of FIDDLERS WAY over its entire length; and
- b) Introducing Through Highways Stop provisions on CHALMERS STREET from the NORTHERLY SIDE OF LAKESHORE ROAD WEST to the SOUTHERLY SIDE OF RIVERVIEW STREET (northerly intersection); and
- c) Introducing Through Highways Stop provisions on CHALMERS STREET from the NORTHERLY SIDE OF RIVERVIEW STREET (northerly intersection) to the WESTERLY SIDE OF MISSISSAGA STREET; and
- d) Introducing Through Highways Stop provisions on DEANE AVENUE from the WESTERLY SIDE OF KERR STREET to the EASTERLY SIDE OF FELAN AVENUE; and
- e) Introducing Through Highways Stop provisions on DEANE AVENUE from the WESTERLY SIDE OF FELAN AVENUE to the EASTERLY SIDE OF MAURICE DRIVE; and
- f) Introducing Through Highways Stop provisions on DEANE AVENUE from the WESTERLY SIDE OF MAURICE DRIVE to the EASTERLY SIDE OF MARGARET DRIVE; and

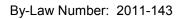


- g) Introducing Through Highways Stop provisions on MAURICE DRIVE from the NORTHERLY SIDE OF REBECCA STREET to the SOUTHERLY SIDE OF DEANE AVENUE; and
- h) Introducing Through Highways Stop provisions on MAURICE DRIVE from the NORTHERLY SIDE OF DEANE AVENUE to the SOUTHERLY SIDE OF ELMWOOD ROAD; and
- i) Introducing a 40 km/h Rate of Speed on ARROWHEAD ROAD from RIDEAU DRIVE to MEADOWRIDGE DRIVE.

## **COUNCIL ENACTS AS FOLLOWS:**

- a) Deleting page 46B and substituting page 46B as set out in Schedule "1" of this bylaw; and
- b) Deleting page 101 and substituting page 101 as set out in Schedule "3" of this bylaw; and
- c) Deleting page 128E and substituting page 128E as set out in Schedule "6" of this bylaw; and
- d) Deleting page 186 and substituting page 186 as set out in Schedule "12" of this bylaw; and
- e) Deleting page 193 and substituting page 193 as set out in Schedule "12" of this bylaw; and
- f) Deleting page 234 and substituting page 234 as set out in Schedule "12" of this bylaw; and
- g) Deleting page 342 and substituting page 342 as set out in Schedule "23" of this bylaw.

PASSED this 13 <sup>th</sup> day of December 2011	
MAYOR	CLERK





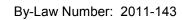
SCHEDULE "4" SECTION 6(3) NO PARKING AT ANYTIME – SIGNS ON DISPLAY

Column 1 Highwa <u>v</u>	Column 2 <u>Location From</u>	Column 3 <u>Location To</u>	Column 4 Side(s)
Felhaber Crescent	North Ridge Trail	North Ridge Trail	Both
Fernlea Cresoent	Grand Ravine Drive	Grand Ravine Drive	Both
Fiddlers Way	Over Its Entire Length		Both
First Street	Lake Ontario	Lakeshore Road East	Both
Florence Drive	Its Easterly Limits	Kerr Street	Both
Ford Drive	Chancery Lane West	Upper Middle Road East	Both

Amended by By-law: 1985-201; 1986-78; 1987-100; 1988-56; 1989-84; 1989-28; 1991-42; 1991-425; 1991-226; 1991-270; 1992-99; 1992-106; 1993-103; 1993-214; June 1985; April 1986; May 1985; Feb. 1988; May 1989; Feb. 1990; Feb. 1991; Aug. 1991; Sept. 1991; May 1985; June 1993; Lec. 1993; Dec. 1993; De

Page No∴ 46B Schedule "1"

1994-115; 1894-201; 1995-136; 1995-231; 1995-58; 1997-108; 1898-164; 1999-132; 1999-281; 2000-160; 2002-042; 2011-143; Aug. 1994; Aug. 1994; Aug. 1995; Dec. 1995; April 1996; June 1997; July 1998; Aug. 1999; Dec. 1999; May 2000; Sept. 2000; May 2002; Nov. 2011;





SCHEDULE "3"

NON-CONNECTING LINK - (Cont'd)

SECTION 5(4) (b)

NO PARKING FOR RESTRICTED TIMES - SIGNS ON DISPLAY

Page No: 101

<u>Column 6</u> <u>Period of Time</u>	2 Hours	No Parking at Anytime during this period				
Column 5 Time(s) or Day(s)	Monday to Saturday 9:00 a.m. to 6:00 p.m.	Monday to Friday 8:00 a.m. to 5:00 p.m.	Monday to Friday 8:00 a.m. to 5:00 p.m.	Monday to Friday 8:00 a.m. to 5:00 p.m.	Monday to Friday 8:00 a.m. to 5:00 p.m.	Monday to Friday 8:00 a.m. to 5:00 p.m.
Column 4 Side(s)	Both	South	Northerly	Both	Both	Both
Column 3 Location To	Allan Street	Reynolds Street	House Number 1582	Lindsay Drive	Leewood Drive	
<u>Column 2</u> <u>Location From</u>	Navy Street	Trafalgar Road	Grosvenor Street	Dorval Drive	North Service Road West	Its Entire Length
Column 1 Highway	Lakeshore Road East Navy Street	Lawson Street	Lancaster Drive	Leewood Drive	Lindsay Drive	Litchfield Road

Schedul

Amended by By-law; 1986-78; 1989-84; 1991-270; 2011-143; April 1986; May 1989; Nov. 1991; Dec. 2011;



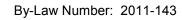


SCHEDULE "6" SECTION 5(9)(v) NO STOPPING AT ANYTIME – SIGNS ON DISPLAY

Column 1 <u>Highway</u>	Column 2 <u>Location From</u>	Column 3 <u>Location To</u>	Column 4 <u>Side(s)</u>
Felhaber Crescent	North Ridge Trail	North Ridge Trail	Both
Fernlea Crescent	Grand Ravine Drive	Grand Ravine Drive	Both
Fiddlers Way	Over Its Entire Length		Both
First Street	Lake Ontario	Lakeshore Road East	Both
Florence Drive	Its Easterly Limits	Kerr Street	Both
Ford Drive	Chancery Lane West	Upper Middle Road East	Both

Page No∴ 128E Schedule "6"

1983 -106 ; 1983-116 ; 1983-121 ; 1994-115 ; 1994-201 ; 1995-136 ; 1995-231 ; 1996-58 ; 1997-106 ; 1998-164 ; 1999-132 ; 1999-32 ; 2000-050; 2000-180; 2000-042; 2011-143; June 1993 ; June 1993 ; Aug 1993 ; Aug 1993 ; Aug 1994 ; Aug 1995 ; Dec 1995, April 1996; June 1997 ; Auly 1998; Aug 1999; Dec 1999 ; Aug 1994 ; Aug 1995 ; Dec 1995 ; Dec 1995 ; April 1996; June 1997 ; Auly 1998; Aug 1999 ; Aug 1999 ; Aug 1997 ; Aug 1995 ; Dec 1995 ; April 1996 ; April 1996 ; April 1998 ; Aug 1998 ; Aug 1997 ; Aug 1995 ; Aug 1995 ; April 1996 ; April 1997 ; Aug 1997 ; April 1998 ; Aug 1997 ; April 1998 ; April 1 Amended by By-law; 1885-201; 1886-781; 1987-100; 1988-56; 1989-84; 1889-219; 1890-201; 1890-201; 1991-45; 1991-425; 1991-226; 1991-270; 1992-99; 1992-184; 1991-202; 1





Page No.: 186

Schedule "12" - 186 -

SCHEDULE "12"
NON-CONNECTING LINK (Cont'd)
SECTION 7(1)
THROUGH HIGHWAYS - STOP

Column 2 Location From

Column 3 Location To

Westerly side of Prince John Circle

Northerly side of Lakeshore Road West

Northerly side of Riverview Street (northerly intersection)

Westerly side of Mississaga Street Southerly side of Riverview Street (northerly intersection) Northerly side of Kingsway Drive

South side of Cornwall Road

South side of Lakeshore Road East North side of Linbrook Road

Chamberlain Lane

Chalmers Street Chalmers Street

Chalfield Drive Column 1 Highway

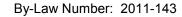
Charnwood Drive

Chancery Lane

Northside of Lakeshore Road East

South side of Elmhurst Avenue West side of Ford Drive

> 1988 - 56; 2011-143; Feb. 1988; Dec. 2011; Amended by By-law





Page No.: 193

Schedule "12" - 193 -

SCHEDULE "12" SECTION 7(1) THROUGH HIGHWAYS - STOP

Westerly side of Ridge Landing Column 3 Location To Northerly side of Westoak Trails Boulevard Dale Ridge Drive

Westerly side of Proudfoot Trail Its Southerly Limits Its Northerly limits Southerly side of Postridge Drive Northerly side of Cardinal Drive

Easterly side of Margaret Drive Easterly side of Maurice Drive Easterly side of Felan Avenue Northerly side of Pine Glen Road Westerly side of Felan Avenue Westerly side of Kerr Street

Dashwood Drive

Deane Avenue Deane Avenue

Dalebrook Drive Dalewood Drive

Column 1 Highway

Northerly side of Upper Middle Road West Westerly side of Maurice Drive

Southerly side of Aspen Forest Drive Northerly side of Sandpiper Road Deer Run Avenue Deer Park Road Deer Park Road Deane Avenue

Southerly side of Chatsworth Avenue

Southerly side of Sandpiper Road

Westerly side of Donnybrook Road

Its Southerly Limits

Easterly side of Pilgrims Way

Deerwood Trail

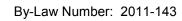
Its Easterly limits

Westerly side of West Ham Road

Westerly side of West Ham Road Northerly side of Devon Road Derby County Crescent Deramore Drive

1987-100; 2001-209; 2011-143; Mar. 1987; Nov. 2001; Dec. 2011;

Amended by By-law;





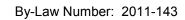
Page No∴ 234

Schedule "12" - 234 -

# SCHEDULE "12" NON- CONNECTING LINK ( Cont'd) SECTION 7(1) THROUGH HIGHWAYS - STOP

<u>Column 3</u> <u>Location To</u>	Southerly side of Rebecca Street	Southerly side of Deane Avenue	Southerly side of Elmwood Road	Northerly side of Montgomery Drive	Westerly side of Heritage Way
<u>Column 2</u> <u>Location From</u>	Northerly side of Lakeshore Road West	Northerly side of Rebecca Street	Northerly side of Deane Avenue	Easterly side of Pilgrims Way	Southerly side of Shipwright Road
<u>Column 1</u> <u>Highway</u>	Maurice Drive	Maurice Drive	Maurice Drive	Mayfair Road	Mayors Manor

Amended by By-law; 1989-84; 2004-115; 2011-143; May 1989; July 2004; Dec. 2011;



- Schedule "23" - 342 -

Amended by By-law; 1993-123; 1997-106; 2005-214; 2011- 143; Aug. 1993; June 1997; Dec. 2005; Dec. 2011;



Page No.: 342

	Column 4 Speed Limit Km/H	40	40	40	40	40	40	04
SCHEDULE "23" SECTION 12(1) (Cont'd) RATES OF SPEED - SIGNS ON DISPLAY	Column 3 Location To	Macdonald Road	Meadowridge Drive	A Point 310 metres North of Lakeshore Road East	Stewart Street	Shaffesbury Court	A Point 230 metres West of Caimcroft Road	Fourth Line
SI RATES OF	Column 2 Location From	Palmer Avenue	Rideau Drive	Lakeshore Road East	Prince Charles Drive	Property Line between Lots 7 and 8, R.P. M-585	Cairncroff Road	Third Line
	<u>Column 1</u> <u>Highway</u>	Allan Street	Arrowhead Road	Balsam Drive	Bartos Drive	Bayshire Drive	Braeside Drive	Bridge Road