

### THE CORPORATION OF THE TOWN OF OAKVILLE BY-LAW NUMBER 2025-053

A by-law to amend By-law 1984-1 (The Traffic By-law)

### WHEREAS is it desirable to amend By-law 1984-001 by:

- a) Introducing "No Parking at Anytime" restrictions on both sides of AUBREY TURQUAND TRAIL from SAW WHET BOULEVARD to QUEENS PLATE ROAD; and
- b) Introducing "No Parking at Anytime" restrictions on both sides of BADGER CRESCENT from MERTON ROAD to MERTON ROAD; and
- c) Introducing "No Parking at Anytime" restrictions on both sides of BELT LANE from MERTON ROAD to MERTON ROAD; and
- d) Introducing "No Parking at Anytime" restrictions on both sides of CHARLES CORNWALL AVENUE from SAW WHET BOULEVARD to QUEENS PLATE ROAD; and
- e) Introducing "No Parking at Anytime" restrictions on both sides of EDWARD LEAVER TRAIL from SAW WHET BOULEVARD to MERTON ROAD; and
- f) Introducing "No Parking at Anytime" restrictions on both sides of FELICITY GARDENS from EDWARD LEAVER TRAIL to EDWARD LEAVER TRAIL; and
- g) Introducing "No Parking at Anytime" restrictions on both sides of HYACINTH CRESCENT from SAW WHET BOULEVARD to SAW WHET BOULEVARD; and
- h) Introducing "No Parking at Anytime" restrictions on both sides of IRENE CRESCENT from QUEENS PLATE ROAD to QUEENS PLATE ROAD; and
- i) Introducing "No Parking at Anytime" restrictions on both sides of IRONBRIDGE ROAD from CHARLES CORNWALL AVENUE to EDWARD LEAVER TRAIL; and
- j) Introducing "No Parking at Anytime" restrictions on both sides of LANE 167 over ITS ENTIRE LENGTH; and
- k) Introducing "No Parking at Anytime" restrictions on both sides of LANE 168 over ITS ENTIRE LENGTH; and
- Introducing "No Parking at Anytime" restrictions on both sides of LANE 175 over ITS ENTIRE LENGTH; and
- m) Introducing "No Parking at Anytime" restrictions on both sides of LITTLEFIELD CRESCENT from MERTON ROAD to LANE 175 TRAIL; and



- n) Introducing "No Parking at Anytime" restrictions on both sides of MEADOWSIDE PATH from SAW WHET BOULEVARD to HYACINTH CRESCENT; and
- Introducing "No Parking at Anytime" restrictions on both sides of MERTON ROAD from CHARLES CORNWALL AVENUE to SAW WHET BOULEVARD; and
- p) Introducing "No Parking at Anytime" restrictions on both sides of PONDSIDE TRAIL from CHARLES CORNWALL AVENUE to EDWARD LEAVER TRAIL; and
- q) Introducing "No Parking at Anytime" restrictions on both sides of QUEENS PLATE ROAD from YELLOW ROSE CIRCLE to ITS SOUTHERLY LIMITS; and
- r) Introducing "No Parking at Anytime" restrictions on both sides of SAW WHET BOULEVARD from BRONTE ROAD to ITS EASTERLY LIMITS; and
- s) Introducing "No Parking at Anytime" restrictions on both sides of STAG HOLLOW from CHARLES CORNWALL AVENUE to ITS EASTERLY LIMITS; and
- t) Introducing "No Parking at Anytime" restrictions on both sides of TRAILSIDE DRIVE from HIDDEN TRAIL to ITS SOUTHERLY LIMITS; and
- u) Introducing "No Parking at Anytime" restrictions on both sides of YELLOW ROSE CRICLE over ITS ENTIRE LENGTH; and
- v) Introducing "No Stopping at Anytime" restrictions on both sides of AUBREY TURQUAND TRAIL from SAW WHET BOULEVARD to QUEENS PLATE ROAD; and
- w) Introducing "No Stopping at Anytime" restrictions on both sides of BADGER CRESCENT from MERTON ROAD to MERTON ROAD; and
- x) Introducing "No Stopping at Anytime" restrictions on both sides of BELT LANE from MERTON ROAD to MERTON ROAD; and
- y) Introducing "No Stopping at Anytime" restrictions on both sides of CHARLES CORNWALL AVENUE from SAW WHET BOULEVARD to QUEENS PLATE ROAD; and
- z) Introducing "No Stopping at Anytime" restrictions on both sides of EDWARD LEAVER TRAIL from SAW WHET BOULEVARD to MERTON ROAD; and
- aa)Introducing "No Stopping at Anytime" restrictions on both sides of FELICITY GARDENS from EDWARD LEAVER TRAIL to EDWARD LEAVER TRAIL; and
- bb)Introducing "No Stopping at Anytime" restrictions on both sides of HYACINTH CRESCENT from SAW WHET BOULEVARD to SAW WHET BOULEVARD; and
- cc) Introducing "No Stopping at Anytime" restrictions on both sides of IRENE CRESCENT from QUEENS PLATE ROAD to QUEENS PLATE ROAD; and



- dd)Introducing "No Stopping at Anytime" restrictions on both sides of IRONBRIDGE ROAD from CHARLES CORNWALL AVENUE to EDWARD LEAVER TRAIL; and
- ee)Introducing "No Stopping at Anytime" restrictions on both sides of LANE 167 over ITS ENTIRE LENGTH; and
- ff) Introducing "No Stopping at Anytime" restrictions on both sides of LANE 168 over ITS ENTIRE LENGTH; and
- gg)Introducing "No Stopping at Anytime" restrictions on both sides of LANE 175 over ITS ENTIRE LENGTH; and
- hh)Introducing "No Stopping at Anytime" restrictions on both sides of LITTLEFIELD CRESCENT from MERTON ROAD to LANE 175 TRAIL; and
- ii) Introducing "No Stopping at Anytime" restrictions on both sides of MEADOWSIDE PATH from SAW WHET BOULEVARD to HYACINTH CRESCENT; and
- jj) Introducing "No Stopping at Anytime" restrictions on both sides of MERTON ROAD from CHARLES CORNWALL AVENUE to SAW WHET BOULEVARD; and
- kk) Introducing "No Stopping at Anytime" restrictions on both sides of PONDSIDE TRAIL from CHARLES CORNWALL AVENUE to EDWARD LEAVER TRAIL; and
- II) Introducing "No Stopping at Anytime" restrictions on both sides of QUEENS PLATE ROAD from YELLOW ROSE CIRCLE to ITS SOUTHERLY LIMITS; and
- mm) Introducing "No Stopping at Anytime" restrictions on both sides of SAW WHET BOULEVARD from BRONTE ROAD to ITS EASTERLY LIMITS; and
- nn)Introducing "No Stopping at Anytime" restrictions on both sides of STAG HOLLOW from CHARLES CORNWALL AVENUE to ITS EASTERLY LIMITS; and
- oo)Introducing "No Stopping at Anytime" restrictions on both sides of TRAILSIDE DRIVE from HIDDEN TRAIL to ITS SOUTHERLY LIMITS; and
- pp)Introducing "No Stopping at Anytime" restrictions on both sides of YELLOW ROSE CRICLE over ITS ENTIRE LENGTH; and
- qq)Introducing a 40 km/h Rate of Speed on LAKESHORE ROAD EAST from MORRISON ROAD to GLOUCESTER AVENUE; and
- rr) Introducing a 40 km/h Rate of Speed on MAPLE GROVE DRIVE from LAKESHORE ROAD EAST to DEVON ROAD; and
- ss) Introducing a 40 km/h Rate of Speed on OLD ABBEY LANE from MILTON ROAD/NORTHWOOD DRIVE to A POINT 50 METRES WEST OF MONTROSE ABBEY DRIVE; and
- tt) Introducing a 40 km/h Rate of Speed on POSTRIDGE DRIVE from WHEAT BOOM DRIVE to THRESHIM MILL BOULEVARD; and



- uu)Introducing a 40 km/h Rate of Speed on REBECCA STREET from GARDEN DRIVE to SYBELLA DRIVE; and
- vv) Introducing a 40 km/h Rate of Speed on THRESHING MILL BOULEVARD from RIVER ROCK PATH to WILLIAM COLTSON AVENUE; and
- ww) Introducing a Community Safety Zone on REBECCA STREET from THIRD LINE to SUNSET DRIVE from January to December inclusive and from Monday to Sunday inclusive for 24 hours per day; and
- xx) Introducing a Community Safety Zone on REBECCA STREET from SAVNNAH GATE to LEES LANE from January to December inclusive and from Monday to Sunday inclusive for 24 hours per day; and
- yy) Introducing a Community Safety Zone on THRESHING MILL BOULEVARD from WILLIAM COLTSON AVENUE to RIVER ROCK PATH from January to December inclusive and from Monday to Sunday inclusive for 24 hours per day; and
- zz) Introducing a Community Safety Zone on WYNTEN WAY from KINGSWAY DRIVE to KINGSWAY DRIVE from January to December inclusive and from Monday to Sunday inclusive for 24 hours per day; and

**WHEREAS** it is necessary to amend the Traffic By-law to enact these provisions with the appropriate schedules attached.

### **COUNCIL ENACTS AS FOLLOWS:**

The Traffic By-law is amended by deleting the following pages:

- a) Deleting page 36A and substituting page 36A as set out in Schedule "1" of this bylaw; and
- b) Deleting page 36B and substituting page 36B as set out in Schedule "1" of this bylaw; and
- c) Deleting page 37A and substituting page 37A as set out in Schedule "1" of this bylaw; and
- d) Deleting page 41 and substituting page 41 as set out in Schedule "1" of this bylaw; and
- e) Deleting page 45 and substituting page 45 as set out in Schedule "1" of this bylaw; and
- f) Deleting page 46B and substituting page 46B as set out in Schedule "1" of this bylaw; and
- g) Deleting page 54 and substituting page 54 as set out in Schedule "1" of this bylaw; and



- h) Deleting page 54A and substituting page 54A as set out in Schedule "1" of this bylaw; and
- i) Deleting page 56B and substituting page 56B as set out in Schedule "1" of this bylaw; and
- j) Deleting page 57B and substituting page 57B as set out in Schedule "1" of this bylaw; and
- beleting page 60A and substituting page 60A as set out in Schedule "1" of this bylaw; and
- Deleting page 60B and substituting page 60B as set out in Schedule "1" of this bylaw; and
- m) Deleting page 66B and substituting page 66B as set out in Schedule "1" of this bylaw; and
- n) Deleting page 67B and substituting page 67B as set out in Schedule "1" of this bylaw; and
- o) Deleting page 71A and substituting page 71A as set out in Schedule "1" of this bylaw; and
- p) Deleting page 75A and substituting page 75A as set out in Schedule "1" of this bylaw; and
- q) Deleting page 79 and substituting page 79 as set out in Schedule "1" of this bylaw; and
- r) Deleting page 86B and substituting page 86B as set out in Schedule "1" of this bylaw; and
- s) Deleting page 123D and substituting page 123D as set out in Schedule "6" of this bylaw; and
- t) Deleting page 123E and substituting page 123E as set out in Schedule "6" of this bylaw; and
- u) Deleting page 124A and substituting page 124A as set out in Schedule "6" of this bylaw; and
- v) Deleting page 126A and substituting page 126A as set out in Schedule "6" of this bylaw; and
- w) Deleting page 128 and substituting page 128 as set out in Schedule "6" of this bylaw; and
- x) Deleting page 128E and substituting page 128E as set out in Schedule "6" of this bylaw; and
- y) Deleting page 132C and substituting page 132C as set out in Schedule "6" of this bylaw; and
- z) Deleting page 132D and substituting page 132D as set out in Schedule "6" of this bylaw; and
- aa)Deleting page 133E and substituting page 133E as set out in Schedule "6" of this bylaw; and
- bb)Deleting page 134B and substituting page 134B as set out in Schedule "6" of this bylaw; and





- cc) Deleting page 135D and substituting page 135D as set out in Schedule "6" of this bylaw; and
- dd)Deleting page 135E and substituting page 135E as set out in Schedule "6" of this bylaw; and
- ee)Deleting page 138E and substituting page 138E as set out in Schedule "6" of this bylaw; and
- ff) Deleting page 139B and substituting page 139B as set out in Schedule "6" of this bylaw; and
- gg)Deleting page 141C and substituting page 141C as set out in Schedule "6" of this bylaw; and
- hh)Deleting page 144 and substituting page 144 as set out in Schedule "6" of this bylaw; and
- ii) Deleting page 150D and substituting page 150D as set out in Schedule "6" of this bylaw; and
- jj) Deleting page 348 and substituting page 348 as set out in Schedule "23" of this bylaw; and
- kk) Deleting page 349 and substituting page 349 as set out in Schedule "23" of this bylaw; and
- II) Deleting page 350 and substituting page 350 as set out in Schedule "23" of this bylaw; and
- mm) Deleting page 350A and substituting page 350A as set out in Schedule "23" of this bylaw; and
- nn)Deleting page 350B and substituting page 350B as set out in Schedule "23" of this bylaw; and
- oo)Deleting page 354 and substituting page 354 as set out in Schedule "23" of this bylaw; and
- pp)Deleting page 403C and substituting page 403C as set out in Schedule "31" of this bylaw; and
- qq)Deleting page 403D and substituting page 403D as set out in Schedule "31" of this bylaw; and

PASSED this 1st day of May, 2025





MAYOR	 CLERK





Column 1 Highway	Column 2 Location From	Column 3 Location To	Side(s)
Ashdown Road	Neyagawa Boulevard	Providence Road	Both
Ashmore Drive	Grand Oak Trail	Westoak Trails Boulevard	Both
Ashridge Place	Thoresby Drive	Its Easterly Limits	Both
Ashwood Terrace	Oakhaven Drive	Ridgebank Drive	Both
Aspen Forest Drive	Ford Drive	Ford Drive	Both
Astra Way	Calloway Drive	Its Easterly Limits	Both
Atwood Lane	Towne Boulevard	Mowat Avenue	Both
Aubrey Turquand Trail	Saw Whet Boulevard	Queens Plate Road	Both
Avon Crescent	Its Westerly Limits	Amber Crescent	Both
Avondale Drive	Grosvenor Street	Glenashton Drive	Both
Awenda Drive	Pinery Crescent	Arrowhead Road	Both
Aztec Gate	Calloway Drive	Grand Oak Trail	Both

Amended by By-law; 1985-201; 1986-78; 1987-100; 1988-68; 1989-219; 1980-238; 1981-228; 1981-228; 1981-270; 1982-99; 1982-106; 1983-123; 1983-214; July 1985; April 1986; March 1987; Feb. 1988; May 1980; Feb. 1981; Sept. 1981; Sept. 1981; Nov. 1991; May 1982; June 1982; June 1983; Dec. 1993; Dec. 1994; May 2002-402; 2010-050; 2002-402; 2010-056; 2025-053; Aug. 1994; May 1995; Dec. 1995; June 1997; June 1997; June 1998; June 1997; Juny 1998; May 1999; May 2000; Sept. 2000; May 2002; Feb. 2010; April 2025; April 1995; April 1996; April 1996; June 1997; Juny 1998; Aug. 1998; May 2000; Sept. 2000; May 2002; Feb. 2010; April 2025; Aug. 1998; April 2025; Aug. 1998; April 2025; April 2

Page No.: 36A Schedule "1"





SCHEDULE "1" SECTION 5(3) NO PARKING AT ANYTIME – SIGNS ON DISPLAY

Highway	Location From	Location To	Side(s)
Badger Crescent	Merton Road	Merton Road	Both
Baccaro Road	Cheverie Street	Devon Road	Both
Baintree Crescent	Baronwood Drive	Baronwood Drive	Both
Balboa Court	Maple Grove Drive	Its Easterly Limits	Both
Baldwin Drive	Morrison Road	Its Southerly Limits	Both
Ballantry Road	Grosvenor Street	Pineview Drive	Both
Ballmer Trail	Threshing Mill Boulevard	Post Road	Both
Balmoral Place	Its Westerly Limits	Morrison Heights Drive	Both
Balsam Drive	Lakeshore Road East	MacDonald Road	Both
Banbury Crescent	Oak Springs Road	Oak Springs Road	Both
Barberry Green	Nottinghill Gate	Its Westerly Limits	Both
Barclay Crescent	Bonnymeadow Road	Bonnymeadow Road	Both
Baronwood Drive	Carberry Way	Its Northerly Limits	Both

Amended by By-law: 1985-201; 1986-700; 1988-68; 1989-219; 1980-219; 1990-28; 1991-225; 1991-226; 1991-220; 1992-39; 1992-99; 1993-103; 1993-214; July 1985, April 1986; March 1987; Feb. 1980; May 1991; Aug. 1991; May 1992, June 1992; June 1993; Dec. 1993; Dec. 1993; Dec. 1993-211; 1994-115; 1994-201; 1994-201; 1995-138; 1995-231; 1996-88; 1997-106; 1998-164; 1999-132; 1999-261; 2000-050; 2000-180; 2002-042; 2010-033; 2023-123; 2025-053; Aug. 1995; April 1996; April 1996; April 1996; April 1998; Aug. 1999-132; 1998-164; 1999-132; 1999-145; April 1996; April 1996; April 1996; April 1998; Ap

Page No.: 36B Schedule "1"





SCHEDULE "1" SECTION 5(3) NO PARKING AT ANYTIME – SIGNS ON DISPLAY

- common	Colima	Colima	Column
Highway	Location From	Location To	Side(s)
Begonia Gardens	George Savage Avenue	Carding Mill Trail	Both
Bel Air Drive	Lakeshore Road East	Its Easterly Limits	Both
Belt Lane	Merton Road	Merton Road	Both
Bellwood Avenue	Duncan Road	Constance Drive	Both
Belvedere Drive	Lake Ontario	Lakeshore Road West	Both
Belyea Street	East Street	Bronte Road	Both
Benita Court	Braeside Drive	Its Northerly Limits	Both
Bennington Gate	Chancery Lane East	Its Westerly Limits	Both
Bentley Road	Devon Road	Duncan Road	Both
Berkshire Court	Its Southerly Limits	Pilgrims Way	Both
Berkley Court	Over Its Entire Length	ngth	Both
Beryl Road	Its Westerly Limits	Winston Churchill Boulevard	Both

Amended by By-law: 1986-78; 1987-100; 1989-56; 1989-56; 1989-219; 1990-22; 1991-45; 1991-225; 1991-220; 1991-220; 1991-220; 1992-108; 1993-108; 19

Page No.: 37A Schedule "1"





SCHEDULE "1" SECTION 5(3) NO PARKING AT ANYTIME – SIGNS ON DISPLAY

Column 1 Highway	Column 2 Location From	Column 3 Location To	Column 4 Side(s)
Chalfield Drive	Kingsway Drive	Prince John Circle	Both
Chalmers Street	Lakeshore Road West	Its Easterly Limits	Both
Chamberlain Road	Linbrook Road	Its Northerly Limits	Both
Chancery Lane East	Lakeshore Road East	Carrington Place	Both
Chancery Lane West	Its Westerly Limits	Its Easterly Limits	Both
Chaplin Road	Lonsdale Lane	Agram Drive	Both
Charing Cross Gate	Sixth Line	Millicent Avenue	Both
Charles Potter Lane	Hiram Terrace	Trailside Drive	Both
Charles Biggar Drive	North Park Boulevard	North Park Boulevard	Both
Charles Cornwall Avenue	Saw Whet Boulevard	Queens Plate Road	Both
Charriwood Drive	Lakeshore Road East	Elmhurst Avenue	Both
Chartwell Road	Lake Ontario	South Service Road East	Both

Page No.: 41 Schedule "1" Amended by By-law; 1985-201; 1986-78; 1987-100; 1988-68; 1988-84; 1989-219; 1990-28; 1991-225; 1991-225; 1991-225; 1991-270; 1992-99; 1993-123; 1993-214; 1993-100; 1993-123; 1993-214; 1993-106; 1993-123; 1993-214; 1993-115; 1993-115; 1993-23; 1993-214; 199





Column 4 Side(s)	Both	Both	Both	Both	Both	Both	Both	East	West (Except by authorized Permit) (Vehicles in excess of 6.4 metres in length and trailers prohibited)	Both	Both
Column 3 Location To	Winterbourne Drive	Its Southerly Limits	Grand Oak Trail	Fleetwood Road	Its Northerly Limits	Merton Road	Dundas Street East	ouse Numbers 1181 to 1219	umber 1181 to House Number 1219 : le center of House Number 1183 and umber 1187 to the northerly property line	Threshing Mill Boulevard	Its Northerly Limits
Column 2 Location From	Winterbourne Drive	Nottinghill Gate	Calloway Drive	Its Southerly Limits	Grand Boulevard	Saw Whet Boulevard	North Service Road East	Entire Service Road across frontages of House Numbers 1181 to 1219	Service Road across frontages of House Number 1181 to House Number 1219: Southerly side of House Number 1181 and from the northerly property line of House Number 1187 to the northerly property line of House Number 1187 to the northerly property line of House Number 1215	Dundas Street East	Stallybridge Drive
Column 1 Highway	Eddie Shain Drive	Edgehill Place	Edgerose Lane	Edgeware Road	Edwards Court	Edward Leaver Trail	Eighth Line	Eighth Line	Eighth Line	Eighth Line	Elder Lane

Amended by By-law: 1985-201; 1986-700; 1988-68; 1989-219; 1990-28; 1991-255; 1991-225; 1991-220; 1992-39; 1992-99; 1993-103; 1993-214; 1993-214; 1991-255; 1991-225; 1991-270; 1992-30; 1992-90; 1993-103; 1993-214; 1993-214; 1991-255; 1991-255; 1991-270; 1992-90; 19

Page No.: 45 Schedule "1"





Column 1 Highway	Column 2 Location From	Column 3 Location To	Column 4 Side(s)
Felhaber Crescent	North Ridge Trail	North Ridge Trail	Both
Felicity Gardens	Edward Leaver Trail	Edward Leaver Trail	Both
Fernlea Crescent	Grand Ravine Drive	Grand Ravine Drive	Both
Fiddlers Way	Over its Entire Length		Both
Fieldcrest Lane	Pilgrims Way	Fieldstone Circle	Both
Fielding Court	Its Westerly Limits	Kimberley Drive	Both
Fieldstone Circle	Abbeywood Drive	Its Southerly Limits	Both
First Street	Lake Ontario	Lakeshore Road East	Both
Fleetwood Road	Grand Boulevard	Edgeware Road	Both
Florence Drive	Its Easterly Limits	Kerr Street	Both
Forthill Drive	Wynten Way	Jonathan Drive	Both

Amended by By-law; 1985-201; 1986-78; 1987-100; 1988-68; 1989-219; 1989-219; 1980-228; 1991-228; 1991-226; 1991-270; 1992-99; 1993-105; 1993-121; 1993-121; 1993-214; July 1985; April 1986; March 1987; Feb. 1988; May 1991; Sept. 1991; Sept. 1991; May 1992; June 1993; June 1993; Dec. 1993; Dec. 1993; Dec. 1993; Dec. 1993-214; 1994-281; 1994-201; 1995-231; 1995-231; 1996-88; 1997-106; 1998-164; 1999-132; 1999-261; 2000-050; 2000-180; 2002-042; 2011-143; 2012-040; 2025-053; Aug 1994; Nex. 1994; Aug. 1995; Dec. 1996; April 1996; June 1997; July 1998; Aug. 1999; Dec. 1998; May 2000; Sept. 2000; May 2000; Nex. 2011; April 2012; April 2025; A

Page No.: 46B Schedule "1"





SCHEDULE "1" SECTION 5(3) NO PARKING AT ANYTIME – SIGNS ON DISPLAY

Column 1 Highway	Column 2 Location From	Column 3 Location To	Column 4 Side(s)
Huntley Court	Lancaster Drive	Its Easterly Limits	Both
Hurley Drive	Bowman Drive	Brays Lane	Both
Huron Street	Its Westerly Limits	White Oaks Boulevard	Both
Hyacinth Crescent	Saw Whet Boulevard	Saw Whet Boulevard	Both
Hyde Park Gate	Bristol Circle	Dundas Street East	Both
Industry Street	Chartwell Road	South Service Road East	Both
Ingledene Drive	Its Westerly Limits	Gainsborough Drive (Northerly Intersection)	Both
Inglehart Street	Spruce Street	Cornwall Road	Both
Ingleton Lane	Rochester Circle	Rochester Circle	Both
Inglewood Drive	Hawthorne Road	Hawthorne Road	Both
Innkeeper Court	Heritage Way	Its Westerly Limits	Both
Innville Crescent	Windgust Boulevard	Windgust Boulevard	Both

Amended by By-law; 1986-701; 1986-701; 1986-56; 1989-64; 1989-64; 1989-28; 1991-28; 1991-225; 1991-226; 1991-270; 1992-99; 1992-105; 1993-123; 1993-214; July 1985; April 1986; March 1987; Feb. 1988; May 1989; Feb. 1991; Aug. 1991; Aug. 1991; May 1992; May 1998; Feb. 1991; Aug. 1993; Dec. 1991; May 1992; July 1993; Dec. 1993; Dec. 1993; Dec. 1993-122; 1994-201; 1994-201; 1995-136; 1995-136; 1996-68; 1997-106; 1998-132; 1999-132; 1999-201; 2000-180; 2002-402; 2010-138; 2012-112; 2013-078; 2025-603; Aug. 1994; Aug. 1995; Dec. 1995; April 1996; Lune 1997; July 1998; Aug. 1998; Dec. 1999; May 2000; Sept. 2000; May 2002; Aug. 2010; Dec. 2013; April 2025; April 202

Page No.: 54 Schedule "1"





Column 1 Highway	Column 2 Location From	Column 3 Location To	Column 4 Side(s)
Inverburon Trail	River Glen Boulevard	Howell Road	Both
Invicta Drive	North Service Road East	Its North-Easterly Limits	Both
Irene Crescent	Queens Plate Road	Queens Plate Road	Both
Ironbridge Road	Charles Cornwall Avenue	Edward Leaver Trail	Both
Ironwood Crescent	Over Its Entire Length	Length	Both
Iroquois Shore Road	Trafalgar Road	Its Easterly Limits	Both
Isaac Avenue	Kaitting Trail	Sixteen Mile Drive	Both
lvy Court	Its Southerly Limits	Linden Lane	Both

Amended by By-law: 1866-701; 1966-78; 1987-100; 1968-56; 1969-56; 1969-28; 1960-28; 1961-425; 1961-225; 1961-226; 1961; April 1962; April 1968; May 1969; Sept. 1968; Feb. 1969; Feb. 1961; Aug. 1991; Sept. 1991; May 1992; June 1993; Dec. 1993; Dec. 1993; Dec. 1994; April 1966; May 1965-731; 1996-68; 1997-106; 1998-102; 1999-102; 1999-201; 2000-050; 2000-180; 2002-042; 2011-112; 2010-064; 2025-053; Aug. 1994; Aug. 1995; Dec. 1995; April 1996; Lune 1997; July 1998; Aug. 1999; Bec. 1999; May 2000; Sept. 2000; May 2

Page No.: 54A Schedule "1"





Column 1 Highway	Column 2 Location From	Column 3 Location To	Column 4 Side(s)
Lane 132, 133, 134, 135, 136, 137, 138	Over Its Entire Length	qtf	Both
Lane 165	Grindstone Trail	Wheat Boom Drive	Both
Lane 167	Over its Entire Length	th.	Both
Lane 168	Over Its Entire Length	th	Both
Lane 175	Over Its Entire Length	gth	Both
Langdale Crescent	Grange Road	Grange Road	Both
Langtry Drive	Bowman Drive	Brays Lane	Both
Lansdown Drive	Wynten Way	Gable Drive	Both
Lapsley Crescent	Calloway Drive	Calloway Drive	Both
Larry Crescent	Sixteen Mile Drive	Sixteen Mile Drive	Both
Laureicrest Place	Stillmeadow Road	Stillmeadow Road	Both
Laurelwood Drive	Golden Briar Trail	Golden Briar Trail	Both
Lavender Lane	Poplar Drive	Burgundy Drive	Both

Amended by By-law; 1985-201; 1986-78; 1887-100; 1988-66; 1989-219; 1980-28; 1981-228; 1981-228; 1981-270; 1982-89; 1982-89; 1983-123; 1983-214; July 1985; April 1988; March 1987; Feb. 1988; May 1980; April 1989; May 1982; June 1983; Dec. 1983; Dec. 1983; Dec. 1989; May 1980; May 2002-402; 2007-180; 2013-078; 2013-0

Page No.: 56B Schedule "1"





Column 1 Highway	Column 2 Location From	Column 3 <u>Location To</u>	Column 4 Side(s)
Lionstone Drive	Ashmore Drive	Grand Oak Trail	Both
Lion's Valley Park Road	Over Its Entire Length		Both
Liptay Avenue	Over Its Entire Length		Both
Lisonally Court	Westdale Road	Its Southerly Limits	Both
Litchfield Road	Over Its Entire Length		Both
Littlefield Crescent	Merton Road	Lane 175	Both
Littlewood Drive	Central Park Drive	Taunton Road	Both
Littondale Lane	Wuthering Heights Way	Dewsbury Drive	Both
Liverpool Street	Weeping Willow Drive	Third Line	Both

Amended by By-law: 1985-201; 1986-78: 1987-100; 1988-56: 1989-64: 1989-28: 1981-45: 1981-255: 1991-225: 1991-227: 1992-99: 1992-105: 1993-123: 1993-214;
July 1985, April 1986, March 1987, Feb. 1988; Rept. 1989; Feb. 1991; Aug. 1991; Aug. 1991; Aug. 1991; May 1992; June 1993, Dec. 1993; Dec. 1993; Dec. 1994-115: 1994-201; 1995-136: 1995-136: 1997-106: 1999-132; 1999-132; 1999-201; 2000-050; 2000-042; 2010-138; 2013-038; 2013-078; 2025-053; Aug. 1995-136: 1997-106: 1997, July 1998; Aug. 1998, Dec. 1999; April 1998; Aug. 1997-106: 1998; Aug. 1998; Aug. 1997-106: 1998; Aug. 1998; Aug. 1998; Aug. 1997-106: 1998; Aug. 1998; Aug. 1998; Aug. 1998; Aug. 1998; Aug. 1997-106: 1998; Aug. 1998; Aug. 1998; Aug. 1998; Aug. 1997-106: 1998; Aug. 1998; Aug

Page No.: 57B Schedule "1"





Column 1 Highway	Column 2 Location From	Column 3 Location To	Column 4 Side(s)
McDowell Avenue	River Oaks Boulevard	Towne Boulevard	Both
McPherson Road	Its Southerly Limits	South Service Road West	Both
McWilliams Crescent	Sawmill Street	Sawmill Street	Both
Meadowglen Drive	Postmaster Drive	Foxfield Road	Both
Meadowland Drive	Wembley Road	River Oaks Boulevard East	Both
Meadowside Path	Saw Whet Boulevard	Hyacinth Crescent	Both
Meadowood Crescent	Cherryhill Road	Its North-Westerly Limits	Both
Meadow Marsh Crescent	Threshing Mill Boulevard	Threshing Mill Boulevard	Both
Melvin Avenue	Chartwell Road	Chamberlain Lane	Both
Mendel Court	Odessa Crescent	Its Northerly Limits	Both

Amended by By-law: 1986-201; 1986-78; 1987-100; 1988-56; 1989-84; 1989-28; 1981-42; 1991-225; 1991-225; 1991-275; 1992-99; 1992-106; 1993-123; 1993-214; July 1985, April 1986; March 1987; Feb. 1988; Ray 1989; Feb. 1991; Aug. 1991; Aug. 1991; Nov. 1991; May 1982; June 1993; Dec. 1993; Dec. 1993; Dec. 1994-115; 1994-201; 1995-136; 1995-136; 1996-64; 1999-132; 1999-251; 2000-050; 2000-180; 2002-042; 2013-078; 2016-064; 2025-053; Aug. 1994; Aug. 1994; Aug. 1995; April 1996; July 1998; Aug. 1999; Dec. 1999; Aug. 1999; July 1998; Aug. 1999; Aug. 1999

Page No.: 60A Schedule "1"





SCHEDULE "1" SECTION 5(3) NO PARKING AT ANYTIME – SIGNS ON DISPLAY

Column 1 Highway	Column 2 Location From	Column 3 Location To	Column 4 Side(s)
Merchants Gate	Third Line	Heritage Way	Both
Merton Road	Charles Cornwall Avenue	Saw Whet Boulevard	Both
Micheal Terrace	Donessle Drive	Chartwell Road	Both
Middlegate Road	Maidstone Crescent	Northwood Drive	Both
Milbourne Crescent	Nipigon Drive	Nipigon Drive	Both
Milkweed Way	Great Lakes Boulevard	Windgust Boulevard	Both
Millbank Drive	Grand Ravine Drive	Glenashton Drive	Both
Millbrook Avenue	Parklane Road	Parklane Road	Both
Miller Road	Oxford Avenue	Sixth Line	Both
Millford Lane	Riverstone Drive	Rosegate Way	Both
Millicent Avenue	Wheat Boom Drive	William Crawley Way	Both
Millstone Drive	Pine Glen Road	Kwinter Road	Both

Amended by By-law, 1886-701; 1886-701 ; 1986-76 ; 1989-84; 1989-28; 1991-28; 1991-28; 1991-226; 1991-270; 1992-99; 1992-105; 1993-123; 1993-214; July 1895; April 1986; March 1887; Feb. 1988; May 1989; Feb. 1991; Aug. 1991; Aug. 1991; May 1992; June 1993; Dec. 1993

Page No.: 60B Schedule "1"

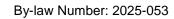




SCHEDULE "1" SECTION 5(3) NO PARKING AT ANYTIME – SIGNS ON DISPLAY

Column 1 Highway	Column 2 Location From	Column 3 Location To	Column 4 Side(s)
Pineway Court	Its Southerly Limits	Pilgrims Way	Both
Pinewood Avenue	Chartwell Road	Poplar Drive	Both
Pipers Greeen	Pipers Green	Montrose Abbey Drive	Both
Potters Wheel Crescent	Pilgrims Way	Pilgrims Way	Both
Playter Place	King's College Drive	Its Southerly Limits	Both
Pleasant View Court	Montrose Abbey Drive	Its Easterly Limits	Both
Plymouth Drive	Bristol Circle (Westerly Intersection)	Winston Churchill Boulevard	Both
Pond Road	Maitland Road	Stratford Road	Both
Polly Drive	Carding Mill Trail	Preserve Drive	Both
Pondview Place	Ravineview Way	Woodridge Way	Both
Ponside Trail	Charles Comwall Avenue	Edward Leaver Trail	Both
Post Road	Hays Boulevard	Loyalist Trail	Both

Amended by By-law; 1985-201; 1986-78; 1987-100; 1988-66; 1988-84; 1989-219; 1990-28; 1991-225; 1991-225; 1991-225; 1991-225; 1992-99; 1992-99; 1993-123; 1993-214; Schedule "1" Schedule "1" July 1995; April 1996; April 1998; April 1998; Sept. 1998; Feb. 1990-219; 1991-225; 1991-225; 1991-225; 2000-050; 2000-135; 2019-135; 2019-136; 2019-121; 2020-021; 2020-021; 2020-050; 2000-135; 2019-135; 2019-135; 2019-121; 2020-021; 2020-021; 2020-050; 2000-050; 2000-050; 2000-135; 2019-135; 2010-135; 2010-121; 2020-021; 2020-021; 2020-021; 2020-050; 200





Column 1 Highway	Column 2 <u>Location From</u>	Column 3 Location To	Column Side(s)
Queen Mary Drive	Bond Street	Speers Road	Both
Queens Avenue	Sewell Drive	Its Easterly Limits	Both
Queens Plate Road	Yellow Rose Circle	Its Southerly Limits	Both

Both

Martindale Avenue

Martindale Avenue

Queensbury Crescent

Page No.: 67B Schedule "1"

Amended by By-law: 1986-201; 1986-70 ; 1987-100; 1988-56; 1989-219; 1990-28; 1991-225; 1991-225; 1991-225; 1991-270; 1992-99; 1993-123; 1993-214; July 1985; April 1986; March 1987; Feb. 1988; May 1990; Feb. 1990; Feb. 1990; Feb. 1990; Feb. 1990; May 1990; Julie 1993; May 1992; Julie 1993; May 1992; Julie 1993; Dec. 1993; Dec. 1993; May 1995, Julie 1995, Julie 1997, Julie 1997, Julie 1999; May 2000; 2000-160; 2002-042; 2025-053; Aug 1995; Dec. 1996; April 1996; Julie 1997, July 1998; May 1999; Dec. 1999; May 2000; Sept. 2000; May 2002; April 2025;





Column 1 Highway	Column 2 Location From	Column 3 Location To	Column 4 Side(s)
Sandy Lane	Cudmore Road	Skipper Lane	Both
Sarah Lane	Marine Drive	Windsor Gate	Both
Sarah Cline Drive	Ellen Davidson Drive	Lane 143/ Lane 144	Both
Sarta Road	Willis Drive	Its Westerly Limits	Both
Saugeen Road	Towne Boulevard	River Glen Boulevard	Both
Savannah Gate	Willowdown Road	Rebecca Street	Both
Saville Crescent	Seaton Drive	Seaton Drive	Both
Savoy Crescent	Sedgewick Crescent	Sedgewick Crescent	Both
Sawgrass Drive	Glenashton Drive	Oak Park Boulevard	Both
Sawmill Crescent	McWilliams Crescent/Hoey Crescent	Preserve Drive	Both
Saw Whet Boulevard	Bronte Road	Its Easterly Limits	Both

Amended by By-law; 1985-201; 1986-78; 1987-100; 1988-68; 1989-519; 1980-238; 1981-228; 1981-228; 1981-270; 1982-99; 1982-99; 1983-123; 1983-214; July 1985; April 1986; March 1987; Feb. 1988; May 1981; Feb. 1981; Sept. 1981; Sept. 1981; May 1982; Julie 1982; Julie 1982; Julie 1983; Dec. 1983; Dec. 1983-214; Julie 1983; April 1984-201; 1983-231; 1984-201; 1985-231;

Page No.: 71A Schedule "1"

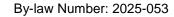




SCHEDULE "1" SECTION 5(3) NO PARKING AT ANYTIME – SIGNS ON DISPLAY

	Location From	Location To	Side(s)
Squire Crescent	Ernest Appelbe Boulevard	Ernest Appelbe Boulevard	Both
	Its Easterly Limits	East Street	Both
St. Augustine Drive	Elmwood Drive	Speers Road	Both
St. Dominic Crescent	Sussex Street	Ventura Drive	Both
	Sandbrook Road	Warwick Avenue	Both
	Charles Cornwall Avenue	Its Easterly Limits	Both
Stalybridge Drive	Colonel William Parkway	Its Westerly Limits	Both
Stanbury Road	Secord Avenue	Its Westerly Limits	Both
	Rebecca Street	Bridge Road	Both
Stationmaster Lane	Mayors Manor	Shipwright Road	Both
	Stevenson Road	Burloak Drive	Both
	Howell Road	New Wood Drive	Both
Stephans Crescent	Wildwood Drive	Fourth Line	Both

Amended by By-law; 1886-201; 1886-78; 1987-100; 1988-56; 1989-58; 1989-28; 1991-42; 1991-226; 1991-220; 1991-220; 1991-30; 1992-106; 1993-105; 1993-124; Sept. 1993; Aug. 1994-105; 1994-201; 1994-201; 1995-136; 1995-136; 1995-136; 1996-86; 1997-106; 1998-132; 1999-132; 1999-261; 2000-180; 2002-142; 2013-021; 2014-023; 2014-121; 2023-123; 2025-053; Aug. 1994; Nov. 1994; Aug. 1996; Dec. 1995; April 1996; Lune 1997, Luly 1998, Aug. 1999; Aug. 1999; Aug. 1999; Aug. 1999; Aug. 1999; Aug. 1999; Aug. 1996; Dec. 1995; April 1996; Lune 1997, Luly 1998, Aug. 1999; Aug. 1999; Aug. 2000; Sept. 2000; May 2002; Unre 2013; Dec. 2014; Oct. 2023; April 2025; 2025-203; Aug. 2025; April 2025; Apr





Column 4 Side(s) Both Both Both Both Both Both Both Both Summit Ridge Crescent Its Southerly Limits Its Northerly Limits Its Northerly Limits Its Northerly Limits Oakpoint Road Hillhurst Road Column 3 Location To Walby Drive Over Its Entire Length Westoak Trails Boulevard Westoak Trails Boulevard Upper Middle Road West Lakeshore Road East Westminster Drive Column 2 Location From Marine Drive Lake Ontario Hidden Trail Trafford Crescent Tradewind Drive Trelawn Avenue Treetop Terrace Trafalgar Road Trailside Drive Trailview Drive Trawden Way Trenton Road Column 1 Highway

Amended by By-law; 1886-201; 1886-78; 1987-100; 1988-56; 1989-84; 1989-28; 1991-28; 1991-255; 1991-226; 1991-270; 1992-99; 1992-105; 1993-123; 1993-214; July 1885; April 1986; March 1987; Feb. 1988; May 1989; Feb. 1991; Aug. 1991; Aug. 1991; May 1992; May 1998; Feb. 1991; Aug. 1993; Dec. 1991; Nay 1992; May 1995; May 1995; Peb. 1998-132; 1998-132; 1999-132; 1999-132; 1994-201; 1994-201; 1995-136; 1995-136; 1996-86; 1997-106; 1998-142; 1999-132; 1999-261; 2000-050; 2000-180; 2002-042; 2013-039; 2014-068; 2025-053; Aug. 1994; Aug. 1995; Dec. 1995; April 1996; Aug. 1998; Aug. 199

Waterford Street

Bridge Road

Trevor Drive

Page No.: 79 Schedule "1"





Column 1 Highway	Column 2 Location From	Column 3 Location To	Column 4 Side(s)
Yarmouth Crescent	Over Its Entire Length	e Length	Both
Yellow Rose Circle	Over Its Entire Length	e Length	Both
Yolanda Drive	Sunset Drive	Bridge Road	Both
York Street	Wallace Road	Speers Road	Both
Zachary Crescent	Post Road	Post Road	Both
Zamuner Place	Upper Valley Crescent	Its Westerly Limits	Both

Page No.: 86B Schedule "1"

Amended by By-law; 1985-201; 1986-78; 1987-100; 1988-68; 1989-84; 1989-219; 1980-228; 1991-228; 1991-226; 1991-270; 1992-99; 1993-105; 1993-121; 1993-121; 1993-214; July 1985; April 1986; March 1987; Feb. 1988; May 1991; Feb. 1991; Sept. 1991; Sept. 1991; May 1992; June 1993; June 1993; Dec. 1993; Dec. 1993; June 1993





Column 1 Highway	Column 2 Location From	Column 3 Location To	Side(s)
Ashdale Place	Chartwell Road	Its Easterly Limits	Both
Ashdown Road	Neyagawa Boulevard	Providence Road	Both
Ashmore Drive	Grand Oak Trail	Westoak Trails Boulevard	Both
Ashridge Place	Thoresby Drive	Its Easterly Limits	Both
Ashwood Terrace	Oakhaven Drive	Ridgebank Drive	Both
Aspen Forest Drive	Ford Drive	Ford Drive	Both
Astra Way	Calloway Drive	Its Easterly Limits	Both
Atwood Lane	Towne Boulevard	Mowat Avenue	Both
Aubrey Turquand Trail	Saw Whet Boulevard	Queens Plate Road	Both
Avon Crescent	Its Westerly Limits	Amber Crescent	Both
Avondale Drive	Grosvenor Street	Glenashton Drive	Both
Awenda Drive	Pinery Crescent	Arrowhead Road	Both
Aztec Gate	Calloway Drive	Grand Oak Trail	Both

1993-116; 1993-123; 1993-214; 1994-115; 1994-201; 1995-138; 1995-231; 1996-58; 1997-106; 1998-164; 1999-132; 1999-261; 2000-050; 2000-190; 2002-042; 2010-055; 2025-053; July 1995; Dec 1993; Aug. 1994; Nov. 1994; Aug. 1995; Dec 1995; April 1996; June 1997; July 1996; Aug. 1999; Dec 1999; May 2000; Sept 2000; May 2000; Feb. 2010; April 2025; 2025-053; April 2025; Aug. 1995; Dec 1994; Aug. 1995; Dec 1995; Aug. 1996; A

Page No.: 123D Schedule "6"

Amended by By-law: 1985-201; 1986-70; 1986-70; 1988-56; 1989-84; 1989-219; 1990-28; 1990-201; 1990-224; 1991-45; 1991-426; 1991-270; 1992-99; 1992-164; 1993-106; 1993-106; 1991-409; 1991; Aug. 1993; Aug. 1993;





SCHEDULE "6" SECTION S(9)(v) NO STOPPING AT ANYTIME – SIGNS ON DISPLAY

4													Page No - 123F
Column 4 Side(s) Both	Both	Both	Both	Both	Both	Both	Both	Both	Both	Both	Both	Both	Both
Column 3 Location To Devon Road	Merton Road	Baronwood Drive	Its Easterly Limits	Its Southerly Limits	Pineview Drive	Post Road	Morrison Heights Drive	MacDonald Road	Oak Springs Road	Its Westerly Limits	Bonnymeadow Road	Its Northerly Limits	Argyle Drive
Column 2 <u>Location From</u> Cheverie Street	Merton Road	Baronwood Drive	Maple Grove Drive	Morrison Road	Grosvenor Street	Threshing Mill Boulevard	Its Westerly Limits	Lakeshore Road East	Oak Springs Road	Nottinghil Gate	Bonnymeadow Road	Carberry Way	Alexander Drive
Column 1 Highway Baccaro Road	Badger Crescent	Baintree Crescent	Balboa Court	Baldwin Drive	Ballantry Road	Ballmer Trail	Balmoral Place	Balsam Drive	Banbury Crescent	Barberry Green	Barclay Crescent	Baronwood Drive	Barringham Drive

1983 -106 : 1983-116 : 1983-123 : 1983-214 : 1984-115 : 1984-201 : 1985-136 : 1985-231 : 1996-58 : 1987-106 : 1989-164 : 1999-132 : 1999-261 : 2000-050. 2000-180; 2002-042; 2010-033; 2023-123; 2025-053; 202

Amended by By-law: 1986-201; 1986-78; 1987-100; 1988-56; 1989-84; 1989-219; 1990-201; 1990-224; 1991-45; 1991-225; 1991-225; 1991-270; 1992-99; 1992-99; 1992-104; 1992; 1992-99; 1992-





SCHEDULE "6" SECTION S(9)(v) NO STOPPING AT ANYTIME – SIGNS ON DISPLAY

Column 1 Highway	Column 2 Location From	Column 3 Location To	Column 4 Side(s)
Begonia Gardens	George Savage Avenue	Carding Mill Trail	Both
Bel Air Drive	Lakeshore Road East	Its Easterly Limits	Both
Belt Lane	Merton Road	Merton Road	Both
Belvedere Drive	Lake Ontario	Lakeshore Road West	Both
Belwood Avenue	Duncan Road	Constance Drive	Both
Belyea Street	East Street	Bronte Road	Both
Benita Court	Braeside Drive	Its Northerly Limits	Both
Bennington Gate	Chancery Lane East	Its Westerly Limits	Both
Bentley Road	Devon Road	Duncan Road	Both
Berkley Court	Over Its Entire Length		Both
Berkshire Court	Its Southerly Limits	Pilgrims Way	Both
Beryl Road	Its Westerly Limits	Winston Churchill Boulevard	Both
Bethnal Green Road	All Saints Crescent	Elmhurst Avenue	Both

Page No.: 124A Schedule "6" Amended by By-law: 1986-201; 1986-78; 1987-100; 1988-86; 1989-84; 1989-219; 1990-28; 1990-224; 1991-425; 1991-425; 1991-270; 1992-184; 1993-106; Schedule "6" Sch





## NO STOPPING AT ANYTIME - SIGNS ON DISPLAY

Column 1 Highway	Column 2 Location From	Column 3 Location To	Column 4 Side(s)
Chalfield Drive	Kingsway Drive	Prince John Circle	Both
Chalmers Street	Lakeshore Road West	Its Easterly Limits	Both
Chamberlain Road	Linbrook Road	Its Northerly Limits	Both
Chancery Lane East	Lakeshore Road East	Carrington Place	Both
Chancery Lane West	Its Westerly Limits	Its Easterly Limits	Both
Chaplin Road	Lonsdale Lane	Agram Drive	Both
Chapelton Place	Nottinghill Gate	Its Westerly Limits	Both
Charing Cross Gate	Sixth Line	Millicent Avenue	Both
Charles Biggar Drive	North Park Boulevard	North Park Boulevard	Both
Charles Cornwall Avenue	Saw Whet Boulevard	Queens Plate Road	Both
Charles Potter Lane	Hiram Terrace	Trailside Drive	Both
Charriwood Drive	Lakeshore Road East	Elmhurst Avenue	Both
Chartwell Road	Lake Ontario	South Service Road East	Both

Amended by By-law: 1986-201; 1986-78; 1987-100; 1988-56; 1989-28; 1980-28; 1980-201; 1980-224; 1981-45; 1981-45; 1981-226; 1981-200; 1982-194; 1982-184; 1982-184; 1982-186; 198

Page No.: 126A Schedule "6"





Column 4 Side(s)	Both	Both	Both	Both	Both	East	West (Except by authorized Permit) (Vehicles in excess of 6.4 metres in length and trailers prohibited	Both
Column 3 Location To	Grand Oak Trail	Fleetwood Road	Its Northerly Limits	Merton Road	Dundas Street East	Entire Service Road across frontages of House Numbers 1181 to 1219	Service Road across frontages of House Number 1181 to House Number 1219 : Southerly side of House Number 1181 to the center of House Number 1183 and from the northerly property line of House Number 1187 to the northerly property line of House Number 1215	Threshing Mill Boulevard
Column 2 Location From	Calloway Drive	Its Southerly Limits	Grand Boulevard	Saw Whet Boulevard	North Service Road East	Entire Service Road across frontage	Service Road across frontages of H Southerly side of House Number 11 from the northerly property line of H of House Number 1215	Dundas Street East
Column 1 Highway	Edgerose Lane	Edgeware Road	Edwards Court	Edward Leaver Trail	Eighth Line	Eighth Line	Eighth Line	Eighth Line

1983 -106 ; 1983-116 ; 1983-123 ; 1984-214 ; 1984-201 ; 1985-136 ; 1985-231 ; 1995-28 ; 1987-106 ; 1998-164 ; 1989-164 ; 1989-281 ; 2000-050; 2000-180; 2002-042 ; July 1993 ; July 1993 ; Aug 1993 ; Dec. 1994 ; Aug 1995 ; Dec. 1995 ; Aug 1995 ; July 1998 ; Dec. 1999 ; Dec. 1995 ; Aug 1995 ; Dec. 1998 ; Dec. 1995 ; Aug 1997 ; Aug 1998 ; Dec. Amended by By-law: 1885-201; 1885-78 ; 1987-100; 1988-56; 1989-56; 1989-58; 1989-219; 1980-20; 1980-224; 1991-225; 1991-225; 1991-220; 1991-220; 1992-99; 1992-194; July 1985; April 1986; March 1987; Feb. 1988; May 1989; Sept. 1980; Ceb. 1980;

Page No.: 128 Schedule "6"

2012-040; 2025-063; June 2012; April 2025;






Column 1 Highway	Column 2 Location From	Column 3 Location To	Column 4 Side(s)
Felhaber Crescent	North Ridge Trail	North Ridge Trail	Both
Felicity Gardens	Edward Leaver Trail	Edward Leaver Trail	Both
Ferniea Crescent	Grand Ravine Drive	Grand Ravine Drive	Both
Fiddlers Way	Over Its Entire Length		Both
Fieldcrest Lane	Pilgrims Way	Fieldstone Circle	Both
Fielding Court	Its Westerly Limits	Kimberly Drive	Both
Fieldstone Circle	Abbeywood Drive	Its Southerly Limits	Both
First Street	Lake Ontario	Lakeshore Road East	Both
Fleetwood Road	Grand Boulevard	Edgeware Road	Both
Florence Drive	Its Easterly Limits	Kerr Street	Both
Forthill Drive	Wynten Way	Jonathan Drive	Both
Ford Drive	Chancery Lane West	Upper Middle Road East	Both

Page No.: 128E Schedule \*6\* Amended by By-law: 1985-201; 1986-78; 1987-100; 1988-56; 1989-58; 1989-62; 1999-219; 1990-201; 1990-224; 1991-45; 1991-225; 1991-270; 1992-99; 1992-98; 1992-99; 1992

1993 -106 ; 1993-116 ; 1993-123 ; 1993-214 ; 1994-101 ; 1994-101 ; 1994-101 ; 1995-108 ; 1995-108 ; 1995-185 ;






the Lancaster Drive Its Easterly Limits  Bowman Drive Bowman Drive Brays Lane Its Westerly Limits Saw Whet Boulevard Street East Saw Whet Boulevard Saw Whet Boulevard Road East Circle Hawthome Road Hawthome Road Hawthome Road Its Westerly Limits  Windgust Boulevard Windgust Boulevard Windgust Boulevard	Column 1	Column 2	Column 3	Column 4
t         Lancaster Drive         Its Easterly Limits           Bowman Drive         Brays Lane           Its Westerfy Limits         White Oaks Boulevard           scent         Saw Whet Boulevard           st         Bristol Circle           st         Chartwell Road           ve         Kwesterfy Limits           et         Spruce Street           st         Rochester Circle           r         Rochester Circle           r         Hawthorne Road           urt         Heritage Way           windgust Boulevard         Windgust Boulevard	TWBY.	Location From	Location 10	Side(S)
Scent         Brays Lane           scent         Saw Whet Boulevard         White Oaks Boulevard           ste         Bristol Circle         Dundas Street East           st         Chartwell Road         South Service Road East           ve         Chartwell Road         South Service Road East           its Westerty Limits         Gainsborough Drive (Northerly Intersection)           et         Rochester Circle         Rochester Circle           ive         Hawthorne Road         Hawthorne Road           urt         Heritage Way         Its Westerty Limits           ent         Windgust Boulevard         Windgust Boulevard	Huntley Court	Lancaster Drive	Its Easterly Limits	Both
Its Westerly Limits Saw Whet Boulevard Saw Whet Boulevard Bristol Circle Chartwell Road Its Westerly Limits Spruce Street Rochester Circle Hawthorne Road Heritage Way Windgust Boulevard Windgust Boulevard Windgust Boulevard Whindgust Boulevard Whindgust Boulevard Whindgust Boulevard Whindgust Boulevard Windgust Boulevard Windgust Boulevard Windgust Boulevard Windgust Boulevard Windgust Boulevard	Hurley Drive	Bowman Drive	Brays Lane	Both
Saw Whet Boulevard Bristol Circle Chartwell Road Dundas Street East Chartwell Road South Service Road East Its Westerfy Limits Spruce Street Rochester Circle Hawrhorne Road Heritage Way Windgust Boulevard Windgust Boulevard Windgust Boulevard Windgust Boulevard	Huron Street	Its Westerly Limits	White Oaks Boulevard	Both
Bristol Circle Chartwell Road Chartwell Road Its Westerfy Limits Spruce Street Rochaster Circle Hawthorne Road Heritage Way Windgust Boulevard Windgust Boulevard Windgust Boulevard Windgust Boulevard	Hyacinth Crescent	Saw Whet Boulevard	Saw Whet Boulevard	Both
Chartwell Road South Service Road East Its Westerly Limits Gainsborough Drive (Northerly Intersection) Spruce Street Rochester Circle Rochester Circle Hawthorne Road Heritage Way Windgust Boulevard Windgust Boulevard Windgust Boulevard	Hyde Park Gate	Bristol Circle	Dundas Street East	Both
Its Westerly Limits Gainsborough Drive (Northerly Intersection) Spruce Street Cornwall Road Rochester Circle Rochester Circle Hawthorne Road Heritage Way Its Westerly Limits Windgust Boulevard Windgust Boulevard	Industry Street	Chartwell Road	South Service Road East	Both
Spruce Street Cornwall Road Rochester Circle Hawthorne Road Herttage Way Windgust Boulevard Windgust Boulevard	Ingledene Drive	Its Westerly Limits	Gainsborough Drive (Northerly Intersection)	Both
Rochester Circle Hawthorne Road Heritage Way Windgust Boulevard Windgust Boulevard	Inglehart Street	Spruce Street	Cornwall Road	Both
Havithorne Road Heritage Way Its Westerly Limits Windgust Boulevard	Ingleton Lane	Rochester Circle	Rochester Circle	Both
Heritage Way Its Westerly Limits Windgust Boulevard Windgust Boulevard	Inglewood Drive	Hawthorne Road	Hawthorne Road	Both
Windgust Boulevard Windgust Boulevard	Innkeeper Court	Heritage Way	Its Westerly Limits	Both
	Innville Crescent	Windgust Boulevard	Windgust Boulevard	Both

Amended by By-law: 1986-201; 1986-78; 1987-100; 1988-86; 1989-219; 1990-28; 1990-221; 1991-425; 1991-425; 1991-226; 1991-270; 1992-184; 1993-106; July 1995; Aug 1996; March 1987; Fab. 1986; May 1988; Fab. 1990, Sept.1990; Cot. 1990; Fab. 1991; Sept.1991; May 1992; Aug 1992; Aug 1992; Luc 1998; July 1993; Aug 1992-115; 1994-201; 1994-201; 1995-135; 1995-86; 1997-106; 1999-132; 1999-281; 2000-050; 2000-180; 2012-139; 2012-13

Page No.: 132C Schedule \*6\*





Column 1 Highway	Column 2 Location From	Column 3 Location To	Column 4 Side(s)
Inverburon Trail	River Glen Boulevard	Howell Road	Both
Invicta Drive	North Service Road East	Its North-Easterly Limits	Both
Irene Crescent	Queens Plate Road	Queens Plate Road	Both
Ironbridge Road	Charles Cornwall Avenue	Edward Leaver Trail	Both
Ironwood Crescent	Over Its Entire Length		Both
Iroquois Shore Road	Trafalgar Road	Its Easterly Limits	Both
Isaac Avenue	Kaitting Trail	Sixteen Mile Drive	Both
lvy Court	Its Southerly Limits	Linden Lane	Both

Amended by By-law: 1986-201; 1986-78; 1987-100; 1988-66; 1989-84; 1989-219; 1990-28; 1990-224; 1991-42; 1991-425; 1991-226; 1991-270; 1992-184; 1993-106; 1993-184; 1993-185; 1992-184; 1993-185; 1992-184; 1993-185; 1993-184; 1993-185; 1993-185; 1993-185; 1993-184; 1993-185; 1993-185; 1993-185; 1993-185; 1993-184; 1993-185; 19

Page No.: 132D Schedule "6"

> 2016-064; 2025-053; Sept. 2016; April 2025;





SCHEDULE "6" SECTION 5(9)(v) NO STOPPING AT ANYTIME – SIGNS ON DISPLAY

Lane 167	Over Its Entire Length		Both	
Lane 168	Over Its Entire Length		Both	
Lane 175	Over Its Entire Length		Both	
Langdale Crescent	Grange Road	Grange Road	Both	
Langtry Drive	Bowman Drive	Brays Lane	Both	
Lansdown Drive	Wynten Way	Gable Drive	Both	
Lapsley Crescent	Calloway Drive	Calloway Drive	Both	
Larry Crescent	Sixteen Mile Drive	Sixteen Mile Drive	Both	
Laurelcrest Place	Stillmeadow Road	Stillmeadow Road	Both	
Laurelwood Drive	Golden Briar Trail	Golden Briar Trail	Both	
Lavender Lane	Poplar Drive	Burgundy Drive	Both	

1983 -106 ; 1992-116 ; 1993-123 ; 1993-214 ; 1994-115 ; 1994-201 ; 1995-138 ; 1995-231 ; 1996-58 ; 1996-164 ; 1999-164 ; 1999-162 ; 2000-160; 2000 Amended by By-law: 1985-201; 1986-78; 1987-100; 1988-56; 1989-58; 1989-62; 1999-219; 1990-201; 1990-224; 1991-45; 1991-225; 1991-270; 1992-99; 1992-98; 1992-99; 1992

Page No.: 133E Schedule '6"





# NO STOPPING AT ANYTIME - SIGNS ON DISPLAY

Column 1 Highway	Column 2 Location From	Column 3 Location To	Column 4 Side(s)
Lionstone Drive	Ashmore Drive	Grand Oak Trail	Both
Lion's Valley Park Road	Over Its Entire Length	£	Both
Liptay Avenue	Over its Entire Length	-	
Lisonally Court	Westdale Road	Its Southerly Limits	Both
Litchfield Road	Over its Entire Length	_	Both
Littlefield Crescent	Merton Road	Lane 175	Both
Littlewood Drive	Central Park Drive	Taunton Road	Both
Littondale Lane	Wuthering Heights Way	Dewsbury Drive	Both
Liverpool Street	Weeping Willow Drive	Third Line	Both

Amended by By-law: 1985-201; 1986-78; 1987-100; 1988-56; 1989-54; 1989-28; 1980-201; 1990-201; 1991-45; 1991-425; 1991-225; 1991-220; 1991-220; 1992-99; 199

Page No.: 134B Schedule "6"

1983 -106 ; 1983-116 ; 1983-123 ; 1983-214 ; 1994-115 ; 1994-201 ; 1995-136 ; 1995-231 ; 1995-281 ; 1997-106 ; 1998-164 ; 1999-152 ; 1999-281 ; 2000-150; 2000-150; 2002-442 ; July 1993 ; July 1993 ; July 1993 ; Dec. 1999 ; Aug 1999 ; Dec. 1999 ; Aug 1994 ; Aug 1995 ; Dec. 1995 ; Dec. 1995 ; Aug 1997 ; July 1998 ; Aug 1999 ; Dec. 1999 ; May 2000 ; Sept. 2000 ; May 2002 ; 2013-059 ; 2013-078 ; 2013-078 ; 2013-078 ; 2013-078 ; 2013-078 ; April 2025 ;





Column 1 Highway	Column 2 Location From	Column 3 <u>Location To</u>	Column 4 Side(s)
McDowell Avenue	River Oaks Boulevard	Towne Boulevard	Both
McPherson Road	Its Southerly Limits	South Service Road West	Both
McWilliams Crescent	Sawmill Street	Sawmill Street	Both
Meadowglen Drive	Postmaster Drive	Foxfield Road	Both
Meadowland Drive	Wembley Road	River Oaks Boulevard East	Both
Meadowside Path	Saw Whet Boulevard	Hyacinth Crescent	Both
Meadow Marsh Crescent	Threshing Mill Boulevard	Threshing Mill Boulevard	Both
Meadowood Crescent	Cherryhill Road	Its North-Westerly Limits	Both
Melvin Avenue	Chartwell Road	Chamberlain Lane	Both
Mendel Court	Odessa Crescent	Its Northerly Limits	Both

Amended by By-law 1986-201; 1986-78; 1987-100; 1988-66; 1989-84; 1989-219; 1980-221; 1990-224; 1991-45; 1991-225; 1991-220; 1992-194; 1992-184; Schadule \*6\*
July 1985; April 1986; March 1987; Feb. 1989; Feb. 1989; Feb. 1990; Sept. 2013, Sept. 2016; Sept. 2015, Sept. 2016; Sept. 201

Page No.: 135D Schedule "6"



1983 -106 ; 1993-118 ; 1993-123 ; 1993-214 ; 1994-211 ; 1994-201 ; 1995-231 ; 1995-231 ; 1995-281 ; 1995-108 ; 1998-144 ; 1999-132 ; 1999-261 ; 2000-050, 2000-050, 2000-040 ; 2004-115, 2013-078, 2025-053; July 1993 ; July 2000 ; July



SCHEDULE "6" SECTION 5(9)(v) NO STOPPING AT ANYTIME – SIGNS ON DISPLAY

Metchants Gate         Third Line         Heritage Way         Both           Metron Road         Charles Cornwall Avenue         Saw Whet Boulevard         Both           Metron Road         Windrush Drive         Willow Terrace         Both           Middlegate Road         Maidstone Crescent         Northwood Drive         Both           Milbourne Crescent         Nipigon Drive         Mindgon Drive         Both           Millbrowned Way         Great Lakes Boulevard         Windgust Boulevard         Both           Millbrook Avenue         Great Lakes Boulevard         Glenashton Drive         Both           Millbrook Avenue         Parklane Road         Parklane Road         Both           Millbrook Avenue         Ovord Avenue         Both         Both	<b>T</b>		Both	
Charles Corrwall Avenue Saw Whet Boulevard Windrush Drive Willow Terrace Donessie Drive Chartwell Road Maidstone Crescent Northwood Drive Nipigon Drive Nipigon Drive Great Lakes Boulevard Great Lakes Boulevard Great Ravine Drive Great Ravine Drive Parklane Road Over Its Entire Length Oxford Avenue Sixth Line	#		Hod	
Windrush Drive Willow Terrace  Donessie Drive Chartwell Road  Maidstone Crescent Northwood Drive  Nipigon Drive Nipigon Drive  Great Lakes Boulevard Great Boulevard  Grand Ravine Drive Gienashton Drive  Parklane Road  Over Its Entire Length  Oxford Avenue Sixth Line	#	Willow Terrace		
Donessie Drive Chartwell Road  Maidstone Crescent Northwood Drive Nipigon Drive Nipigon Drive Great Lakes Boulevard Great Lakes Boulevard Grand Ravine Drive Great Ravine Drive Parklane Road  Over Its Entire Length Oxford Avenue Swith Line	ut		Both	
Maidstone Crescent Northwood Drive  Nipigon Drive  Great Lakes Boulevard Windgust Boulevard  Grand Ravine Drive  Parklane Road  Over Its Entire Length  Oxford Avenue  Suth Line	TE.	Chartwell Road	Both	
Nipigon Drive Nipigon Drive Scent Lakes Boulevard Great Lakes Boulevard Great Lakes Boulevard Great Ravine Drive Grand Ravine Drive Grand Ravine Drive Parklane Road Over Its Entire Length Oxford Avenue Soth Line		Northwood Drive	Both	
Great Lakes Boulevard Windgust Boulevard  Grand Ravine Drive Glenashton Drive  Parklane Road  Over Its Entire Length  Oxford Avenue South Line		Nipigon Drive	Both	
Glenashton Drive  Parklane Road  Over Its Entire Length  Oxford Avenue  South Line		Windgust Boulevard	Both	
nue Parklane Road Parklane Road Over Its Entire Length Oxford Avenue Sixth Line		Glenashton Drive	Both	
Oxford Avenue South Line		Parklane Road	Both	
Oxford Avenue South Line		Over Its Entire Length	Both	
		South Line	Both	





SCHEDULE "6" SECTION S(9)(v) NO STOPPING AT ANYTIME – SIGNS ON DISPLAY

Column 1 Highway	Column 2 Location From	Column 3 Location To	Column 4 Side(s)
Pineway Court	Its Southerly Limits	Pilgrims Way	Both
Pinewood Avenue	Chartwell Road	Poplar Drive	Both
Pipers Green	Pipers Green	Montrose Abbey Drive	Both
Playter Place	King's College Drive	Its Southerly Limits	Both
Plymouth Drive	Bristol Circle (Westerly Intersection)	Winston Churchill Boulevard	Both
Polly Drive	Carding Mill Trail	Preserve Drive	Both
Pond Road	Maitland Road	Stratford Road	Both
Pondside Trail	Charles Cornwall Avenue	Edward Leaver Trail	Both
Pondview Place	Ravineview Way	Woodridge Way	Both
Poole Drive	Munn's Avenue West	O'Donoghue Avenue	Both
Poplar Drive	Lavender Lane	Its Northerly Limits	Both
Portree Crescent	Valleyridge Drive	Valleyridge Drive	Both

1993 -106 ; 1993-116 ; 1993-123 ; 1994-214 ; 1994-201 ; 1995-138 ; 1995-215 ; 1996-58 ; 1997-106 ; 1998-184 ; 1999-132 ; 1999-261 ; 2000-050; 2000-160; 2002-042 ; June 1993 ; July 1995 ; Aug 1993 ; Dec. 1995 ; Aug 1996 ; Aug 1996 ; Aug 1996 ; Aug 1996 ; Aug 1997 ; Aug 1998 ;

Amended by By-law: 1985-201; 1986-78; 1987-100; 1988-56; 1989-58; 1989-62; 1999-219; 1990-201; 1990-224; 1991-45; 1991-225; 1991-270; 1992-99; 1992-99; 1992-194; July 1995; April 1995; March 1987; Feb. 1988; May 1989; Eep. 1989; Feb. 1999; Feb. 1989; Feb. 1989; Feb. 1989; May 1992-80; 1992-90; 1990; Feb. 1990; April 1995; May 1992-90; May 19

Page No.: 138E Schedule '6"

> 2010-138; 2013-097; 2020-021; 2025-053; Aug. 2010; Dec. 2013; Feb. 2020; April 2025;

> > Page 38





## SECTION 5(9)(v) NO STOPPING AT ANYTIME – SIGNS ON DISPLAY

Column 1 Highway	Column 2 Location From	Column 3 <u>Location To</u>	Column 4 Side(s)
sen Mary Drive	Bond Street	Speers Road	Both
Queens Plate Road	Yellow Rose Circle	Its Southerly Limits	Both
ens Avenue	Sewell Drive	Its Easterly Limits	Both
Origonal Proposition	Martindala Avenue	Martingale Avenue	450

Page No.: 139B Schedule 6

1983 -106 : 1983-116 : 1983-123 : 1983-214 : 1984-115 : 1984-201 : 1985-138 : 1985-231 : 1989-231 : 1989-164 : 1989-164 : 1989-164 : 1989-164 : 1985 : 1987 Amended by By-law: 1985-201; 1986-78; 1987-100; 1988-56; 1989-58; 1989-62; 1999-219; 1990-201; 1990-224; 1991-45; 1991-225; 1991-270; 1992-99; 1992-99; 1992-194; July 1995; April 1995; March 1987; Feb. 1988; May 1989; Eep. 1989; Feb. 1999; Feb. 1989; Feb. 1989; Feb. 1989; May 1992-80; 1992-90; 1990; Feb. 1990; April 1995; May 1992-90; May 19





SCHEDULE "6" SECTION 5(9)(v) NO STOPPING AT ANYTIME – SIGNS ON DISPLAY

Column 1 Highway	Column 2 Location From	Column 3 Location To	Column 4 Side(s)
Sandy Lane	Cudmore Road	Skipper Lane	Both
Sarah Lane	Marine Drive	Windsor Gate	Both
Sarah Cline	Ellen Davidson Drive	Lane 143/Lane 144	Both
Sarta Road	Willis Drive	Its Westerly Limits	Both
Saugeen Road	Towne Boulevard	River Glen Boulevard	Both
Savannah Gate	Willowdown Road	Rebecca Street	Both
Saville Crescent	Seaton Drive	Seaton Drive	Both
Savoy Crescent	Sedgewick Crescent	Sedgewick Crescent	Both
Saw Whet Boulevard	Bronte Road	Its Easterly Limits	Both
Sawgrass Drive	Glenashton Drive	Oak Park Boulevard	Both

Amended by By-law: 1986-201; 1986-78; 1987-100; 1988-56; 1989-84; 1989-219; 1980-221; 1980-224; 1991-455; 1991-225; 1991-226; 1991-270; 1992-99; 1992-184; Schalle \*6\* Schalle \*6\* July 1992; April 1980; March 1987; Feb. 1988; May 1989; Sept. 1980, Sept. 1980, Sept. 1980; Feb. 1990, Sept. 1980; Feb. 1990, Sept. 1980, S

Page No.: 141C Schedule "6"

Page 40





SCHEDULE "6" SECTION 5(9)(v) NO STOPPING AT ANYTIME – SIGNS ON DISPLAY

Column 1 Highway	Column 2 Location From	Column 3 Location To	Column 4 Side(s)
Squire Crescent	Ernest Appelbe Boulevard	Ernest Appelbe Boulevard	Both
St. Ann's Court	Its Easterly Limits	East Street	Both
St. Augustine Drive	Elmwood Drive	Speers Road	Both
St. Dominic Crescent	Sussex Street	Ventura Drive	Both
Stafford Drive	Sandbrook Road	Warwick Avenue	Both
Stag Hollow	Charles Cornwall Avenue	Its Easterly Limits	Both
Stalybridge Drive	Colonel William Parkway	Its Westerly Limits	Both
Stanfield Drive	Rebecca Street	Bridge Road	Both
Stanbury Road	Second Avenue	Its Westerly Limits	Both
Stationmaster Lane	Mayors Manor	Shipwright Road	Both
Stedford Road	Stevenson Road	Burloak Road	Both
Stefi Trail	Howell Road	New Wood Drive	Both
Stephans Crescent	Wildwood Drive	Fourth Line	Both

Amended by By-law: 1986-201; 1986-78; 1987-100; 1988-56; 1989-519; 1990-201; 1990-224; 1991-45; 1991-225; 1991-225; 1991-225; 1991-226; 1992-99; 1992-99; 1992-106; 1983-106; Schedule "6" Schedule "6" July 1985, April 1985, April 1987, Feb. 1989, Sept. 1990, Sept. 1990, Sept. 1990; Cbt. 1990; Feb. 1991; Sept. 1991; Nov. 1991; Nov. 1991, July 1992, Aug. 1993-106; 1993-106; 1995-106; 1998-106; 19 Page No.: 144 Schedule "6"

Page 41





SCHEDULE "6" SECTION 5(9)(v) NO STOPPING AT ANYTIME – SIGNS ON DISPLAY

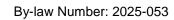
Column 1 Highway	Column 2 Location From	Column 3 Location To	Column 4 Side(s)
Yarmouth Crescent	Over its Entire Length	the difference of the differen	Both
Yellow Rose Circle	Over Its Entire Length	dth	Both
Yolanda Drive	Sunset Drive	Bridge Road	Both
York Street	Wallace Road	Speers Road	Both
Zamuner Place	Upper Valley Crescent	Its Westerly Limits	Both
Zachary Crescent	Post Road	Post Road	Both

Page No.: 150D Schedule '6"

Amended by By-law: 1886-701; 1886-78; 1987-100; 1988-56; 1989-84; 1889-219; 1990-201; 1990-224; 1991-225; 1991-225; 1991-225; 1991-220; 1992-99; 1992-99; 1992-194; Schiduli 1985; Feb. 1988; May 1989; Sept. 1980; Cet. 1990; Feb. 1991; Aug. 1991; Sept. 1991; Nov. 1991; May 1992; Aug. 1992; Aug. 1992; Aug. 1992; May 1992; Aug. 1993; Aug. 1993; Aug. 1993-123; 1993-123; 1993-123; 1993-201; 1993-123; 1993-123; 1993-123; 1993-123; 1993-123; 1993-123; Aug. 1995; Dec. 1995; April 1998; Aug. 1998; Aug. 1998; Aug. 1993; Aug. 1993; Aug. 1994; Nov. 1994; Aug. 1995; Dec. 1995; April 1998; Aug. 1998; Aug. 1998; Dec. 1995; Dec. 1995; April 1996; Aug. 1998; Aug. 1998; Aug. 1998; Aug. 1998; Aug. 1998; Aug. 1999; Dec. 1995; Aug. 1995;



			RATI	SECTIO SECTIO	SCHEDULE "23" SECTION 12(1) (Cont'd) RATES OF SPEED - SIGNS ON DISPLAY	Page No.: 348
Column 1 Highway		Column 2 Location From		र्वा व	Column 3 Location To	Column 4 Speed Limit
Kings College Drive		Third Line		Hen	Heritage Way	Km/H 40
Kingsridge Drive		Highmount Cn	Highmount Crescent/Sandstone Drive	Milk	Millrun Drive/Alderbrook Drive	40
Kingsway Drive		A point 50 me	A point 50 metres west of Chalfield Drive		A point 100 metres east of Prince John Circle	40
Lakeshore Road East		A point 40 me	A point 40 metres east of Devon Road	Win	A point 90 metres west of Winston Churchill Boulevard	40 between the hours of 8:00 a.m. to 8:35 a.m.; 3:25 p.m. to 4:30 p.m.; each weekday that Clanmore Montesson School is open to students
Lakeshore Road East		Morrison Road	P	Glou	Gloucester Avenue	40
Lakeshore Road West		Birch Hill Lane	-	Whi	Whittington Place	40
Lancaster Drive		Grosvenor Street	eet	Han	Harcroft Court	40
Langtry Drive		Bowman Drive		Bray	Brays Lane	40
Linbrook Road		Copeland Court	Ħ	S. S.	Chamberlain Lane	40
Livery Lane		Its Southerly Limits	imits	Lum	Lumberman Lane	40
Lower Base Line		Bronte Road		A P	A Point 1800 Metres East of Bronte Road	09
Lower Base Line		A Point 1800 Metres East of Bronte Road	Metres 9 Road	都	Its Easterly Limits	20
Lumberman Lane		Wheelwright Road	Road	Post	Postmaster Drive	40
Amended by By-law:	1990-201 ; Sept. 1990;	1991-226; 1999-132; Sept. 1991; Aug 1999;	1999-132; 2002-032; Aug 1999; Apr. 2002;	2009-113 July 2009	2009-113; 2010-101; 2020-021; 2021-150; 2025-053; July 2009; May 2010; Feb. 2020; Dec. 2021; April 2025;	Schedule "23" - 348 -





	SE RATES OF	SCHEDULE "23" SECTION 12(1) - (Conf'd) RATES OF SPEED - SIGNS ON DISPLAY	Pa	Page No.: 349
Column 1 Highway	Column 2 Location From	Column 3 Location To	Column 4 Speed Limit Km/H	
MacDonald Road	Balsam Drive	Chartwell Road	40	
Maple Grove Drive	Lakeshore Road East	Devon Road	40	
Maurice Drive	Elmwood Drive	A point 80 metres south of Slewart Street	40	
Mayfield Drive	Oxford Avenue	Pembroke Drive	40	
Mayors Manor	Heritage Way	Shipwright Road	40	
McCraney Street East	Sixth Line	Montclair Drive	40	
Merchants Gate	Third Line	Heritage Way	40	
Milkweed Way	Great Lakes Boulevard	Nautical Boulevard	40	
Millbank Drive	Grand Ravine Drive	Glenashton Drive	40	
Mistwell Crescent	Great Lakes Boulevard	Great Lakes Boulevard	40	
Montclair Drive	Sewell Drive	McCraney Street East	40	
Morden Road	Rebecca Street	Mary Street	40	
Morrison Road	Lakeshore Road East	Its Northerly Limits	40	
Munn's Avenue West	River Oaks Boulevard West	Rimmington Drive	40	
Nautical Boulevard	Great Lakes Boulevard	Great Lakes Boulevard	40	
Neyagawa Boulevard	Upper Middle Road West	(Dundas Street West)	09	
Amended by By-law; 1987-100; 1995-231; Mar. 1987; Dec. 1995;	1997-106; 2002-174; June 1997; Aug. 2002;	2009-113; 2017-083; 2019-088; 2020-021; 2020-068; 2021-150; 2022-101; 2025-053; July 2009; Sept 2017; Sept. 2019; Feb. 2020; June 2020; Dec. 2021; Sept. 2022; April 2025;		Schedule "23" -349-



Schedule "23" - 350 -

1987-100; 1990-201; 1992-99; 2007-172; 2008-131; 2009-016; 2017-042; 2017-062; 2020-021; 2021-150; 2023-002; 2024-124; 2025-053; Mar. 1987; Sept. 1990; May 1992; Oct. 2007; Sept. 2008; Feb 2009; May 2017; July 2017; Feb. 2020; Dec. 2021; Jan. 2023; Sept. 2024, April 2025;

Amended by By-law;



Page No.: 350

SCHEDULE 23"
CTION 12(1) - (Cont'd)
SPEED - SIGNS ON DISPLAY

Speed Limit	08	09	09	40	40	e 40	09	09	40	40 between the hours of 7:56 a.m. to 8:25 a.m.; 10:55 a.m. to 150 p.m.; 2:25 p.m. to 3:00 p.m.; on each weekday that St. Ignatius of Loyola Catholic Secondary School is open to students	40	trive 40	40	40
Column 3 Location To	Burnhamthorpe Road West	Dundas Street East	Oakville / Milton Boundary	Kerr Street	Forster Park Drive	A point 100m east of George Savage Avenue	Bronte Road	Ford Drive	A point 150 metres north of the northerly property line of St. Matthew Catholic Elementary School	A point 20 metres north of Pilgrims Way	S Forster Park Drive	A point 50 metres west of Montrose Abbey Drive	Its Easterly Limits	East Street
Column 2 Location From	Dundas Street West	Upper Middle Road East	Dundas Street East	Its Easterly Limits	Its Easterly Limits	Sunflower Drive	QEW off ramp at Kerr Street	Iroquois Shore Road	A point 150 metres south of the southerly property line of St. Matthew Catholic Elementary School	A point 25 metres south of Upper Middle Road	River Side Drive	Milton Road/Northwood Drive	Third Line	Marine Drive
Column 1 Highway	Neyagawa Boulevard	Ninth Line	Ninth Line	Normandy Place	N Forster Park Drive	North Park Boulevard	North Service Road West	North Service Road East	Nottinghill Gate	Nottinghill Gate	Oakwood Crescent	Old Abbey Lane	Old Lakeshore Road	Ontario Street



2004-159; 2019-088; 2021-150; 2022-101; 2023-002; 2024-124; 2025-053; Dec. 2004; Sept. 2019; Dec. 2021; Sept. 2022; Jan. 2023; Sept. 2024; April 2025;

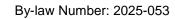
Amended by By-law; 187-100; 1990-201; 1992-99; 1993-123; Mar. 1987; Sept. 1990; May 1992; Aug. 1993;

Page No.: 38	80 A
Page No.:	3
Page	9
	Page !

	2	RATES OF SPEED - SIGNS ON DISPLAY	
Column 1 Highway	Column 2 Location From	Column 3 Location To	Column 4 Speed Limit
Oxford Avenue	Mayfield Drive/Oliver Place	McCraney Street West	40
Palmer Avenue	Reynolds Street	Watson Avenue	40
Parish Lane	Heritage Way	Reeves Gate	40
Pembroke Drive	Miller Road	Russell Drive	40
Petrie Way	Spring Azure Crescent	Great Lakes Boulevard	40
Playter Place	Kings College Drive	Its Southerly Limits	40
Pilgrims Way	Blackburn Drive	Pineway Court/ Mapleridge Crescent	40
Pine Glen Road	Whistling Springs Crescent	Postmaster Drive	40
Pine Glen Road	Proudfoot Trail	Newcastle Crescent (westerly intersection)	40
Pinery Crescent	Rockingham Drive	Arrowhead Road	40
Post Road	Dundas Street East	Carnegie Drive/Zachary Crescent	40
Postridge Drive	Wheat Boom Drive	Threshing Mill Boulevard	40
Postmaster Drive	Heritage Way	Upper Middle Road W	40
Prince Charles Drive	Bartos Drive	Its Westerly Limits	40
Queen Mary Drive	Rebecca Street	Speers Road	40
Raspberry Bush Trail	Nautical Boulevard	Great Lakes Boulevard	40
Ravine Gate	Stationmaster Lane	Ravine Gate	40
Rebecca Street	Mississaga Street	Burloak Road	90




	RATES	SCHEDULE "23" SECTION 12(1) - (Cont'd) RATES OF SPEED - SIGNS ON DISPLAY		rage No.: 550B
Column 1 Highway	Column 2 Location From	Column 3 Location To	Column 4 Speed Limit Km/H	
Rebecca Street	Garden Drive	Sybella Drive	40	
Rebecca Street	A point 120 metres east of Lees Lane	A point 45 metres west of Sandwell Drive	40 Between the hours of 7.40 a.m. to 520 a.m.; 10:50 a.m. to 1:35 p.m.; 235 p.m. to 3:20 p.m.; on each weekday that T. A. Blakelock Secondary School is open to students	
Rebecca Street	Brante Road	Sussex Street	40	
Reeves Gate	Heritage Way	Upper Middle Road W	40	
Reynolds Street	Sumner Avenue	Comwall Road	04	
Amended by By-law; 1987-100; Mar. 1987:	1987-100; 1990-201; 1992-99; 1993-123; 1997-106; 2021-150; 2024-124; 2025-053; Mar. 1987; Sept. 1990; May 1992; Aun. 1993; June 1997; Dec. 2021; Sept. 2024; April 2025;	-150; 2024-124; 2025-053; 2021; Sept. 2024; April 2025;		Schedule "23" - 350B -



Page No. 354

		RA	SCHEDULE "23" SECTION 12(1) (CONTD) RATES OF SPEEDS - SIGNS ON DISPLAY		
	Column 2 Location From		Column 3 Locaton To	Column 4 Speed umit Km/h	
Tansley Drive	Sherin Drive		A point 90m east of Third Line	40	
Tawmy Crescent	Creek Path Avenue	nue	Creek Path Avenue	40	
Threshing Mill Boulevard	River Rock Path	25	William Coltson Avenue	40	
	Speers Road		Liverpool Street	09	
	Salvator Boulevard	ard	Lakeshore Road West	40	
Timeless Drive	Turning Leaf Road	per	Great Lakes Boulevard	40	
Tinsmith Lane	Carpenters Circle	ele	Stonecutter Drive	40	
Thornlea Drive	A point 110 m s	A point 110 m south of Salmon Road	Salvator Boulevard	40	
Trafalgar Road	Lawson Street		MacDonald Road	40	
	Waterford Street	4	Bridge Road	40	
Turning Leaf Road	Nautical Boulevard	ard	Fritillary Street	40	
Amended by By-law: 1988-56; 19	1989-84; 1996-284; 20 May 1989; Dec. 1996; Sep	1996-284; 2000-180; 2001-209; Dec. 1996; Sept. 2000; Nov. 2001;	2002-032; 2020-021; 2021-150; 2022-101; 2024-124; 2025-053; Apr. 2002; Feb. 2020; Dec. 2021; Sept. 2022; Sept. 2024; April 2025;	4-124; 2025-053; rt. 2024; April 2025;	Schedule "23" - 354 -





Page No: 403C 24 Hours 24 Hours 24 Hours 24 Hours 24 Hours Page No: 403C Monday to Sunday inclusive SCHEDULE "31" SECTION 11A COMMUNITY SAFETY ZONES - SIGNS ON DISPLAY January to December inclusive Sumner Avenue Mowat Avenue **Bronte Road** Sybella Drive Sunset Drive LeesLane 2022-101; 2023-002; 2024-124; 2025-053; Sept. 2022; Jan. 2023; Sept. 2024; April 2025; Towne Boulevard Savannah Gale Corriwall Road Sussex Street Garden Drive Third Line Introduced by By-law: River Glen Boulevard Reynolds Street Rebecca Street Rebecca Street Rebecca Street Rebecca Street



		SCHE COMMUNITY SAFETY	SCHEDULE "31" SECTION 11A COMMUNITY SAFETY ZONES - SIGNS ON DISPLAY		Page No: 403D
Column 1 Location	Column 2 Location From	Column 3 Location To	Column 4 Months of Year	Column 5 Day(s)	Column 6 Time(s)
Sixteen Mile Drive	Trailside Drive	Larry Crescent Isaac Avenue	January to December inclusive	Monday to Sunday inclusive	24 Hours
Sixth Line	A point 75 metres south of Elm Road	Upper Middle Road East/ Upper Middle Road West	January to December inclusive	Monday to Sunday inclusive	24 Hours
Threshing Mill Boulevard	William Coltson Avenue	River Rock Path	January to December inclusive	Monday to Sunday inclusive	24 Hours
Trafalgar Road	Lawson Street	Macdonald Road	January to December inclusive	Monday to Sunday inclusive	24 Hours
Trevor Drive	Waterford Street	Bridge Road	January to December inclusive	Monday to Sunday inclusive	24 Hours
Valleyridge Drive	Scotscraig Crescent	Dundas Street West	January to December inclusive	Monday to Sunday inclusive	24 Hours
Wesbak Trails Boulevard	Brookhaven Crescent/ Arbourview Drive	Colbeck Street/ Amberglen Court	January to December inclusive	Monday to Sunday inclusive	24 Hours
White Oaks Boulevard (northerly intersection)	Marlborough Court	Trafalgar Road	January to December inclusive	Monday to Sunday inclusive	24 Hours
Wynten Way	Kingsway Drive	Kingsway Drive	January to December inclusive	Monday to Sunday inclusive	24 Hours
Introduced by By-law: 20	2022-101; 2023-002; 2025-053;				Page No: 403C