

THE CORPORATION OF THE TOWN OF OAKVILLE BY-LAW NUMBER 2024-124

A by-law to amend By-law 1984-001 (The Traffic By-law)

WHEREAS is it desirable to amend By-law 1984-001 by:

- a) Removing a "No Parking for Restricted Times Monday to Saturday 8:00 a.m. to 5:00 p.m. for 2 Hours" provisions along the north side of WILLIAM STREET from WATER STREET to NAVY STREET; and
- b) Introducing a "No Stopping for Restricted Times Monday to Friday 8:00 a.m. to 9:00 a.m. and 3:00 p.m. to 4:00 p.m. September 1 to June 30 on both sides of PINEVIEW COURT from PILGRIMS WAY to ITS EASTERLY LIMITS; and
- c) Introducing a "Commercial Vehicles Loading / Unloading Zone" restriction from Monday to Sunday Inclusive on the west side of BRONTE ROAD from A POINT 95 METRES SOUTH OF LAKESHORE ROAD WEST to A POINT 106 METRES SOUTH OF LAKESHORE ROAD WEST; and
- d) Introducing a "Through Highway Stop" provision on CENTRAL PARK DRIVE from the NORTHERLY SIDE of GLENASHTON DRIVE to the WESTERLY SIDE of GEORGIAN DRIVE; and
- e) Introducing a "Through Highway Stop" provision on CENTRAL PARK DRIVE from the EASTERLY SIDE of GEORGIAN DRIVE to the WESTERLY SIDE of OAK PARK BOULEVARD; and
- f) Introducing a "Through Highway Stop" provision on NORTH PARK BOULEVARD from the EASTERLY SIDE of NEYAGAWA BOULEVARD to the WESTERLY SIDE of SUNFLOWER DRIVE/ CHARLES BIGGAR DRIVE; and
- g) Introducing a "Through Highway Stop" provision on NORTH PARK BOULEVARD from the EASTERLY SIDE of SUNFLOWER DRIVE/CHARLES BIGGAR DRIVE to the WESTERLY SIDE of GEORGE SAVAGE AVENUE; and
- h) Introducing a "Through Highway Stop" provision on NORTH PARK BOULEVARD from the EASTERLY SIDE of GEORGE SAVAGE AVENUE to the WESTERLY SIDE of CARDING MILL TRAIL; and
- i) Introducing a "Through Highway Stop" provision on NORTH PARK BOULEVARD from the EASTERLY SIDE of CARDING MILL TRAIL to the WESTERLY SIDE of PRESERVE DRIVE; and



- j) Introducing a "Through Highway Stop" provision on NORTH PARK BOULEVARD from the EASTERLY SIDE of PRESERVE DRIVE to ITS EASTERLY LIMITS; and
- k) Introducing a "Through Highway Stop" provision on PRESERVE DRIVE from the NORTHERLY SIDE of DUNDAS STREET WEST to the SOUTHERLY SIDE of SIXTEEN MILE DRIVE; and
- I) Introducing a "Through Highway Stop" provision on PRESERVE DRIVE from the NORTHERLY SIDE of SIXTEEN MILE DRIVE to the SOUTHERLY SIDE of CHERRYHURST ROAD; and
- m) Introducing a "Through Highway Stop" provision on PRESERVE DRIVE from the NORTHERLY SIDE of CHERRYHURST ROAD to the SOUTHERLY SIDE of NORTH PARK BOULEVARD; and
- Introducing a "Through Highway Stop" provision on PRESERVE DRIVE from the NORTHERLY SIDE of NORTH PARK BOULEVARD to ITS NORTHERLY LIMITS; and
- o) Introducing a "Through Highway Stop" provision on YARMOUTH CRESCENT from the NORTHERLY SIDE of WYATT STREET (EASTERLY INTERSECTION) to the SOUTHERLY SIDE OF YARMOUTH CRESCENT; and
- p) Introducing a 40 km/h Rate of Speed on DEVON ROAD from MORRISON ROAD to FORD DRIVE; and
- q) Introducing a 40 km/h Rate of Speed on CENTRAL PARK DRIVE from GLENASHTON DRIVE to OAK PARK BOULEVARD; and
- r) Introducing a 40 km/h Rate of Speed on FELAN AVENUE from REBECCA STREET to STEWART STREET; and
- s) Introducing a 40 km/h Rate of Speed on GLENASHTON DRIVE from EIGHTH LINE to GRAND BOULEVARD; and
- t) Introducing a 40 km/h Rate of Speed on ONTARIO STREET from MARINE DRIVE to EAST STREET; and
- u) Introducing a 40 km/h Rate of Speed on POST ROAD from DUNDAS STREET EAST to CARNEGIE DRIVE/ZACHARY CRESCENT; and
- v) Introducing a 40 km/h Rate of Speed on REBECCA STREET from BRONTE ROAD to SUSSEX STREET; and
- w) Introducing a 40 km/h Rate of Speed on REYNOLDS STREET from SUMNER AVENUE to CORNWALL ROAD; and
- x) Introducing a 40 km/h Rate of Speed on TREVOR DRIVE from WATERFORD STREET to BRIDGE ROAD; and
- y) Introducing a Community Safety Zone on DEVON ROAD from MORRISON ROAD to FORD DRIVE from January to December inclusive and from Monday to Sunday inclusive for 24 hours per day; and
- z) Introducing a Community Safety Zone on GEORGE SAVAGE AVENUE from TIMBERLAND GATE/HIBISCUS GARDENS to NORTH PARK BOULEVARD from January to December inclusive and from Monday to Sunday inclusive for 24 hours per day; and



aa)Introducing a Community Safety Zone on REYNOLDS STREET from CORNWALL ROAD to SUMNER AVENUE from January to December inclusive and from Monday to Sunday inclusive for 24 hours per day

WHEREAS it is necessary to amend the Traffic By-law to enact these provisions with the appropriate schedules attached.

COUNCIL ENACTS AS FOLLOWS:

The Traffic By-law is amended by deleting the following pages:

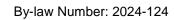
- a) Deleting page 111 and substituting page 111 as set out in Schedule "3" of this bylaw; and
- b) Deleting page 153 and substituting page 153 as set out in Schedule "7" of this bylaw; and
- c) Deleting page 155 and substituting page 155 as set out in Schedule "8" of this bylaw; and
- d) Deleting page 186 and substituting page 186 as set out in Schedule "12" of this bylaw; and
- e) Deleting page 243 and substituting page 243 as set out in Schedule "12" of this bylaw; and
- f) Deleting page 254A and substituting page 254A as set out in Schedule "12" of this bylaw; and
- g) Deleting page 305 and substituting page 305 as set out in Schedule "12" of this bylaw; and
- h) Deleting page 344 and substituting page 344 as set out in Schedule "23" of this bylaw; and
- Deleting page 345 and substituting page 345 as set out in Schedule "23" of this bylaw; and
- j) Deleting page 346 and substituting page 346 as set out in Schedule "23" of this bylaw; and
- k) Deleting page 350 and substituting page 350 as set out in Schedule "23" of this bylaw; and
- Deleting page 350A and substituting page 350A as set out in Schedule "23" of this bylaw; and
- m) Deleting page 350B and substituting page 350B as set out in Schedule "23" of this bylaw; and
- n) Deleting page 354 and substituting page 354 as set out in Schedule "23" of this bylaw; and





- o) Deleting page 403 and substituting page 403 as set out in Schedule "31" of this bylaw; and
- p) Deleting page 403C and substituting page 403C as set out in Schedule "31" of this bylaw; and

PASSED this 16th day of September, 2024	
MAYOR	CLERK



	Column 6 Period of Time	2 Hours	2 Hours	No Parking at Anytime during this period	No Parking at Anytime during this period	2 Hours	No Parking at Anytime during this period	Schedule "3" - 111 -
	Column 5 Time(s) or Day(s)	Monday to Saturday 8:00 a.m. to 5:00 p.m.	Monday to Saturday 8:00 a.m. to 5:00 p.m.	Monday to Friday 7:00 a.m. to 9:00 a.m. 4:00 p.m to 6:00 p.m	Monday to Friday 8:00 a.m. to 5:00 p.m.	Monday to Friday 8:00 a.m. to 5:00 p.m.	Monday to Saturday Inclusive Holidays Excepted	
SCHEDULE "3" SECTION 5(4) (b) (Cont'd) NO PARKING FOR RESTRICTED TIMES - SIGNS ON DISPLAY	Column 4 Side[s]	South	Both	Both	Both	Both	Both	
S SECTI NO PARKING FOR REST	Column 3 Location To	Navy Street	Allan Street	Its Northerly Limits	Its Westerly Limits	Bond Street	Bond Street	
	Column 2 Location From	Water Street	Navy Street	Threshing Mill Boulevard	Rebecca Straet	Walker Street	Walker Street	mended By By-law: 1999-077; 2023-123; 2024-124; April 1999; Oct.2023; Sept. 2024;
	Column 1 Highway	William Street	William Street	William Coltson Avenue	Willowbrook Drive	Wilson Street	Wilson Street	mended By By-law:






SCHEDULE "7" SECTION 5 (10) NO STOPPING FOR RESTRICTED TIMES - SIGNS ON DISPLAY

PageNo.:153

Column 6 Duration	No Stopping at Anytime During this period	No Stopping at Anytime During these periods	No Stopping at Anytime During this period	No Stopping at Anytime During these periods	No Stopping at Anytime during this period	No Stopping at Anytime during this period
Column 5 Time(s) or Day(s)	Monday to Friday 8:00 a.m. to 5:00 p.m.	Monday to Friday 7:30 a.m. – 9:30 a.m. 2:30 p.m. – 4:30 p.m. September 1 st to June 30 th	Monday to Friday 7:00 .am. to 7:00 p.m	Monday to Friday 7:30 a.m. – 9:30 a.m. 2:30 p.m. – 4:30 p.m. September 1 st to June 30 th	Monday to Saturday 7:00 a.m. to 7:00 p.m.	Monday to Friday 8:00 a.m. – 9:00 a.m. 3:00 p.m. – 4:00 p.m. Sept 1 st to June 30 th
Column 4 Side (s)	Both	South	Both	East	West	Both
Column 3 Location To	Richmond Road	2095 Munn's Avenue	Shipwright Road	Oakdale Drive	Robinson Street	Its Easterly Limits
Column 2 Location From	Oxford Avenue	2083 Munn's Avenue	Heritage Way	McCraney Street West	Lakeshore Road E	Pilgrims Way
Column 1 Highway	Mansfield Drive	Munn's Avenue	Mayors Manor	Oxford Avenue	Reynolds Street	Pineview Court

2000-050; 2019-038; 2021-087; May 2000; Apr. 2019; June 2021; 1996-58; 1996-138; April 1996; July 1996; Amended by By-Law: 1986-78; 1988-56; 1989-219; 1992-184; 1993-123; 1994-77; 1994-115; 1995-198; Apr. 1986; Feb. 1988; Sept. 1989; Aug. 1992; Aug. 1993; May 1994; Aug. 1994; Nov 1995; 2024-124: Sept. 2024;





			SCHEDULE "8" SECTION 5 (11) LOADING ZONES - SIGNS ON DISPLAY	ON DISPLAY		Page No.: 155
Column 1 Highway	Column 2 Location From	Column 3 Location To	Column 4 Side (s)	Column 5 Time(s)	Column 6 Duration	
Bronte Road	A point 95 metres South of Lakeshore Road	A point 106 metres South of Lakeshore Road	Westerly	Monday to Sunday inclusive 8:00 a.m. to 5:00 p.m.	15 Minutes Commercial Vehicles Only	
Church Street	A point 37 metres West of Trafalgar Road	Trafalgar Road	Southerly	Monday to Sunday inclusive 8:00 a.m. to 5:00 p.m.	15 Minutes Commercial Vehicles Only	
Church Street	A point 40 metres East of Reynolds Street	A point 47 metres East of Reynolds Street	Southerly	Monday to Sunday inclusive.	Sign stating "Truck Delivery Only".	
Florence Drive	A point 16 metres East of Kerr Street	A point 25 metres East of Kerr Street	Northerly	Monday to Sunday inclusive 8:00 a.m. to 5:00 p.m.	15 Minutes Commercial Vehicles Only	
John Street	Chisholm Street	Forsythe Street	Southerly	Monday to Sunday inclusive.	Commercial Vehicles Only Loading / Unloading Zone	
Robinson Street	A point 25 metres West of George Street	George Street	Northerty	Monday to Sunday inclusive 8:00 a.m. to 5:00 p.m.	15 Minutes Commercial Vehicles Only	
Amended by By-law:						
2002-032; 2014-121; 2024-124;	1; 2024-124;				S	Schedule "8"

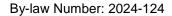




SCHEDULE "12"
NON-CONNECTING LINK (Cont'd)
SECTION 7(1)
THROUGH HIGHWAYS - STOP

Column 1 Highway	Column 2 Location From	Column 3 Location To
Caulder Drive	Easterly Side of Cavendish Road	Northerly Side of Lakeshore Road East
Cedarberry Court	Southerly Side of Constance Drive	Its Easterly Limits
Cedarbrae Drive	Easterly Side of Cairncroft Road	Westerly Side of Dalewood Drive
Cedarglen Court	Westerly Side of Bishops Gate	Its Westerly Limits
Cedar Grove Boulevard	Easterly Side of Chartwell Road	Its Easterly limits
Central Park Drive	Northerly Side of Glenashton Drive	Westerly Side of Georgian Drive
Central Park Drive	Easterly Side of Georgian Drive	Westerly Side of Oak Park Boulevard
Chalfield Drive	Westerly side of Prince John Circle	Northerly side of Kingsway Drive
Chalmers Street	Northerly side of Lakeshore Road West	Southerly side of Riverview Street
Chalmers Street	Northerly side of Riverview Street (northerly intersection)	(northerly intersection) Westerly side of Mississaga Street
Chamberlain Lane	Northerly side of Linbrook Road	Southerly side of Melvin Avenue/Cynthia Lane
Chamberlain Lane	Northerly side of Melvin Avenue/Cynthia Lane	Its Northerly Limits
Chancery Lane East	Southerly Side of Lakeshore Road East	Its Westerly Limits
Chapelton Place	Westerly Side of Nottinghill Gate	Its Westerly Limits

Schedule "12" - 186 -1987-100; 1988-056; 1989-84; 1990-28; 1993-123; 1994-201; 1997-106;; 1999-132; 2001-209; 2006-179; 2012-040; 2012-062; 2012-112; 2024-124; Mar. 1987; Feb. 1988; May 1989; Feb. 1990; Aug. 1993;Nov. 1994; June 1997; Aug. 1 Amended by By-law





SCHEDULE "12" SECTION 7(1) THROUGH HIGHWAYS - STOP

Column 2 Location From

Westerly Side of Wembley Road

Northerly Side of Forster Park Drive

North Forster Park Drive North Park Boulevard North Ridge Trail

Norfolk Drive Column 1 Highway

Easterly Side of Neyagawa Boulevard

Westerly Side of Sunflower Drive/Charles Biggar Drive

Northerly Side of Wembley Road

Column 3 Location To

Its Easterly Limits

Westerly Side of George Savage Avenue Westerly Side of Carding Mill Trail

Westerly Side of Preserve Drive

Easterly Side of Sunflower Drive/Charles Biggar Drive

Easterly Side of George Savage Avenue

Easterly Side of Carding Mill Trail

Easterly Side of Preserve Drive Easterly side of Postridge Drive

Easterly side of Coronation Drive/Felhaber Crescent Easterly side of Eighth Line

Westerly side of Coronation Drive/Felhaber Crescent Westerly side of Prince Michael Drive/Dunholm Gate

Westerly side of Eighth Line

Its Easterly Limits

Northerly side of Glenashton Drive/Bayshire Drive

Its Easterly Limits

Easterly side of Prince Michael Drive/Dunholm Gate Southerly Side of Iroquois Shore Road

Easterly Side of Joshuas Creek Drive/ N.S.R. East

North Service Road East North Service Road East North Service Road East North Service Road West North Service Road West

North Ridge Trail

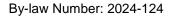
North Ridge Trail North Ridge Trail Westerly Side of Trafalgar Road Northerly Side of Wyecroft Road Westerly Side of Q.E.W. Ramp Schedule "12" - 243

Easterly Side of Easterly Driveway into Property Numbers 200, 208, 210, 220, 230 and 240 North Service Road West

Easterly Side of Q.E.W. Ramp

Easterly Side of Sixth Line Its Northerly Limits

Amended by By-law: 1985-201; 1986-78; 1993-123; 1995-136; 2000-050; 2001-209; 2004-115; 2004-159; 2007-038; 2007-088; 2024-124; July 1985; Apr. 1986; Aug. 1993; Aug 1995; May 2000; Nov. 2001; July 2004; Dec. 2004; Mar. 2007; July 2007; Sept. 2024;





Page No.: 254A

SCHEDULE "12" SECTION 7(1) THROUGH HIGHWAYS - STOP

Northerly Side of Dundas Street West

Preserve Drive Preserve Drive Preserve Drive Preserve Drive

Column 1 Highway

Northerly Side of Sixteen Mile Drive

Northerly Side of Cherryhurst Road

Southerly Side of North Park Boulevard

Southerly Side of Sixteen Mile Drive Southerly Side of Cherryhurst Road Southerly side of Dundas Street East

Easterly Side of St. Augustine Drive

Sotherly side Craigleith Road Its Northerly Limits

Northerly Side of Martindale Avenue

Northerly Side of Kingsway Drive

Its Northerly Limits

Its Westerly Limits

Northerly side of Martindale Avenue

Its Northerly Limits Its Southerly Limits

Northerly Side of North Park Boulevard

Northerly side of Arrowhead Road

Prince Charles Drive Prince Michael Drive

Presquile Drive

Northerly Side of Martindale Avenue Northerly side of North Ridge Trail Westerly Side of Kerr Street

Northerly Side of Kingsway Drive

Westerly side of McCraney Street W. Northerly side of Prince Charles Drive Northerly side of Martindale Avenue

Princess Royal Court

Princeton Crescent

Progress Court

Priory Court

Princes Anne Court

Princeton Crescent Prince John Circle Southerly side of South Service Road West

Westerly Side of Old Abbey Lane

Amended by By-law: 1985-201; 1986-78; 1989-84; 1990-28; 2000-050; 2000-180; 2001-209; 2013-097; 2024-124; July 1985; Apr. 1986; May 1989; Feb. 1990; May 2000; Sept. 2000; Nov. 2001; Dec. 2013; Sept. 2024;

Schedule "12" - 254 A-



Schedule "12" - 305 -

2024-124; Sept.2024;



Page No.: 305 Southerly Side of Yarmouth Crescent West side of Sunset Drive SCHEDULE "12" SECTION 7(1) THROUGH HIGHWAYS - STOP Column 3 Location To Northerly side of Wyatt Street (Easterly Intersection) Easterly side of Bridge Road Column 1 Highway Yarmouth Crescent Yolanda Drive

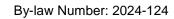




SCHEDULE "23" SECTION 12(1) RATES OF SPEED - SIGNS ON DISPLAY

Column 1 Column 2 Column 3 Column 4 Carincord Road Lakeshore Road East Durnmond Road 40 Carryent Critical River Side Drive S Forster Park Drive 40 Carryenters Cricle River Side Drive S Forster Park Drive 40 Carryenters Cricle An Saints Crescent Emitric Length 40 Charmwood Drive Raberca Street Bond Street 40 Chisholm Street All Saints Crescent Emitric Length 40 Chisholm Street Silversmith Drive Bond Street 40 Cobbier Lane Silversmith Drive Appril 150 meters south of the control o																		Sch.
Column 2 Lakeshore Road East Grand Ravine Drive River Side Drive River Side Drive River Side Drive All Saints Crescent Rebecca Street Silversmith Drive All Saints Crescent Rebecca Street Silversmith Drive A point 150 metres south o southerly property line of S catholic Elementary Schoo Cross Avenue Greek Path Avenue Lakeshore Road West Highland Road Kerr Street Morrison Road Lakeshore Road West 1990-201; 1991-270; 1994-115; 2000-180; Sept. 1990; Nov. 1991; Aug. 1994; Sept. 2000:	Column 4 Speed Limit Km/H	40	40	40	40	40	40	40	40	40	09	40	40	40	40	40	40	18-147; 2019-088; 2020-021; 2021-150; oc.2018; Sept. 2019; Feb. 2020; Dec. 2021;
Column 2 Lakeshore Road East Grand Ravine Drive River Side Drive River Side Drive River Side Drive All Saints Crescent Rebecca Street Silversmith Drive All Saints Crescent Rebecca Street Silversmith Drive A point 150 metres south o southerly property line of S catholic Elementary Schoo Cross Avenue Greek Path Avenue Lakeshore Road West Highland Road Kerr Street Morrison Road Lakeshore Road West 1990-201; 1991-270; 1994-115; 2000-180; Sept. 1990; Nov. 1991; Aug. 1994; Sept. 2000:	Column 3 Location To	Drummond Road	Glenashton Drive	S Forster Park Drive		Oak Park Boulevard	Elmhurst Avenue	Bond Street	Heritage Way	A point 150 metres north of the northerly property line of St. Mary Catholic Elementary School	Its Easterly Limits	Creek Path Avenue	Great Lakes Boulevard	Queen Mary Drive	Felan Avenue	Ford Drive	Deane Avenue (Extended)	3-179; 2012-082; 2017-042; 2018-030; 20: t. 2003; Sept. 2012; May 2017; March 2018; De
	Column 2 Location From	Lakeshore Road East	Grand Ravine Drive	River Side Drive	Entire Length	Glenashton Drive	All Saints Crescent	Rebecca Street	Silversmith Drive	A point 150 metres south of the southerly property line of St. Mary Catholic Elementary School	Cross Avenue	Creek Path Avenue	Great Lakes Boulevard	Highland Road	Kerr Street	Morrison Road	Lakeshore Road West	70; 1994-115; 2000-180; 2001-209; 200 991; Aug. 1994; Sept. 2000; Nov. 2001; Sept
	Column 1 Highway	Cairncroft Road	Caldwell Drive	Carolyn Drive	Carpenters Circle	Central Park Drive	Charriwood Drive	Chisholm Street	Cobbler Lane	Colonel William Parkway	Cornwall Road	Cottontail Court	Creek Path Avenue	Crescent Road	Deane Avenue	Devon Road	Dorval Drive	

2022-101; 2023-002; 2024-124; Sept. 2022; Jan. 2023; Sept. 2024;





345
8
Page

SCHEDULE "23" SECTION 12(1) (Cont'd) RATES OF SPEED - SIGNS ON DISPLAY

Column 3 Location To	Upper Middle Road West	Winston Churchill Boulevard	Creek Path Avenue	Its Northerly Limits	Stewart Street	Kerr Street	Sheridan Garden Drive	Upper Middle Road East	Queen Mary Drive	Stephens Crescent	Westview Terrace/Brillinger Street	North Service Road West	A point 430 metres Northerly	Lower Base Line	Great Lakes Boulevard	Nautical Boulevard	Dunn Street
Column 2 Location From	Deane Avenue (Extended)	Highway Number 403	Creek Path Avenue	Sovereign Street	Rebecca Street	Its Easterly Limits	Royal Windsor Drive	Sheridan Garden Drive	N Forster Park Drive/S Forster Park Drive	Bridge Road/Parkside Drive	Glen Valley Road	Speers Road	Burnhamthorpe Road West	A point 915 metres southerly of Lower Base Line	Great Lakes Boulevard	Timeless Drive	Navy Street
Column 1 Highway	Dorval Drive	Dundas Street East	Duskywing Way	East Street	Felan Avenue	Florence Drive	Ford Drive	Ford Drive	Forster Park Drive	Fourth Line	Fourth Line	Fourth Line	Fourth Line	Fourth Line	Fox Run Circle	Fritillary Street	Front Street

40 40 60 40 40 60 60


Amended by By-law: 1992-99: 1994-77; 1995-115; 2002-032; 2020-021; 2021-150; 2022-101; 2023-002; 2024-124; May 1992; May 1994; Aug. 1994; Apr. 2002; Feb. 2020; Dec. 2021; Sept. 2022; Jan. 2023; Sept.2024;





SCHEDULE "23"	SECTION 12(1) - (Cont'd)	TES OF SPEED - SIGNS ON DISPLAY	
		RATE	

ut				40 between the hours of 1.340 a.m. to 1.340 a.m.; 10.510 a.m. to 1.310 p.m.; 2.40 p.m. to 3.15 p.m.; on each weekday that Abbey Park High School is open to students												Schedule 346 -
Speed Limit Km/H	40	40	40	40 betw 7:40 a.n 1:30 p.n weekda open to	40	40	40	40	40	40	40	09	40	40	40	
Column 3 Location To	Falgarwood Drive	North Park Boulevard	Kings College Drive	A point 25 metres east of Third Line	Eighth Line	Queen Mary Drive	Saddler Circle	Its Northerly Limits	Forest Glade Road	Westoak Trails Boulevard	Duskywing Way	Burloak Drive	Rebecca Street	Upper Middle Road East	Creek Path Avenue	2019-088; 2020-021; 2021-150; 2022-101; 2024-124; Sept. 2019; Feb. 2020; Dec. 2021; Sept. 2022; Sept. 2024;
Column 2 Location From	Grosvenor Street	Hibiscus Gardens/Timberland Gate	Brays Lane	A point 14 metres west of Pligrims Way	Grand Boulevard	N Forster Park Drive	Heritage Way	Blacksmith Lane	Holton Heights Drive	Hemmford Drive/Lionstone Drive	Duskywing Way	Rebecca Street	Lakeshore Road West	A point 100 metres southerly from Grange Road	Creek Path Avenue	2007-105; June 2007;
Column 1 Highway	Gainsborough Drive	George Savage Avenue	Giles Gate	Glen Abbey Gate	Gienashton Drive	Glenmanor Drive	Goldsmith Gate	Grainer Court	Grand Boulevard	Grand Oak Trail	Grayling Drive	Great Lakes Boulevard	Great Lakes Boulevard	Grosvenor Street	Hayhurst Crescent	Amended by By-law; 1988-56; 1997-106; 2005-074; Feb. 1988; June 1997; June 2005;





SECTION 12(1) - (Cont'd) ES OF SPEED - SIGNS ON DISPLA

														Schedul - 350
Column 4 Speed Limit Km/H 80	09	09	40	40	40	09	09	40	40 between the hours of 7:50 a.m. to 8:25 a.m.; 10:56 a.m. to 12:0 p.m.; 2:25 p.m. to 3:30 p.m.; 2:25 p.m. to 3:00 p.m.; St. Ignatius of Loyola Catholic Secondary School is open to students	40	40	40	40	3-002; 2024-124; 2023; Sept. 2024;
Column 3 Location To Burnhamthorpe Road West	Dundas Street East	Oakville / Milton Boundary	Kerr Street	Forster Park Drive	A point 100m east of George Savage Avenue	Bronte Road	Ford Drive	A point 150 metres north of the northerly property line of St. Matthew Catholic Elementary School	A point 20 metres north of Pilgrims Way	S Forster Park Drive	A point 50 metres west of Montrose Abbey Lane	Its Easterly Limits	East Street	1887-100; 1980-201; 1992-99; 2007-172; 2008-131; 2008-016; 2017-042; 2017-062; 2020-021; 2021-150; 2023-002; 2024-124; Mar. 1987; Sept. 1990; May 1992; Oct. 2007; Sep. 2009; May 2017; July 2017; Feb. 2020; Dec. 2021; Jan. 2023; Sept. 2024;
Column 2 Location From Dundas Street West	Upper Middle Road East	Dundas Street East	Its Easterly Limits	Its Easterly Limits	Sunflower Drive	QEW off ramp at Kerr Street	Iroquois Shore Road	A point 150 metres south of the southerfy property line of St. Matthew Catholic Elementary School	A point 25 metres south of Upper Middle Road	River Side Drive	Milton Road/Northwood Drive	Third Line	Marine Drive	90-201; 1992-99; 2007-172; 2008-131; 2009-0 pt. 1990; May 1992; Oct. 2007; Sep. 2008; Feb 20
Column 1 Highway Neyagawa Boulevard	Ninth Line	Ninth Line	Normandy Place	N Forster Park Drive	North Park Boulevard	North Service Road West	North Service Road East	Nottinghill Gate	Nottinghill Gate	Oakwood Crescent	Old Abbey Lane	Old Lakeshore Road	Ontario Street	Amended by By-law; 1987-100; 196 Mar. 1987; Sep





Page No.: 350A																			Schedule "23" - 350A -	
	Column 4 Speed Limit	40	40	40	40	40	40	40	40	40	40	40	40	40	40	40	40	09	24.	
"NON-CONNECTING LINK (Cont'd SECTION 12(1) RATES OF SPEED - SIGNS ON DISPLAY	Column 3 Location To	McCraney Street West	Watson Avenue	Reeves Gate	Russell Drive	Great Lakes Boulevard	Its Southerly Limits	Pineway Court/ Mapleridge Crescent	Postmaster Drive	Newcastle Crescent (westerly intersection)	Arrowhead Road	Carnegie Drive/Zachary Crescent	Upper Middle Road W	Its Westerly Limits	Speers Road	Great Lakes Boulevard	Ravine Gate	Burloak Road	2004-159: 2019-088: 2021-150; 2022-101; 2033-002; 2024-124; Dec. 2004; Sept. 2019; Dec. 2021; Sept. 2022; Jan. 2023; Sept. 2024;	
	Column 2 Location From	Mayfield Drive/Oliver Place	Reynolds Street	Heritage Way	Miller Road	Spring Azure Crescent	Kings College Drive	Blackburn Drive	Whistling Springs Crescent	Proudfoot Trail	Rockingham Drive	Dundas Street East	Heritage Way	Bartos Drive	Rebecca Street	Nautical Boulevard	Stationmaster Lane	Mississaga Street	1990-201; 1992-99; 1993-123; Sept. 1990; May 1992; Aug. 1993;	
	Column 1 Highway	Oxford Avenue	Palmer Avenue	Parish Lane	Pembroke Drive	Petrie Way	Playter Place	Pilgrims Way	Pine Glen Road	Pine Glen Road	Pinery Crescent	Post Road	Postmaster Drive	Prince Charles Drive	Queen Mary Drive	Raspberry Bush Trail	Ravine Gate	Rebecca Street	Amended by By-law; 187-100: Mar. 1987;	



		SCHEDIII E "23"	Page No.: 350B
	RATES	SECTION 12(1) - (Contrd) RATES OF SPEED - SIGNS ON DISPLAY	
Column 1 Highway	Column 2 Location From	Column 3 Location To	Column 4
Rebecca Street	A point 60 metres east of Dorval Drive	A point 85 metres west of Southview Road	And Between the hours of 7:45 a.m. to 8:55 a.m.: 11:00 a.m. to 8:55 a.m.: 11:00 a.m. to 1:10 p.m.; 2:25 p.m. to 3:50 p.m.; on each weskdey that W. H. Morden Public School. St. James Catholic Elementary School and St. Thomas Aquinas Catholic Secondary School are open to students
Rebecca Street	A point 120 metres east of Lees Lane	A point 45 metres west of Sandwell Drive	40 Between the hours of 7:40 a.m. to 8:20 a.m.; 10:50 a.m.; 10:36 p.m.; 2:36 p.m. to 3:20 p.m.; on each weekday that T. A. Blakelock Secondary School is open to students
Rebecca Street	Bronte Road	Sussex Street	40
Reeves Gate	Heritage Way	Upper Middle Road W	40
Reynolds Street	Sumner Avenue	Cornwall Road	40
Amended by By-law;	Amended by By-law; 1987-100; 1990-201; 1992-99; 1993-123; 1997-106; 2021-150; 2024-124; Mar. 1987; Sept. 2020; May 1992; Aug. 1993; June 1997; Dec. 2021; Sept. 2024;	150; 2024-124; 2021; Sept.2024;	Schedule "23" - 350B -



354	
Š	
Page	

SCHEDULE "23" SECTION 12(1) (CONTD) RATES OF SPEEDS - SIGNS ON DISPLAY

	Line									
Column 3 Location To	A point 90m east of Third Line	Creek Path Avenue	Liverpool Street	Lakeshore Road West	Great Lakes Boulevard	Stonecutter Drive	Salvator Boulevard	MacDonald Road	Bridge Road	Fritillary Street
Column 2 Location From	Sherin Drive	Creek Path Avenue	Speers Road	Salvator Boulevard	Turning Leaf Road	Carpenters Circle	A point 110 m south of Salmon Road	Lawson Street	Waterford Street	Nautical Boulevard
Column 1 Highway	Tansley Drive	Tawny Crescent	Third Line	Third Line	Timeless Drive	Tinsmith Lane	Thornlea Drive	Trafalgar Road	Trevor Drive	Turning Leaf Road

6 6 6

6 6

Amended by By-law: 1988-56: 1989-84: 1996-284; 2000-180; 2001-209; 2002-032; 2020-021; 2021-150; 2022-101; 2024-124; Feb. 1988; May 1989; Dec. 1996; Sept. 2000; Nov. 2001; Apr. 2002; Feb. 2020; Dec. 2021; Sept. 2022; Sept. 2024; 2024; Apr. 2007; Apr. 20



		SCHEDULE "31" SECTION 11A COMMUNITY SAFETY ZONES - SIGNS ON DISPLAY	LE "31" N 11A ES - SIGNS ON DISPLAY		Page No.: 403
Column 1 Location	Column 2 Location From	Column 3 Location To	Column 4 Months of Year	Column 5 Day(s)	Column 6 Time(s)
Colonel William Parkway	y A point 340 metres south of Stocksbridge Avenue/ Richview Boulevard	Watercliffe Court	January to December inclusive	Monday to Sunday inclusive	24 Hours
Central Park Drive	Glenshton Drive	Oak Park Boulevard	January to December inclusive	Monday to Sunday inclusive	24 Hours
Devon Road	Morrison Road	Ford Drive	January to December inclusive	Monday to Sunday inclusive	24 Hours
Felan Avenue	Rebecca Street	Slewart Street	January to December inclusive	Monday to Sunday inclusive	24 Hours
Fourth Line	Bridge Road/Parkside Drive	Stephens Crescent	January to December inclusive	Monday to Sunday inclusive	24 Hours
Fourth Line	Upper Middle Road West	Westview Terrace/ Brillinger Street	January to December inclusive	Monday to Sunday inclusive	24 Hours
George Savage Avenue	Timberland Gate/ Hibiscus Gardens	North Park Boulevard	January to December inclusive	Monday to Sunday inclusive	24 Hours
Glenashton Drive	Eighth Line	Grand Boulevard	January to December inclusive	Monday to Sunday inclusive	24 Hours
Grand Boulevard	Eighth Line	Glenashton Drive	January to December Inclusive	Monday to Sunday inclusive	24 Hours
Amended by By-law:	1999-077; 2000-050; 2020-068; 2022-101; 2023-002; 2024-124; April 1999; May 2000; June 2020; Sept. 2022; Jan. 2023; Sept. 2024;)22-101; 2023-002; 2024-124; pt. 2022; Jan. 2023; Sept. 2024;			Schedule "31" - 403





		SCHEDI SECT COMMUNITY SAFETY ZO	SCHEDULE "31" SECTION 11A COMMUNITY SAFETY ZONES - SIGNS ON DISPLAY		Page No: 403C
River Glen Boulevard	Towne Boulevard	Mowat Avenue	January to December inclusive	Monday to Sunday inclusive	24 Hours
Rebecca Street	Sussex Street	Bronte Road	January to December inclusive	Monday to Sunday inclusive	24 Hours
Rebecca Street	Garden Drive	Sybella Drive	January to December inclusive	Monday to Sunday inclusiv	24 Hours
Reynolds Street	Cornwall Road	Sumner Avenue	January to December inclusive	Monday to Sunday inclusive	24 Hours
Introduced by By-law:	Introduced by By-law: 2022-101; 2023-002; 2024-124; Sept. 2022; Jan. 2023; Sept. 2024;				Page No: 403C